

DGIWG - 114

DGIWG Metadata Foundation

Document Type:	Standard
Document Date:	21 November 2014
Edition:	1.0.1
Responsible Party:	DGIWG
Audience:	This document is approved for public release and is available
	on the DGIWG website, http://www.dgiwg.org/dgiwg/
Abstract:	Geospatial metadata profile for the military community, based on ISO 19115.
Copyright:	(C) Copyright DGIWG, some rights reserved - (CC) (By:) Attribution You are free:
	- to copy, distribute, display, and perform/execute the work
	- to make derivative works
	- to make commercial use of the work
	Under the following conditions: - (By:) Attribution. You must give the original author (DGIWG) credit.
	- For any reuse or distribution, you must make clear to others the license terms of this work.
	Any of these conditions can be waived if you get permission from the copyright holder DGIWG.
	Your fair use and other rights are in no way affected by the above.
	This is a human-readable summary of the Legal Code (the full license is available from Creative Commons
	<http: 2.0="" by="" creativecommons.org="" licenses="">).</http:>

Contents

IN	TRODUC	TION	1
1	SCOP	Ε	2
2	CONF	ORMANCE	2
3	NORI	MATIVE REFERENCES	3
4	TERM	IS, DEFINITIONS AND ABBREVIATIONS	4
	4.1	DEFINITIONS	4
	4.1.1	Catalogue	
	4.1.2	Dataset	
	4.1.3	Dataset series	
	4.1.4	Metadata	
	4.1.5	Metadata Set	
	4.1.6	Service	
	4.1.7	Tile	4
	4.2	ABBREVIATED TERMS	4
5	DME	METADATA ELEMENTS	6
5			
		GENERAL	
	5.1.1	Viewpoints	
	5.1.2		
	5.1.3	METADATA CLASSES	
	5.1.4	METADATA ELEMENT REQUIREMENTS	
		METADATA ELEMENT OVERVIEW	
		METADATA CLASSES	
	5.3.1	DMF/Core	
	5.3.2	DMF/Common	
	5.3.3	DMF/Services	
	5.3.4	DMF/Data	
	5.3.5	DMF/Data+	
	5.3.6	DMF/Sensor DMF/NATO	
	5.3.7	DMF/NATO DMF/Specific	
	<i>5.3.8</i> 5.4	DIVIF/Specific DETAILED REQUIREMENTS	
	5.4 5.4.1	Metadata	
	5.4.1	Identification	
	5.4.2	Data Identification	
	5.4.3	Service Identification	
	5.4.5	Coverage Description	
	5.4.6	Vector Representation	
	5.4.7	Feature Catalogue	
	5.4.8	Spatiotemporal	
	5.4.9	Management	
	5.4.1		
	5.4.1		
	5.4.1		
	-	DATA TYPES	
	5.5.1	Basic Types	
	5.5.2	Complex Types	
	5.6	VOCABULARIES	
6	STAN	DARD INTERCHANGE OF THE DMF METADATA ELEMENTS	77
	6.1	Requirements	77
		REQUIREMENTS	
			-

6.2.1	DMF CLASS 2 PROFILE OF THE FIRST GENERATION OF ISO STANDARDS	78
6.2.2	GENERAL MAPPING	
6.2.3	DETAILED MAPPING	
6.2.4	Additional instructions	
6.2.5	DMF Specific Constraints	
6.2.6	Implementation	
6.3	MAPPING BETWEEN DMF METADATA ELEMENTS AND THE NEW GENERATION OF ISO STANDARDS	
6.3.1	DMF CLASS 2 PROFILE OF THE NEW GENERATION OF ISO STANDARDS	
6.3.2	GENERAL MAPPING	
6.3.3	DETAILED MAPPING	
6.3.4	DMF Specific Constraints	
6.3.5	IMPLEMENTATION	
ANNEX A	ABSTRACT TEST SUITE (NORMATIVE)	123
ANNEX B	RULES FOR PROFILING DMF (NORMATIVE)	128
ANNEX C	DMF EXTENSIONS OF ISO 19115 (NORMATIVE)	130
ANNEX D	NGMP EXTENSIONS OF ISO 19115 (NORMATIVE)	133
ANNEX E	USE OF REGISTERED ITEMS FOR DMF (INFORMATIVE)	139
ANNEX F	PREDEFINED DMF PROFILES (INFORMATIVE)	142
ANNEX G	RETURNABLE AND QUERYABLE ELEMENTS (INFORMATIVE)	148

Figures

Figure 1 – Overview of DMF Extensions of ISO 19115	. 130
Figure 2 – Overview of DMF Record Extension of ISO 19103	
Figure 3 – Overview of NGMP Extensions of ISO 19115	
Figure 4 – Conceptual Schema of the Military Security Extension	
Figure 5 – NGMP Vocabularies	. 135

List of Tables

Table 1 – Record extension Data Dictionnary	131
Table 2 – Security extension Data Dictionnary	135
Table 3 – Vector coverage result example	
Table 4 – Data gaps example	
Table 5 – Raster coverage result example	



i. Submitting organizations

This document is submitted by the DGIWG D31.

ii. Document contributor contact points

All questions regarding this document shall be directed to secretary DGIWG secretariat@dgiwg.org

iii. Revision history

Date	Release	Primary clauses modified	Description
01 March 12	0.1.0	all	Creation of the document, based on STANAG 2586
May 12	0.2.0	Part 5.3 and 5.4	Update following DGIWG technical panels
October 12	0.3.0	Part 2, 5 and 6.4	National requirements, MGCP
November 12	0.4	Future work, scope, addition of Annex A and B	Application of decisions from Antalya's meeting.
April 13	0.5	Resolutions of D31 comments	Addition of service metadata elements. Technical adjustments of the requirements. Editorial corrections
May 13	0.6	Resolutions of D31 comments	Application of decisions discussed at Copenhagen meeting
June 13	0.7	Annex A, B, C and G	Addition of new annexes
July 13	0.9		Integration of T01 comments. Submission to ballot
October 13	1.0		Resolution of nation comments on version 0.9, decided in Technical Panel
November 13		P	Last review by D31 members before publication
November 14	1.0.1		Addition of clarifications Improvement of conformance clauses. Default values for mandatory elements, Improvement of quality part, addition of explanations regarding roles codes, clarifications in the implementation part

iv. Future work

The DGIWG Metadata foundation defines several metadata classes. Other metadata classes may be added in future versions of DMF. A Sensor metadata class is already foreseen and others could follow.

A Version 2.0 of DMF will integrate the following aspects:

- Results from the DGIWG Namespace Identifier (NID) document
- Further improvements of quality and services aspects
- Sensor/Georeferenceable aspects
- Mapping to the new generation of ISO metadata standards (ISO 19115-1/ISO 19157 and their implementation schema implementations). Possible additions of ISO 19115-1 metadata elements.
- Update of the relaeasability part according to the future NATO Confidentiality Labelling policy

Feature level metadata will be addressed in a future version of the DMF.

Introduction

Metadata is essential for dealing with geospatial data. On printed maps the user can find information about the content, its product specification, the currency of the data sources, the producer, the distributor, scale and other relevant data important for the usage of the map. For digital geospatial data this metadata has to be provided additionally to the actual data. Digital metadata needs to be structured, i.e. metadata elements, their value types, obligations and multiplicities of occurrences have to be defined.

While metadata has been used in the past to facilitate the interchange of geospatial data, it becomes a core component of the emerging civilian and military spatial data infrastructures. Interoperability of the different components of a spatial data infrastructure implies:

- A standard metadata structure;
- Standard interchange mechanisms;
- Well defined vocabularies.

Each spatial data infrastructure remains specific in terms of users, requirements, practices, cultures, and policies. If the adoption of standards is a challenge from this perspective, it becomes a necessity when there are requirements to interface different spatial data infrastructures.

The military community is widely adopting the civilian metadata standards (ISO 19115, ISO/TS 19139, etc.) and there is a growing requirement to develop a general metadata profile for the military community harmonising the existing practices and addressing emerging requirements. The development of this general metadata profile is conducted by the Defence Geospatial Information Working Group (DGIWG).

This document proposes a set of metadata elements to define the DGIWG Metadata Foundation (DMF). It is based on NATO STANAG 2586 (NATO Geospatial Metadata Profile). Some metadata elements defined to fulfil the specific requirement of NATO Command Structure have been generalized to support more general military requirements. Some metadata elements have been added to support:

- Requirements expressed in a DGIWG metadata survey. This includes metadata for services.
- Imagery metadata requirements expressed in ESM and DGIWG GeoTiFF profile
- Review of existing profiles of the ISO Geographic Information Metadata profiles, including the MGCP Metadata Specification.

STANAG 2586, Edition 1 is a profile of the DMF, even if the development of the STANAG addressed an urgent need to address metadata requirements for the NATO Command Structure. DMF provides improvement which could be integrated in an edition 2 of STANAG 2586, but this should be based on user requirements.

1 Scope

This document defines the DGIWG Metadata Foundation, a general Defence metadata profile for datasets, series, services, tiles and non-geographic datasets, based on the ISO metadata standards of the ISO 19100 series of standards.

2 Conformance

The framework, concepts, and methodology for testing, and the criteria to be achieved to claim conformance to DMF, are specified in ISO 19105.

Conformance to DMF may apply to:

- A candidate Metadata Set, i.e. a set of metadata elements describing a dataset, series, tile or service.
- A candidate Metadata Catalogue, i.e. software able to produce, ingest, use and manage conformant DMF Medatata Set.
- A candidate Profile of the DMF, i.e. a Metadata Specification using a subset of the DMF metadata elements and possibly extending the DMF.

For each type of candidate, requirements are established throughout the DMF. Those requirements are defined throughout the clauses and summarized below.

For a candidate Metadata Catalogue:

Req 1. A candidate Metadata Catalogue shall take into account the DMF metadata element viewpoints in the interactions with the users (user interface, sets of metadata elements provided to the users in a given context).

Req 2. A candidate Metadata Catalogue shall take into account the DMF metadata element sets in the interactions with the users.

Req 3. The documentation of a candidate Metadata Catalogue shall lists the supported DMF metadata classes as defined in clause 2.2 of this document.

Req 4. A candidate Metadata Catalogue shall support at least the DMF/Core.

Req 5. A candidate metadata Catalogue having an output facility shall propose a mechanism to output a DMF Metadata Set conforming to one of the supported DMF metadata classes.

Req 11. A candidate Metadata Catalogue shall be able to manage each of the metadata elements, data types and complex data type properties pertaining to the supported metadata classes, whether it is or not optional.

Req 12. A candidate Metadata Catalogue shall at least be able to ingest and/or output DMF Conformant Metadata Sets, depending on the user requirements.

Req 14. A candidate metadata catalogue shall be able to input and/or output compliant DMF metadata sets.

Req 16. A DMF/Specific candidate Metadata catalogue shall be able to implement the DMF extension of the ISO metadata standards, i.e. to use the DMF XML Schema implementation of the DMF Codelists defined in Annex C instead of the default character string implementation. The DMF catalogue should then show the human readable values provided in DMF vocabulary.

Req 18. Any Candidate Metadata Catalogue shall be able to implement the DMF Codelist URI Scheme for a DMF Metadata Element or Property Codelist mapped to an ISO 19115/ISO 19139 character string metadata element. The DMF catalogue shall show the values as they are defined in DMF vocabulary.

For a candidate Metadata Set

Req 8. Within a DMF Metadata Set describing a dataset, dataset series, service, tile, or nonGeographicDataset, each metadata element **of the supported metadata classes** shall occur as many times as specified by the cardinality and constraint statements.

Req 9. Within a DMF Metadata Set describing a dataset, dataset series, service, tile, or nonGeographicDataset, each instance of a property or metadata element having a complex

data type shall comprise the property instances applicable to the supported metadata classes according to the data type definition.

Req 10. The content of each occurrence of a DMF Metadata Set shall conform to the value domain (including the data type definition) and description (including the identified constraints) of the metadata element.

Req 13. A candidate DMF Metadata Set shall be composed of a set of well-formed XML Documents valid with respect to XML Schemas conformant to the standard encoding of the geographic information concepts defined by ISO (ISO/TS 19139 for the first generation of standards). These XML Documents shall also conform to one of the mappings between the DMF Metadata elements and the geographic information standards defined in clauses 6.2 and 6.3.

Req 15. In order to meet the requirements expressed by a DMF Metadata Set, the XML Documents implementing a DMF metadata set shall meet the applicable DMF Specific Constraints.

Req 17. A DMF/Specific candidate Metadata set shall implement the DMF extension of the ISO metadata standards each time it is applicable.

Req 19. In a candidate DMF Metadata Set, any value of ISO 19115/ISO 19139 CharacterString metadata element mapped to a DMF Codelist shall conform to the DMF Codelist URI Scheme.

For a candidate Profile of the DMF:

Req 6. A candidate profile of the DMF shall define the profiled DMF metadata classes. It shall respect the rules for profiling a DMF metadata class defined in Annex A.

Req 7. A candidate profile of the DMF can define one or more metadata classes extending the DMF. It shall respect the rules for extending DMF defined in Annex A.

3 Normative references

The following documents contain provisions that, through reference in this text, constitute provisions of this document.

ISO 639-2:1998, Codes for the representation of names of languages - Part 2: Alpha-3 code

ISO 8601:2000, Data elements and interchange formats -- Information interchange -- Representation of dates and times

ISO 19103:2005, Geographic information -- Conceptual schema language

ISO 19105:2000, Geographic information -- Conformance and testing

ISO 19106:2004, Geographic information - Profiles

ISO 19107:2003, Geographic information - Spatial schema

ISO 19108:2002, Geographic information – Temporal Schema

ISO 19111:2007, Geographic information - Spatial referencing by coordinates

ISO 19115:2003, Geographic information - Metadata

ISO 19115/Cor.1:2006, Geographic information – Metadata, Technical Corrigendum 1

ISO 19115-1:2014, Geographic information – Metadata – Part 1:Fundamentals¹

ISO 19115-2:2009, Geographic information — Metadata – Part2: Extensions for imagery and gridded data

ISO 19119:2005, Geographic information - Services

ISO 19119:2005 **DAM 1:2008**, Geographic information – Services

ISO/TS 19139:2007, Geographic information - Metadata - XML schema implementation

¹ Revision of ISO 19115:2003

ISO/TS 19139-2:2012, Geographic information - Metadata - Part2: Extensions for imagery and gridded data XML schema implementation

ISO 19157:2013, Geographic information - Data Quality

DGIWG Metadata Vision: DN:10-022, Edition 1.2.3 dated 30 September 2013, http://www.dgiwg.org/dgiwg/htm/documents/committee_enterprise_documents.htm

IETF RFC 3629 UTF-8, a transformation format of ISO 10646

IETF RFC 3986, Uniform Resource Identifier (URI): Generic Syntax

IETF RFC 4122, A Universally Unique IDentifier (UUID) URN Namespace

MC 0296/2, NATO Geospatial Policy, IMSTAM(GE0)-0001-2010 (SD3) dated 27 September 2010

STANAG 2586, NATO Geospatial Metadata Profile, Edition 1, Ratification draft 1

AGeoP8, NATO Geospatial Metadata Profile (NGMP), Editon A, version 1, Ratification draft 1

4 Terms, definitions and abbreviations

4.1 Definitions

4.1.1 Catalogue

collection of items or an electronic or paper document that contains information about the collection of items (ISO 10303-227:2005, definition 3.3.10)

4.1.2 Dataset

identifiable collection of data [ISO 19115:2003]

4.1.3 Dataset series

collection of datasets sharing the same product specification [ISO 19115:2003]

4.1.4 Metadata

data about data [ISO 19115:2003]

4.1.5 Metadata Set

set of metadata elements grouping elements covering the different aspects of the resources

4.1.6 Service

distinct part of the functionality that is provided by an entity through interfaces [adapted from ISO/IEC TR 14252]

4.1.7 Tile

spatial subset of geographic data [ISO 19115:2003]

4.2 Abbreviated terms

- CRS Coordinate Reference System
- CSW Catalogue Service for the Web
- DGIWG Defence Geospatial Information Working Group
- DMF DGIWG Metadata Foundation
- ESM Elevation Surface Model
- GI Geospatial Information
- ISO International Organization for Standardization
- MD Metadata Package (UML from ISO 19115)

MGCP	Multinational Geospatial Co-production Program
NATO	North Atlantic Treaty Organisation
NGMP	NATO Geospatial Metadata Profile
OGC	Open Geospatial Consortium
STANAG	STANdardisation AGreement
UML	Unified Modelling Language
URI	Unique Resource Identifier
URL	Uniform Resource Locator
URN	Uniform Resource Name
UUID	Universal Unique Identifier
WMS	Web Map Service
WMTS	Web Map Tile Service
WFS	Web Feature Service
XML	Extensible markup language

5 DMF metadata elements

5.1 General

5.1.1 Viewpoints

The DGIWG Metadata Vision defines a general metadata use case involving metadata elements in four different contexts (i.e. use case scenarios):

- •Discovery concerns the most important metadata elements, i.e. the metadata elements involved when a user needs to discover existing resources;
- Evaluation concerns the metadata elements needed to understand whether the discovered resources meet the user requirements;
- •Use concerns the metadata elements needed to access and use the resource;
- •Management concerns the metadata elements needed to manage the existing resources.

From a user viewpoint, the involved DMF metadata elements depend on these four contexts. Four viewpoints corresponding each to one of these four contexts are expressed here as sets of metadata elements applicable to the specific context.

Req 1. A candidate Metadata Catalogue shall take into account the DMF metadata element viewpoints in the interactions with the users (user interface, sets of metadata elements provided to the users in a given context).

5.1.2 METADATA ELEMENT SETS

The DMF metadata elements document different aspects of the resources including their identification, the related quality information, the spatial representation and the content description of the resource data. Each aspect is dealt with by the definition of an identified element set grouping the metadata elements covering the documentation of the aspect.

This grouping mechanism is important for the users especially when the number of metadata elements to be considered becomes high.

Req 2. A candidate Metadata Catalogue shall take into account the DMF metadata element sets in the interactions with the users.

5.1.3 METADATA CLASSES

The DGIWG Metadata Foundation defines several metadata classes:

- DMF/Core defines the minimum set of metadata elements to be implemented by any metadata catalogue. This set satisfies the discovery use case.
- DMF/Common is an additional set of metadata elements for a more complete description of any type of resources supported by DMF. It extends DMF/Core and covers discovery and basic evaluation use cases.
- DMF/Services extends DMF/Core for service metadata and can be used together with DMF/Common (i.e. it is possible to use DMF/Services on top of DMF/Core (if DMF/Common elements are not needed) or on top of DMF/Common for an extensive profile).
- DMF/Data extends DMF/Common for data related resources (i.e. dataset, series and tile). DMF/Data adds metadata elements for evaluation and use.
- DMF/Data+ extends DMF/Data for the implementation of coverage quality results and other metadata elements introduced in ISO 19115-2 but having some applications for any geospatial products.
- A DMF/Sensor class extending DMF/Data for sensors is foreseen but is not yet defined.

- DMF/NATO extends DMF/Common for NATO and more generally military oriented needs (extensions defined in NGMP, particularly security). It is needed to handle metadata to be exchanged with NATO in conformance with NGMP. DMF/NATO can be implemented with DMF/Core and possibly any other metadata class.
- DMF/Specific is an extension of the ISO metadata standards for high level military implementation of the DMF metadata elements.
 - Req 3. The documentation of a candidate Metadata Catalogue shall lists the supported DMF metadata classes as defined in clause 5.1.3 of this document.
 - Req 4. A candidate Metadata Catalogue shall support at least the DMF/Core.
 - Req 5. A candidate metadata Catalogue having an output facility shall propose a mechanism to output a DMF Metadata Set conforming to one of the supported DMF metadata classes.
 - Req 6. A candidate profile of the DMF shall define the profiled DMF metadata classes. It shall respect the rules for profiling a DMF metadata class defined in Annex A.
 - Req 7. A candidate profile of the DMF can define one or more metadata classes extending the DMF. It shall respect the rules for extending DMF defined in Annex A.

5.1.4 METADATA ELEMENT REQUIREMENTS

Each DMF metadata element pertains to one metadata class. Each metadata element of the DMF has:

- A unique Identifier introduced for consistency of the documentation;
- A **Title** serving as a human-oriented comprehensive identifier;
- An indication of the related metadata class;
- A Description statement which may include the expression of constraints (preceded by "Constraints:") applicable to the metadata element;
- A Value Domain defining the applicable data types and vocabularies, as well as the applicable restrictions of the domain of values. Individual values are expressed in bold.
- A Cardinality statement.

Each basic type and vocabulary also pertains to one metadata class. Some data types are complex, i.e. they comprise of a set of properties also having an identifier, a title, a description, an indication of the related metadata class, a value domain and a cardinality. A complex data type implicitly pertains to the metadata classes defined for its properties (i.e. the complex type properties may relate to different metadata classes).

The cardinality statement may be expressed as:

- a number of occurrences (typically 1 indicates that one and only one occurrence is expected), or;
- •a range expressing a minimum and maximum number of occurrences. The format of a range of occurrences is *n..m* where:
- •n is a positive integer or **0** indicating that the field is optional, i.e. it may not occur on any resource;
- •m is a positive integer or * indicating that the maximum is unbounded.

The cardinality statement defines the minimum and maximum number of occurrences of the DMF metadata elements in terms of relevance for the types of resources supported by DMF. A metadata element is optional (i.e., its minimum occurrence is set to 0) when it may not occur when documenting any resource in the scope of DMF.

Constraints are expressed when the relevance of the metadata elements is specific to some resource types or depends on the value of other metadata elements.

- Req 8. Within a DMF Metadata Set describing a dataset, dataset series, service, tile, or nonGeographicDataset, each metadata element of the supported metadata classes shall occur as many times as specified by the cardinality and constraint statements.
- Req 9. Within a DMF Metadata Set describing a dataset, dataset series, service, tile, or nonGeographicDataset, each instance of a property or metadata element having a complex data type shall comprise the property instances applicable to the supported metadata classes according to the data type definition.
- Req 10. The content of each occurrence of a DMF Metadata Set shall conform to the value domain (including the data type definition) and description (including the identified constraints) of the metadata element.
- Req 11. A candidate Metadata Catalogue shall be able to manage each of the metadata elements, data types and complex data type properties pertaining to the supported metadata classes, whether it is or not optional.

Reciprocally, a mandatory metadata element (i.e., its minimum occurrence is set to 1 or more) does not have to be implemented by a metadata catalogue if it is not part of the supported metadata classes.

Req 12. A candidate Metadata Catalogue shall at least be able to ingest and/or output DMF Conformant Metadata Sets, depending on the user requirements.

The constraints applicable to DMF profiles with respect to the cardinality of the metadata elements are part of the rules for profiling defined in Annex A.

The following documentation of the DMF metadata elements is composed of:

- The overview of the DMF metadata elements (see clause **Erreur ! Source du renvoi introuvable.**) which expresses the identifier, the title, the metadata class and the cardinality statement of the DMF Metadata Elements. It also organizes the metadata elements into four different viewpoints
- The composition of the metadata classes providing for each of them (see clause Erreur ! Source du renvoi introuvable.):
 - The list of related metadata elements;
 - The list of related properties of complex data types;
 - The list of applicable vocabularies and basic types.
- The detailed description of the DMF metadata elements organised by metadata element sets (see clause Erreur ! Source du renvoi introuvable.).

5.2 Metadata Element Overview

For a detailed description of the metadata elements see clause 5.4.

ldentifier	Title	Card	Metadata	Viewpoints			
Identifier	The	Card	Class	D	Е	U	Μ
MDSID	Metadata Set Identifier	01	DMF/Core				Х
MDPTSID	Parent Metadata Set Identifier	01	DMF/Common				Х
MDDLOC	Metadata Default Locale	1	DMF/Core		х	Х	Х
MDTLOC	Metadata Translation	0*	DMF/Common			Х	Х
MDRPTY	Metadata Responsible Party	1*	DMF/Core	х	х	Х	Х

Identifier	Title	Card	Metadata	Viewpo D E		ioc	nts
Identinei	nue	Caru	Class			U	М
MDDATE	Metadata Date Stamp	1	DMF/Core	Х	х	Х	Х
MDSTD	Metadata Standard	1	DMF/Core		х	х	Х
MDSCST	Metadata Security Constraint	0*	DMF/Common	х	х	х	Х
MDREL	Metadata Releasability Addressee	0*	DMF/NATO	х	х	х	Х
MDLCST	Metadata Legal Constraint	0*	DMF/Common		х	х	Х
MDMFRQ	Metadata Maintenance Frequency	01	DMF/Common		х	х	Х
<u>RSTITLE</u>	Resource Title	_1 _	DMF/Core	х	х	Х	Х
<u>RSALT</u>	Resource Alternate Title	01	DMF/Common		х	х	Х
RSABSTR	Resource Abstract	1	DMF/Core	х	х	х	Х
<u>RSPURP</u>	Resource Purpose	01	DMF/Core	х	х	х	Х
<u>RSTYPE</u>	Resource Type Code	1	DMF/Core	х	х	х	Х
<u>RSTYPN</u>	Resource Type Name	01	DMF/Core	х	х	х	Х
<u>RSED</u>	Resource Edition	01	DMF/Core		х	х	Х
RSEDDAT	Resource Edition Date	01	DMF/Core		х	х	х
<u>RSID</u>	Resource Identifier	0*	DMF/Core	х	х	х	Х
<u>RSKWDS</u>	Resource Keyword Set	0*	DMF/Core	х	х	х	Х
RSPSPC	Resource Product Specification	01	DMF/Common		х	х	Х
<u>THUMB</u>	Resource Thumbnail	01	DMF/Core	х	х	х	Х
GPHICS	Resource Graphics	0*	DMF/Common		х	х	Х
RSSCALE	Resource Equivalent Scale	0*	DMF/Core	х	х	х	Х
RSGSD	Resource Ground Sample Distance	01	DMF/Core	х	х	х	Х
<u>RSLOC</u>	Resource Locale	1*	DMF/Core	J	х	х	Х
<u>RSRPTP</u>	Resource Spatial Representation Type	01	DMF/Core	х	х	х	Х
DGITYP	Geospatial Information Type	01	DMF/Core	х	х	х	Х
<u>RSGFLV</u>	Resource Georeferencing Level	01	DMF/Core	Х	х	Х	Х
RSPREF	Resource Representation Form	01	DMF/Core	х	х	х	Х
<u>RSDTLVL</u>	Resource Data Level	01	DMF/NATO	Х	х	х	Х
<u>RSTOPIC</u>	Resource Topic Category	1*	DMF/Core	х	х	х	Х
<u>RSTHEME</u>	Resource Theme	0*	DMF/Core	Х	х	х	Х
<u>RSSERI</u>	Name of Resource Series	01	DMF/Core	Х	х	х	Х
<u>RSSHNA</u>	Resource Sheet Name	01	DMF/Core	Х	х	х	Х
<u>RSENVD</u>	Resource Environment Description	01	DMF/Data			х	Х
<u>RSREM</u>	Resource Remark	01	DMF/Common	х	х	х	Х

Identifier	Title	Card	Metadata	Viewpoi		ooir	nts
luentinei	The	Caru	Class	D	Е	U	М
<u>RSFMT</u>	Resource Format	01	DMF/Data		Х	Х	Х
<u>SRTYPE</u>	Service Type	1	DMF/Services	х	х	Х	Х
<u>SRTVER</u>	Service Type Version	1	DMF/Services	х	Х	Х	Х
SRCPLING	Service Coupling Type	1	DMF/Services		Х	Х	Х
SROPRS	Resource Operated by the Service	0*	DMF/Services		Х	Х	Х
<u>SROPER</u>	Service Operation	1*	DMF/Services		Х	Х	Х
SRCORS	Service Coupled Resource	0*	DMF/Services			Х	Х
<u>GRSPREP</u>	Spatial Representation of a Georectified Gridded Coverage	01	DMF/Data			х	x
GRCINF	Content Information of the Coverage	01	DMF/Data			Х	Х
VCTOLVL	Topology Level	01	DMF/Data			Х	Х
<u>VGEOM</u>	Geometric Object	0*	DMF/Data			Х	Х
FCDESC	Feature Catalogue Description	01	DMF/Data	0		х	Х
<u>RSEXT</u>	Resource Extent	0*	DMF/Core	х	х	Х	Х
<u>RSRSYS</u>	Resource Reference System	0*	DMF/Core			Х	х
<u>RSSTAT</u>	Resource Status	01	DMF/Common				Х
<u>RSDATE</u>	Resource Reference Date	1*	DMF/Core	х	Х	Х	Х
<u>RSRPTY</u>	Resource Responsible Party	0*	DMF/Core		х	х	х
<u>RSMTNC</u>	Resource Maintenance	01	DMF/Common		х	Х	х
<u>RSSCST</u>	Resource Security Constraint	0*	DMF/Core	х	Х	х	Х
<u>RSREL</u>	Resource Releasability	0*	DMF/NATO	х	Х	х	Х
<u>RSUSE</u>	Resource Use Limitation	0*	DMF/Core		х	Х	Х
<u>RSLCST</u>	Resource Legal Constraint	0*	DMF/Core	1	х	Х	Х
<u>RSLING</u>	Resource Lineage	1	DMF/Core	х	Х	Х	Х
<u>RSRQR</u>	Resource Regulated Quality Report	0*	DMF/Data		Х	Х	Х
<u>RSUQR</u>	Resource Unspecified Quality Report	0*	DMF/Data		Х	Х	Х
RSSRC	Source of the Resource	0*	DMF/Data		Х	Х	Х
<u>RSPRST</u>	Resource Process Step	0*	DMF/Data		Х	Х	Х
RSSPUS	Resource Usage	0*	DMF/Common			Х	Х
<u>RSDFMT</u>	Resource Distribution Format	1*	DMF/Core	х	Х	Х	х
RSONLLC	Resource Online Location	0*	DMF/Core		Х	Х	х
<u>RSUD</u>	Resource Unit of Distribution	01	DMF/Data			Х	Х
<u>RSTS</u>	Resource Transfer Size	01	DMF/Data			Х	Х

Identifier	Title	Card	Metadata	Vi	ewp	ooir	nts
identinei	The	Garu	Class	D	Е	U	М
<u>RSOFDM</u>	Resource Offline Distribution Medium	0*	DMF/Data			Х	Х

5.3 Metadata classes

5.3.1 DMF/Core

DMF/Core defines the minimum set of metadata elements to be implemented by any metadata catalogue. This set satisfies the discovery use case.

5.3.1.1 Metadata elements

		Card	Metadata Class	Viewpoints				
Identifier	Title			D	Е	υ	М	
MDSID	Metadata Set Identifier	01	DMF/Core				Х	
MDDLOC	Metadata Default Locale	1	DMF/Core		х	х	х	
MDRPTY	Metadata Responsible Party	1*	DMF/Core	х	х	х	х	
MDDATE	Metadata Date Stamp	1	DMF/Core	Х	х	х	Х	
MDSTD	Metadata Standard	1	DMF/Core		х	х	Х	
RSTITLE	Resource Title	1	DMF/Core	Х	х	х	х	
RSABSTR	Resource Abstract	1	DMF/Core	Х	х	х	Х	
<u>RSPURP</u>	Resource Purpose	01	DMF/Core	Х	х	х	Х	
<u>RSTYPE</u>	Resource Type Code	1	DMF/Core	х	х	х	Х	
<u>RSTYPN</u>	Resource Type Name	01	DMF/Core	х	х	х	х	
RSED	Resource Edition	01	DMF/Core		х	х	х	
RSEDDAT	Resource Edition Date	01	DMF/Core	0	х	х	Х	
RSID	Resource Identifier	0*	DMF/Core	х	х	х	Х	
<u>RSKWDS</u>	Resource Keyword Set	0*	DMF/Core	х	х	х	Х	
THUMB	Resource Thumbnail	01	DMF/Core	Х	х	х	Х	
RSSCALE	Resource Equivalent Scale	0*	DMF/Core	Х	х	х	Х	
RSGSD	Resource Ground Sample Distance	01	DMF/Core	Х	х	Х	Х	
<u>RSLOC</u>	Resource Locale	1*	DMF/Core		х	х	Х	
<u>RSRPTP</u>	Resource Spatial Representation Type	01	DMF/Core	Х	х	х	Х	
DGITYP	Geospatial Information Type	01	DMF/Core	х	Х	х	Х	
<u>RSGFLV</u>	Resource Georeferencing Level	01	DMF/Core	х	Х	х	Х	
RSPREF	Resource Representation Form	01	DMF/Core	х	Х	х	Х	
<u>RSTOPIC</u>	Resource Topic Category	1*	DMF/Core	Х	х	х	Х	

l de mtifie r	Title	Card	Metadata	Viewpoints				
Identifier		Card	Class	D	Е	U	Μ	
RSTHEME	Resource Theme	0*	DMF/Core	Х	Х	Х	Х	
RSSERI	Name of Resource Series	01	DMF/Core	х	Х	Х	Х	
<u>RSSHNA</u>	Resource Sheet Name	01	DMF/Core	х	Х	Х	Х	
RSEXT	Resource Extent	0*	DMF/Core	х	Х	Х	Х	
<u>RSRSYS</u>	Resource Reference System	0*	DMF/Core			Х	Х	
<u>RSDATE</u>	Resource Reference Date	1*	DMF/Core	х	Х	х	Х	
<u>RSRPTY</u>	Resource Responsible Party	0*	DMF/Core		Х	Х	Х	
RSSCST	Resource Security Constraint	0*	DMF/Core	х	Х	Х	Х	
RSUSE	Resource Use Limitation	0*	DMF/Core		х	х	Х	
RSLCST	Resource Legal Constraint	0*	DMF/Core		х	х	Х	
<u>RSLING</u>	Resource Lineage	1	DMF/Core	х	х	х	Х	
<u>RSDFMT</u>	Resource Distribution Format	1*	DMF/Core	х	х	х	х	
RSONLLC	Resource Online Location	0*	DMF/Core	\mathbb{N}	х	х	Х	

5.3.1.2 Basic Types

The following basic types are part of the DMF/Core:

- <u>Date</u>
- DateTime
- Float
- Integer
- <u>String</u>
- <u>URI</u>
- <u>URL</u>
- <u>UUID</u>

5.3.1.3 Vocabularies

The following codelists are part of the DMF/Core:

- Language Codelist
- Character Set Codelist
- Georeferencing Level Codelist
- Geospatial Information Type Codelist
- Representation Form Codelist
- <u>Resource Type Codelist</u>
- <u>Spatial Representation Type Codelist</u>
- Thematic Codelist
- Topic Category Enumeration
- <u>Classification Level Codelist</u>
- NATO Body Codelist
- Role Codelist
- <u>Boolean</u>

- Date Type Codelist
- <u>Keyword Type Codelist</u>
- Unit of Measure Codelist

5.3.1.4 Complex Types

The following properties of <u>Geographic Box</u> are part of DMF/Core:

- <u>west</u>
- east
- south
- <u>north</u>

The following properties of <u>Citation</u> are part of DMF/Core:

- <u>title</u>
- referenceDate
- <u>version</u>
- identifier
- <u>citedParty</u>

The following properties of **Distance** are part of DMF/Core:

- value
- <u>unit</u>

The following properties of **Polygon** are part of DMF/Core:

- <u>exterior</u>
- <u>crs</u>

The following properties of Patch are part of DMF/Core:

point

The following properties of Format are part of DMF/Core:

• <u>citation</u>

The following properties of <u>Free Text</u> are part of DMF/Core:

- value
- translation

The following properties of <u>Security Constraint</u> are part of DMF/Core:

- <u>level</u>
- system

The following properties of Legal Constraint are part of DMF/Core:

• <u>statement</u>

The following properties of <u>Online Location</u> are part of DMF/Core:

STD-DP-12-010

location

The following properties of Party are part of DMF/Core:

- orgName
- <u>name</u>
- position
- <u>country</u>

The following properties of <u>Responsible Party</u> are part of DMF/Core:

- party
- <u>role</u>

The following properties of <u>Temporal Extent</u> are part of DMF/Core:

- start
- <u>end</u>

The following properties of <u>Reference Date</u> are part of DMF/Core:

- <u>date</u>
- <u>dateType</u>

The following properties of Locale are part of DMF/Core:

- language
- <u>encoding</u>
- <u>identifier</u>

The following properties of <u>Controlled Vocabulary</u> are part of DMF/Core:

- <u>keyword</u>
- <u>thesaurus</u>
- <u>type</u>

The following properties of Identifier are part of DMF/Core:

- <u>code</u>
- <u>namespace</u>

The following properties of **Translation** are part of DMF/Core:

- translatedText
- localeId

The following properties of **Extent** are part of DMF/Core:

- description
- temporalExtent
- <u>boundingBox</u>
- <u>geogld</u>
- <u>boundingPolygon</u>
- <u>verticalExtent</u>

The following properties of VerticalExtent are part of DMF/Core:

- minz
- maxz •

The following properties of CRS are part of DMF/Core:

• uri

5.3.2 DMF/Common

DMF/Common is an additional set of metadata elements for a more complete description of any type of resources supported by DMF. It extends DMF/Core and covers discovery and basic evaluation use cases.

Identifier	Tial	Quard	Metadata	Viewpoints			
Identifier	Title	Card	Class	D	Е	U	м
MDPTSID	Parent Metadata Set Identifier	01	DMF/Common	-			х
MDTLOC	Metadata Translation	0*	DMF/Common			х	х
MDSCST	Metadata Security Constraint	0*	DMF/Common	х	х	х	х
MDLCST	Metadata Legal Constraint	0*	DMF/Common		х	х	х
MDMFRQ	Metadata Maintenance Frequency	01	DMF/Common		х	х	х
<u>RSALT</u>	Resource Alternate Title	01	DMF/Common		х	х	х
RSPSPC	Resource Product Specification	01	DMF/Common		х	Х	х
<u>GPHICS</u>	Resource Graphics	0*	DMF/Common		х	х	х
<u>RSREM</u>	Resource Remark	01	DMF/Common	х	х	Х	х
RSSTAT	Resource Status	01	DMF/Common			/	Х
<u>RSMTNC</u>	Resource Maintenance	01	DMF/Common	7	х	х	х
RSSPUS	Resource Usage	0*	DMF/Common	/		Х	х

5.3.2.1 Metadata elements

5.3.2.2 Vocabularies

The following codelists are part of the DMF/Common:

- **Online Function Codelist** •
- **Status Codelist** •
- **Frequency Codelist** •
- **Restriction Codelist**
- **Quality element Codelist**

5.3.2.3 Complex Types

The following properties of Security Constraint are part of DMF/Common:

- <u>note</u>
- handling
- <u>limitation</u>

The following properties of Legal Constraint are part of DMF/Common:

- <u>access</u>
- <u>use</u>
- <u>other</u>

The following properties of **Online Location** are part of DMF/Common:

• <u>function</u>

The following properties of Party are part of DMF/Common:

- address
- postalCode
- administrativeArea
- <u>city</u>
- phone
- <u>fax</u>
- <u>email</u>

The following properties of Process Step are part of DMF/Common:

- description
- <u>rationale</u>
- <u>date</u>
- processor

The following properties of <u>Regulated Quality Report</u> are part of DMF/Common:

- <u>identifier</u>
- <u>method</u>
- <u>cnfResult</u>

The following properties of Unspecified Quality Report are part of DMF/Common:

- qualityElement
- measureName
- measureDescription
- <u>method</u>
- <u>cnfResult</u>

The following properties of <u>Conformance Result</u> are part of DMF/Common:

- <u>conformance</u>
- explanation
- specification

The following properties of <u>Support File</u> are part of DMF/Common:

- <u>name</u>
- <u>description</u>

The following properties of <u>Usage</u> are part of DMF/Common:

- <u>name</u>
- Iimitation
- userContact

The following properties of <u>Maintenance Information</u> are part of DMF/Common:

- maintenanceDate
- maintenanceFrequency
- maintenanceNote

5.3.3 DMF/Services

DMF/Services extends DMF/Core for service metadata and can be used together with DMF/Common.

Identifier	Title	Card	Metadata	Viewpoints			
		Card	Class	D	Е	U	М
<u>SRTYPE</u>	Service Type	1	DMF/Services	Х	х	Х	Х
<u>SRTVER</u>	Service Type Version	1	DMF/Services	х	х	х	Х
SRCPLING	Service Coupling Type	1	DMF/Services		х	х	Х
SROPRS	Resource Operated by the Service	0*	DMF/Services		х	х	Х
<u>SROPER</u>	Service Operation	1*	DMF/Services		х	х	Х
SRCORS	Service Coupled Resource	0*	DMF/Services			Х	Х

5.3.3.1 Metadata elements

5.3.3.2 Vocabularies

The following codelists are part of the DMF/Services:

- <u>Coupling Type Codelist</u>
- Distributed Computing Platform Codelist

5.3.3.3 Complex Types

The following properties of <u>Service Operation</u> are part of DMF/Services:

- <u>opName</u>
- platform
- <u>connectPoint</u>

The following properties of <u>Service Coupling</u> are part of DMF/Services:

- <u>operationName</u>
- <u>identifier</u>
- <u>scope</u>

5.3.4 DMF/Data

DMF/Data extends DMF/Common for data related resources (i.e. dataset, series and tile). DMF/Data adds metadata elements for evaluation and use.

5.3.4.1 Metadata elements

l de m tifie m	Title	Card	Card Metadata		a Viewpoii		
Identifier	Title	Card	Class	D	Е	U	М
RSENVD	Resource Environment Description	01	DMF/Data			Х	Х
<u>RSFMT</u>	Resource Format	01	DMF/Data		Х	Х	Х
<u>GRSPREP</u>	Spatial Representation of a Georectified Gridded Coverage	01	DMF/Data			х	х
GRCINF	Content Information of the Coverage	01	DMF/Data			Х	Х
VCTOLVL	Topology Level	01	DMF/Data		6	Х	Х
VGEOM	Geometric Object	0*	DMF/Data			Х	Х
FCDESC	Feature Catalogue Description	01	DMF/Data			Х	Х
<u>RSRQR</u>	Resource Regulated Quality Report	0*	DMF/Data	C	х	Х	Х
<u>RSUQR</u>	Resource Unspecified Quality Report	0*	DMF/Data	1	х	Х	х
RSSRC	Source of the Resource	0*	DMF/Data		х	Х	Х
<u>RSPRST</u>	Resource Process Step	0*	DMF/Data		х	Х	Х
RSUD	Resource Unit of Distribution	01	DMF/Data			Х	Х
<u>RSTS</u>	Resource Transfer Size	01	DMF/Data			Х	х
<u>RSOFDM</u>	Resource Offline Distribution Medium	0*	DMF/Data			Х	х

5.3.4.2 Vocabularies

The following codelists are part of the DMF/Data:

- <u>Coverage Content Type Codelist</u>
- Medium Name Codelist
- <u>Cell Geometry Codelist</u>
- Topology Level Codelist
- Type Codelist
- Dimension Name Codelist
- Geometric Object Type Code

5.3.4.3 Complex Types

The following properties of <u>Range</u> are part of DMF/Data:

- identifier
- <u>type</u>
- <u>descriptor</u>
- <u>maxValue</u>

STD-DP-12-010

- <u>minValue</u>
- <u>units</u>
- <u>bitsPerValue</u>

The following properties of Format are part of DMF/Data:

decompression

The following properties of Grid Spatial Representation are part of DMF/Data:

- axisDimensionsProperties
- <u>cellGeom</u>
- gridLocation

The following properties of Coverage Content Information are part of DMF/Data:

- <u>contentType</u>
- <u>range</u>

The following properties of <u>Medium</u> are part of DMF/Data:

- <u>name</u>
- <u>volume</u>

The following properties of Regulated Quality Report are part of DMF/Data:

- <u>qtyResult</u>
- descResult

The following properties of Unspecified Quality Report are part of DMF/Data:

- <u>qtyResult</u>
- descResult

The following properties of **Quantitative Result** are part of DMF/Data:

- <u>unit</u>
- <u>result</u>

The following properties of <u>Source</u> are part of DMF/Data:

- <u>description</u>
- <u>extent</u>
- equivalentScale
- <u>citation</u>

The following properties of <u>Dimension</u> are part of DMF/Data:

- dimensionName
- <u>dimensionSize</u>
- <u>resolution</u>

The following properties of <u>Feature Catalogue Information</u> are part of DMF/Data:

- <u>citation</u>
- language
- <u>isoCompliance</u>
- <u>fcInclusion</u>
- <u>featureTypes</u>

The following properties of **Point** are part of DMF/Data:

• coordinate

The following properties of <u>GridLocation</u> are part of DMF/Data:

- <u>cornerPoints</u>
- <u>crs</u>

The following properties of GeometricObjects are part of DMF/Data:

- <u>objectType</u>
- <u>objectCount</u>

5.3.5 DMF/Data+

DMF/Data+ extends DMF/Data for the implementation of coverage quality results and other metadata elements introduced in ISO 19115-2 but having some applications for any geospatial products.

5.3.5.1 Vocabularies

The following codelists are part of the DMF/Data+:

Vector Geometry Codelist

5.3.5.2 Complex Types

The following properties of Anchor are part of DMF/Data+:

- value
- <u>reference</u>

The following properties of <u>Citation</u> are part of DMF/Data+:

location

The following properties of <u>Regulated Quality Report</u> are part of DMF/Data+:

<u>covResult</u>

The following properties of Unspecified Quality Report are part of DMF/Data+:

• <u>covResult</u>

The following properties of Coverage Result are part of DMF/Data+:

• <u>format</u>

- <u>geometry</u>
- gridRep
- <u>content</u>
- <u>file</u>

The following properties of <u>Source</u> are part of DMF/Data+:

• distance

The following properties of <u>CRS</u> are part of DMF/Data+:

• <u>title</u>

5.3.6 DMF/Sensor

DMF/Sensor metadata class extending DMF/Data for sensors is foreseen but is not yet defined.

5.3.7 DMF/NATO

DMF/NATO extends DMF/Common for NATO and more generally military oriented needs (extensions defined in NGMP, particularly security). It is needed to handle metadata to be exchange with NATO in conformance with NGMP. DMF/NATO can be implemented with DMF/Core and possibly any other metadata class.

5.3.7.1 Metadata elements

Identifier	Title	Card	Cord	Cord	Cord	Card Metada	Metadata	Viev	ewpoint		nts
	The	Caru	Class	D	Е	U	М				
MDREL	Metadata Releasability Addressee	0*	DMF/NATO	х	х	х	Х				
RSDTLVL	Resource Data Level	01	DMF/NATO	х	х	х	Х				
RSREL	Resource Releasability	0*	DMF/NATO	х	х	Х	Х				

5.3.7.2 Vocabularies

The following codelists are part of the DMF/NATO:

- Data Level Codelist
- Releasability Codelist

5.3.7.3 Complex Types

The following properties of <u>Releasability</u> are part of DMF/NATO:

- <u>addressee</u>
- <u>statement</u>
- statementExtension

5.3.8 DMF/Specific

DMF/Specific is an extension of the ISO metadata standards for high level military implementation of the DMF metadata elements.

5.3.8.1 Complex Types

The following properties of Coverage Content Information are part of DMF/Specific:

• specialCell

The following properties of <u>Special Cell Values</u> are part of DMF/Specific:

- <u>name</u>
- definition
- <u>cellValue</u>

The following properties of <u>Record</u> are part of DMF/Specific:

• property

The following properties of <u>RecordProperty</u> are part of DMF/Specific:

- <u>name</u>
- value

5.4 Detailed Requirements

5.4.1 Metadata

The following metadata elements are applicable to all resources

Identifier	Title / Description	Value Domain	Card
MDSID [DMF/Core]	 <u>Metadata Set Identifier</u> This is a value uniquely identifying the original and published versions of the metadata set. <i>Constraints:</i> Mandatory when used in a catalog. In this case, it should be the value which enables the user to access a metadata set by its identifier. It is usually generated automatically by the catalog system. 	String It is strongly recommended to provide a unique identifier (e.g. UUID or URI) or a locator (e.g. URL). The value shall be the identifier of an existing metadata set.	01
MDPTSID [DMF/Common]	 <u>Parent Metadata Set Identifier</u> This refers to the metadata set identifier of a resource to which this resource is a subset (child). Typically, the parent metadata set identifier of a dataset metadata set refers to the metadata set of the corresponding dataset series. <i>Constraints:</i> This element is not applicable to services. It is mandatory if an upper-level hierarchy exists, typically if a dataset pertains to a dataset series. 	String It is strongly recommended to provide a unique identifier (e.g. UUID or URI) or a locator (e.g. URL). The value shall be the identifier of an existing metadata set.	01
MDDLOC [DMF/Core]	Metadata Default Locale This is the locale in which the metadata elements are primarily expressed.	Locale Default is eng	1

Identifier	Title / Description	Value Domain	Card
	Constraints: • MDDLOC.identifier is never set.		
MDTLOC [DMF/Common]	Metadata Translation This defines the locale in which some metadata elements may be translated	<u>Locale</u>	0*
MDRPTY [DMF/Core]	Metadata Responsible Party Information about the party responsible for the metadata. The party.role is usually defaulted to pointOfContact. The party.orgName can be defaulted to "To be determined" but it is strongly recommended that each organization set up its own default values.	Responsible Party	1*
MDDATE [DMF/Core]	Metadata Date Stamp The date which specifies when the metadata record was created or updated.	Date or DateTime Default value is the date of the current day.	1
MDSTD [DMF/Core]	Metadata Standard This is a citation of the metadata standard to which the metadata set conforms. Constraints: • The values for MDSTD shall be MDSTD.title='urn:dgiwg:metadata:dmf:1.0. 1:profile:all' and MDSTD.version='1.0.1' for the 'all' profile, MDSTD.title='urn:dgiwg:metadata:dmf:1.0. 1:profile:core' and MDSTD.version='1.0.1' for the 'core' profile, or the values of one of the registered DMF Profiles: (MDSTD.title='urn:dgiwg:metadata:dmf:1.0. 1:profile: <profilename>' and MDSTD.version=' MDSTD.version='<profileversion>'). • Note: For backward compatibility use MDSTD.version='Edition 1' for STANAG 2586.</profileversion></profilename>	Citation	
MDSCST [DMF/Common]	Metadata Security Constraint This element provides a means to express a set of security constraints applicable to the metadata.	Security Constraint	0*
MDREL [DMF/NATO]	Metadata Releasability Addressee This element establishes a body to which the metadata can be released.	Releasability Codelist, NATO Body Codelist or String The String value is expected to be a 3- character country codes from STANAG 1059 when available.	0*
MDLCST [DMF/Common]	Metadata Legal Constraint This element provides a means to express a set of legal constraints applicable to the metadata.	Legal Constraint	0*

Identifier	Title / Description	Value Domain	Card
MDMFRQ [DMF/Common]	Metadata Maintenance Frequency This element provides information on the frequency with which changes and additions are made to the metadata after the initial metadata is completed.		01

5.4.2 Identification

The following metadata elements are applicable to all resources

Identifier	Title / Description	Value Domain	Card
RSTITLE	Resource Title This is a characteristic and often unique name by which the	Free Text Default is To	1
[DMF/Core]	resource is known. Default value is "To be determined" but it is very strongly recommended to find a better and proper title for the resource.	be determined	
9	Recommendations: • Include an indication on the geographic area covered by the data		
	 Include the version of the data if several versions are available 	13	
66	 Avoid any reference to a responsible party Avoid acronyms or define them (either in the title or in the abstract). Example : "50K single product made from MGCP data on Mali" 	UIN G	
RSALT	Resource Alternate Title This is a short name, a more colloquial name or a name in	Free Text	01
[DMF/Common]	another language by which the resource is known.		
RSABSTR [DMF/Core]	Resource Abstract This is a brief textual summary of the content of the resource. Default value is "To be determined" but it is very strongly recommended to find a better and proper abstract for the resource. Recommendations: • The abstract should include human-readable information to explain the product specificity. Example: This product provides a rapid mapping from MGCP (Multinational Geospatial Coproduction Program) data focusing on Mali.	Free Text Default is To be determined	1
RSPURP [DMF/Core]	Resource Purpose This is a summary of the intentions with which the resource was developed	Free Text	01
RSTYPE	Resource Type Code This is the type code of the resource described by the	Resource Type Codelist	1

Identifier	Title / Description	Value Domain	Card
[DMF/Core]	metadata: dataset and dataset series, services, tiles and nonGeographicDataset are the only types of resources in the scope of DMF.	Default is <u>dataset</u>	
RSTYPN [DMF/Core]	 <u>Resource Type Name</u> This is the type name of the resource described by the metadata. <i>Constraints:</i> RSTYPN value shall differ from RSTYPE when it is set, in order to provide a more comprehensive name for the type of resource. RSTYPN should be documented if RSTYPE not equal to dataset 	<u>Free Text</u>	01
RSED [DMF/Core]	Resource Edition This is the version identifier of the resource.	<u>String</u>	01
RSEDDAT [DMF/Core]	Resource Edition Date This is the reference date of this edition of the resource (see RSED).	<u>Date</u> or <u>DateTime</u>	01
RSID [DMF/Core]	Resource Identifier This is a value uniquely identifying the resource within a specific context. It is highly recommended to provide at least a unique identifier code value (i.e., a code independent of any namespace), typically a URI.	Identifier	0*
RSKWDS [DMF/Core]	Resource Keyword Set Set of keywords used to describe the resource	Controlled Vocabulary	0*
RSPSPC [DMF/Common]	Resource Product Specification Product specification the resource is conformant to.	<u>Citation</u>	01
THUMB [DMF/Core]	Resource Thumbnail Link access to the thumbnail of the resource	URI URL or File Path	01
GPHICS [DMF/Common]	Resource Graphics Sample, overview or other illustration of the resource Constraints: • One value of the following values should be used for GPHICS.description: 'Overview' (overall illustration for the resource), 'Sample' (representative extract of the resource, illustrating data density), 'Legend' (legend for the resource) or 'TilingScheme' (partitioning of the space).	Support File	0*

5.4.3 Data Identification

The following metadata elements are applicable to all resources except services.

Identifier	Title / Description	Value Domain	Card
RSSCALE [DMF/Core]	Resource Equivalent Scale Each equivalent scale is expressed as an integer value expressing the scale denominator. Note: Not applicable to non-geographic data.	Integer	0*
RSGSD [DMF/Core]	Resource Ground Sample DistanceGround sample distances of the resource(typically for gridded data and imagery- derived products).A resolution distanceshall be expressed as a distance.Note: Not applicable to non-geographic data.Constraints:• It is strongly recommended to provide at least either a Resource Equivalent Scale (RSSCALE) or a Resource Ground Sample Distance (RSGSD).	Distance	01
RSLOC [DMF/Core]	Resource Locale The locale(s) used within the resource. <i>Constraints:</i> • <i>RSLOC.identifier is never set.</i>	Locale It may be defaulted to the metadata default locale.	1*
RSRPTP [DMF/Core]	Resource Spatial Representation Type This describes the method used to spatially represent geographic information. Note: Not applicable to analogue data.	Spatial Representation Type Codelist	01
DGITYP [DMF/Core]	Geospatial Information Type Information about the type of geospatial information provided by the resource. Note: Not applicable to non-geographic data.	Geospatial Information Type Codelist	01
RSGFLV [DMF/Core]	Resource Georeferencing Level Level of georeferencing of the resource. Note: Not applicable to non-geographic data.	Georeferencing Level Codelist	01
RSPREF [DMF/Core]	Resource Representation Form This metadata element defines whether the resource is analogue or digital.	Representation Form Codelist	01
RSDTLVL [DMF/NATO]	Resource Data Level The Resource Data Level is a method of categorizing resolution bands of digital geospatial information (including imagery) by equivalence to paper map scales. Note: Not applicable to non-geographic data.	Data Level Codelist	01
RSTOPIC	Resource Topic Category	Topic Category Enumeration	1*

Identifier	Title / Description	Value Domain	Card
[DMF/Core]	The topic category is a high-level classification scheme to assist in the grouping and topic-based search of available spatial data resources. Note: There is no specific topic category defined for topographic dataset and series. The best match is imageryBaseMapsEarthCover code.		
RSTHEME	Resource Theme Theme provides more precise thematic	Thematic Codelist	0*
[DMF/Core]	information enabling discovery of data.	4	
RSSERI [DMF/Core]	Name of Resource SeriesWhen the resource pertains to a series, this is the name of the series.Constraints:• This metadata element is not applicable to series and services.	String	01
RSSHNA [DMF/Core]	Resource Sheet NameWhen the resource pertains to a series, this is the name or identifier of the resource as part of the series. The term "Sheet Name" is used by analogy with map series and map sheets, but it is applicable to other types of data.Constraints:• This metadata element is not applicable to series and services.	String	01
RSENVD [DMF/Data]	Resource Environment Description This element is provided in order to give information about producer's processing environment, including items such as the software, the computer operating system, file name, and the dataset size.	Free Text	01
RSREM [DMF/Common]	Resource Remark Any remark about the resource	Free Text	01
RSFMT [DMF/Data]	Resource Format This is the description of the computer language construct that specifies the representation of data objects in the producer system (native format of the resource). NOTE: This element may be used to evaluate the impact of the transformation of the data from the Resource Format to the Resource Distribution Format. Although the Resource Distribution Format is in the Core metadata class, the Resource Format stands in the Data metadata class. <i>Constraints:</i>	Format	01

Identifier	Title / Description	Value Domain	Card
	• This element should be used only if different from the Resource Distribution Format.		

5.4.4 Service Identification

The following metadata elements are only applicable to services.

Identifier	Title / Description	Value Domain	Card
SRTYPE [DMF/Services]	<u>Service Type</u> A service type name. For OGC Web Services, the value defined by the applicable OGC Specification has to be used (e.g. 'WMS', WFS', 'CSW', 'WMTS',)	<u>String</u> Default is unknown	1
SRTVER [DMF/Services]	<u>Service Type Version</u> Version of the service type. For OGC Web Services, the value defined by the applicable OGC Specification has to be used.	<mark>String</mark> Default is unknown	1
SRCPLING [DMF/Services]	Service Coupling Type Type of coupling between service and associated data (if exists)	Coupling Type Codelist Default is Loose	1
SROPRS [DMF/Services]	Resource Operated by the Service Provides a reference to the dataset on which the service operates <i>Constraints:</i> • Mandatory when coupling type is tight or mixed.		0*
SROPER [DMF/Services]	Service Operation Provides information about the operations that comprise the service	Service Operation	1*
SRCORS	Service Coupled Resource Further description of the data coupling in the case of tighly coupled services. It links a given operationName with a data set identified by an "identifier". And it requires that a given operationName or identifier shall refer to an existing operationName given by SROPER.name or an identifier given by RSID.code, respectively. <i>Constraints:</i> • Only applicable to tightly coupled services.	Service Coupling	0*

5.4.5 Coverage Description

The following metadata elements are only applicable to coverage data.

Identifier	Title / Description	Value Domain	Card
GRSPREP	Spatial Representation of a Georectified Gridded Coverage	Grid Spatial Representation	01

Identifier	Title / Description	Value Domain	Card
[DMF/Data]	 The spatial representation of the grid provides the parameters needed to compute the location of any cell of a georectified grid. <i>Constraints:</i> When the coverage is a georectified grid. 		
GRCINF [DMF/Data]	Content Information of the Coverage Describes the coverage content	Coverage Content Information	01

5.4.6 Vector Representation

The following metadata elements are only applicable to vector data.

Identifier	Title / Description	Value Domain	Card
VCTOLVL [DMF/Data]	Topology Level Code which identifies the degree of complexity of the spatial relationships	Topology Level Codelist	01
VGEOM [DMF/Data]	<u>Geometric Object</u> Type and count of geometric object <i>Constraints:</i> • There shall be one and only one VGEOM per geometry available in the data.	GeometricObjects	0*

5.4.7 Feature Catalogue

The following metadata elements are not applicable to service.

Identifier	Title / Description	Value Domain	Card
FCDESC	Feature Catalogue Description	Feature Catalogue	01
[DMF/Data]	Description of the feature catalogues	Information	

5.4.8 Spatiotemporal

The following metadata elements are applicable to all resources except non-geographic data.

Identifier	Title / Description	Value Domain	Card
RSEXT [DMF/Core]	Resource Extent This is either a positional extent, either a temporal extent or a vertical extent. Constraints: • Except for non-geographic data and loose services, one of bounding box or geographic identifier is mandatory.	<u>Extent</u>	0*
RSRSYS	Resource Reference System	CRS	0*

Identifier	Title / Description	Value Domain	Card
	This is a spatial or temporal reference system used in the resource.		

5.4.9 Management

The following metadata elements are applicable to all resources.

Identifier	Title / Description	Value Domain	Card
RSSTAT [DMF/Common]	Resource Status This is information about the status of the resource.	Status Codelist	01
RSDATE [DMF/Core]	 <u>Resource Reference Date</u> Reference date of the cited resource. The type of date may be creation, publication or revision. <i>Constraints:</i> When RSTYPE is dataset or series, there should be one creation date. The resource publication date occurs as many times as the resource has been published. For a service, use the publication date of the service. 	Reference Date	1*
RSRPTY [DMF/Core]	Resource Responsible Party This is the description of the organization(s) associated with the resource, e.g. the originating organization, custodian.	<u>Responsible</u> <u>Party</u>	0*
RSMTNC [DMF/Common]	Resource Maintenance This is a set of information about the maintenance of the resource.	Maintenance Information	01

5.4.10 Constraint

The following metadata elements are applicable to all resources

Identifier	Title / Description	Value Domain	Card
RSSCST [DMF/Core]	Resource Security Constraint This element provides a means to express a set of security constraints applicable to the resource	<u>Security</u> <u>Constraint</u>	0*
rsrel [DMF/NATO]	Resource Releasability This element provides a means to express a set of releasability information applicable to the resource.	<u>Releasability</u>	0*
RSUSE [DMF/Core]	Resource Use Limitation This element provides a means to express general use limitations (limitations not implied by security or legal constraints) of the resource.	Free Text	0*
RSLCST	Resource Legal Constraint	Legal Constraint	0*

Identifier	Title / Description	Value Domain	Card
[DMF/Core]	This element provides a means to express a set of legal constraints applicable to the resource.		

5.4.11 Quality

The following metadata elements are applicable to all resources

Identifier	Title / Description	Value Domain	Card
RSLING [DMF/Core]	Resource Lineage This is a statement on process history and/or overall quality of the resource. Where appropriate it may include a statement whether the data set has been validated or quality assured, whether it is the official version (if multiple versions exist), and whether it has legal validity.	Free Text Default is To be determined	1
RSRQR [DMF/Data]	Resource Regulated Quality Report Information related to the result of a quality evaluation following a pre-defined registered data quality measure. Please note that this metadata element will be usable only when a registered set of data quality measures will be established within DGIWG Metadata Register.	Regulated Quality Report	0*
RSUQR [DMF/Data]	Resource Unspecified Quality Report Information related to the result of an unspecified quality evaluation (e.g. horizontal and vertical geometric accuracy or cloud mask).	Unspecified Quality Report	0*
RSSRC [DMF/Data]	Source of the Resource This element provides information about the source data used in creating the resource.	Source	0*
RSPRST [DMF/Data]	Resource Process Step This element provides information about an event or transformation in the life of a resource including the process used to maintain the resource.	Process Step	0*
RSSPUS [DMF/Common]	<u>Resource Usage</u> This metadata element may be used to provide information about the intended usage of the data, or recommendations about how to use the data, for example the projection in which the data can be displayed. As an example it can be used to mention a font which can display encoded texts.	<u>Usage</u>	0*

5.4.12 Distribution

The following metadata elements are applicable to all resources

Identifier	Title / Description	Value Domain	Card
RSDFMT	Resource Distribution Format This is the description of the computer language construct that	Format	1*

Identifier	Title / Description	Value Domain	Card
[DMF/Core]	specifies the representation of data objects in a record, file, message, storage device or transmission channel.		
RSONLLC	Resource Online LocationThis element provides the link(s) to the resource and, or the link to additional information about the resource.Constraints:• Mandatory for services	Online Location	0*
RSUD [DMF/Data]	Resource Unit of Distribution This is the description of the unit (tiles, layers, geographic areas, etc.), in which data is available.	Free Text	01
RSTS [DMF/Data]	Resource Transfer Size This is the estimated size of a unit in the specified transfer format, expressed in megabytes. The transfer size is > 0.0	<u>Float</u>	01
RSOFDM [DMF/Data]	Resource Offline Distribution Medium information about offline media on which the resource can be obtained	<u>Medium</u>	0*

5.5 Data types

5.5.1 Basic Types

5.5.1.1 Date

This is a calendar date indicating year, month and day. The format is conformant to ISO 8601: **YYYY-MM-DD**

Where:

- YYYY is a four digit code representing the year,
- MM is a two digit code representing the month and
- DD is a two digit code representing the day of the month.

If only the year is known, use YYYY.

If only the year and month is known, use YYYY-MM.

5.5.1.2 DateTime

This is a combined Date and Time. The format is conformant to ISO 8601: YYYY-MM-DDThh:mm:ssZ

Where:

- YYYY is a four-digit code representing the year,
- MM is a two digit code representing the month (01= January, etc.)
- DD is a two digit code representing the day of the month (01 through 31)
- hh is a two digit code representing the hour (00 through 23) (am/pm NOT allowed)

- mm is a two digit code representing the minutes (00 through 59)
- ss is a two digit code representing the seconds (00 through 59)
- T indicates the start of the required time section
- Z represents the time zone designator in Coordinated Universal Time (UTC)

If only the year is known, use YYYY-01-01T00:00:00Z.

If the month and possibly the day are not known, use 01 as the value of MM (possibly DD).

If the hour and possibly the minute and second is not know, use 00 as the value of hh (possibly mm and ss).

5.5.1.3 Float

A float is a finite representation of a decimal number. Values will be entered with a 'full stop' or 'decimal point' as the decimal separator.

5.5.1.4 Integer

It is an exact, signed whole number, with no fractional part.

5.5.1.5 String

Arbitrary-length sequence of characters. A string property or element can be represented as a URI, URL or UUID string even if the value domain does not explicitly refer to the corresponding data types.

5.5.1.6 URI

A Uniform Resource Identifier is a String compliant with IETF RFC 3986 used to reference information either collocated with or external to the referencing data. A URI property or element can be represented as URL even if the value domain does not explicitly refer to the corresponding data types.

5.5.1.7 URL

A Uniform Resource Locator is a String compliant with IETF RFC 3986 used to reference information either collocated with or external to the referencing data.

5.5.1.8 UUID

A UUID is a String compliant with IETF RFC 4122 used to reference information either collocated with or external to the referencing data.

5.5.2 Complex Types

5.5.2.1 Anchor

The properties of Anchor are listed below.

Identifier	Title / Description	Value Domain	Card
value	Anchor Textual Value	<u>String</u>	1
[DMF/Data+]	This is the nominal value of the free text metadata element. It is a simple String expressed in the Metadata Default Locale		

Identifier	Title / Description	Value Domain	Card
	(See MDDLOC).		
reference	Anchor Reference	<u>URI</u>	01
[DMF/Data+]	This is an identifier or locator of the anchor textual value.		

5.5.2.2 Citation

The properties of Citation are listed below.

Identifier	Title / Description	Value Domain	Card
title [DMF/Core]	Title Title of the cited resource	Free Text	1
referenceDate [DMF/Core]	 <u>Reference Date</u> Reference date of the cited resource <i>Constraints:</i> It is mandatory when it is not a citation of a Format and not a citation of a MDSTD. 	Reference Date	0*
version [DMF/Core]	<u>Version</u> Version of the cited resource <i>Constraints:</i> • It is mandatory when it is a citation of a Format or a citation of a MDSTD.	<u>String</u>	01
identifier [DMF/Core]	Identifier Identifier of the cited resource	Identifier	0*
location [DMF/Data+]	Location URI to localize the cited resource	URI	01
citedParty [DMF/Core]	<u>Cited Party</u> Responsible party for the cited resource	Responsible Party	01

5.5.2.3 Conformance Result

The properties of Conformance Result are listed below.

Identifier	Title / Description	Value Domain	Card
conformance	Conformance Statement	<u>Boolean</u>	1
	Indication of the conformance result		
[DMF/Common]			
explanation	Explanation	Free Text	1
[DMF/Common]	Explanation of the meaning of the conformance for this result	Default is See the referenced specification	

Identifier	Title / Description	Value Domain	Card
specification	Specification	<u>Citation</u>	1
[DMF/Common]	Citation of product specification or user requirement against which the data is being evaluated. The referenceDate is mandatory.		

5.5.2.4 Controlled Vocabulary

The properties of Controlled Vocabulary are listed below.

Identifier	Title / Description	Value Do	main	Card
keyword [DMF/Core]	Keyword Commonly used word(s) or formalised word(s) or phrase(s) used to describe the subject	<u>String</u> <u>Anchor</u>	or	1*
thesaurus [DMF/Core]	Thesaurus Citation of the formally registered thesaurus or a similar authoritative source of keywords. The referenceDate is mandatory. It is strongly recommended to use keywords from identified thesaurus.	Citation	ON	01
type [DMF/Core]	<u>Type</u> Subject matter used to group similar keywords	Keyword Codelist	<u>Type</u>	01

5.5.2.5 Coverage Content Information

A coverage is the distribution of a set of properties (or ranges) on a spatiotemporal domain. When the content type of the coverage is image, there is an implicit interdependency between the coverage properties. Typically, the color of an RGB image cell is the combination of the values of the red, green and blue properties. When the content type of the coverage is physical measurement or classifications, there is barely this kind of interdependency between the different properties even if each property contributes to the definition of the cell range. When the content type is mixed, there is no explicit interdependency but they may exist implicitly (a classification range can be combined with red, green, and blue ranges).

Special Cells may be used to:

- provide a meaning to a full cell sample, typically to define the red, green, and blue values of the "transparent" pixel of an RGB image, and more generally to the values of an interdependent set of properties.
- provide a meaning to values of a single range, typically when the content type of the coverage is not image.

In the first case, the record implementing the Special Cell Value shall provide a value for each of the interdependent range elements, e.g. a value for each of the red, green, and blue bands of an RGB image. There isn't necessarily a special cell defined for each of the coverage cells (i.e. for each combination of red, green, and blue in the image) since the intent is to provide a meaning to some specific cells.

In the second case, the Special Cell Value only provides a name, definition for a single value of only one of the range elements. Each record implementing a Special Cell Value provides a value for only one of the range elements. For a given range, there is either no special cells (because there is no

predefined domain of value) typically when the range contains a measurement, or a special cell for each value of the range in order to fully document its domain of value.

In mixed coverage, the two types of special cells may occur depending on the interdependency of the ranges.

The properties of Coverage Content Information are listed below.

Identifier	Title / Description	Value Domain	Card
contentType	Content Type	Coverage Content Type	1
[DMF/Data]	Type of information represented by the cell value	<u>Content Type</u> <u>Codelist</u>	
range	Range	Range	0*
[DMF/Data]	Information on the range of the cell measurement value		
specialCell	Special Cell	Special Cell	0*
[DMF/Specific]	Cell playing a specific role (e.g. no data or cloud) in the coverage. When the content type of the coverage is a thematic Classification, each thematic class is represented by a special cell.	Values	

5.5.2.6 Coverage Result

See example of coverage results in Annex H.3.

The properties of Coverage Result are listed below.

Identifier	Title / Description	Value Domain	Card
format [DMF/Data+]	Format Format of the coverage result	<u>Format</u>) 1
geometry [DMF/Data+]	<u>Geometry</u> Type of geometry of a resulting vector coverage <i>Constraints:</i> • When the coverage has a vector geometry	<u>Vector</u> <u>Geometry</u> <u>Codelist</u>	01
gridRep [DMF/Data+]	Spatial Representation of the GridSpatial representation of a resulting georectified gridcoverageConstraints:• When the coverage is a georectified grid.	Grid Spatial Representation	01
content [DMF/Data+]	Content Description of the content of the resulting coverage	Coverage Content Information	1
file [DMF/Data+]	File Information about the data file containing the coverage result	Support File	1

5.5.2.7 CRS

The properties of CRS are listed below.

Identifier	Title / Description	Value Domain	Card
uri	URI of the CRS	<u>URI</u>	1
[DMF/Core]	Example : http://www.opengis.net/def/crs/EPSG/0/4326		
title	Human readable title of the reference system. This can only	<u>String</u>	01
[DMF/Data+]	be used with an Anchor implementation. Example : World Geodetic System 84		

5.5.2.8 Dimension

The properties of Dimension are listed below.

Identifier	Title / Description	Value Domain	Card
dimensionName [DMF/Data]	Dimension Name Name of the dimension	Dimension Name Codelist	1
dimensionSize [DMF/Data]	<u>Dimension Size</u> Size (number of elements) along the dimension axis	Integer	1
resolution [DMF/Data]	Resolution Degree of detail of the axis	<u>Distance</u>	01

5.5.2.9 Distance

The properties of Distance are listed below.

Identifier	Title / Description	Value Domain	Card
value	Distance Value	<u>Float</u>	1
[DMF/Core]	This is the effective distance value	6	
unit	Distance Unit	Unit of Measure Codelist	1
[DMF/Core]	This is an identifier of the distance unit	COUCHIST	

5.5.2.10 Extent

The properties of Extent are listed below.

Identifier	Title / Description	Value Domain	Card
description	Description to identify the extent	String or Anchor	01
	This is a description of the extent. In case it is		

Identifier	Title / Description	Value Domain	Card
[DMF/Core]	implemented as an anchor it can link to a register.		
temporalExtent	Temporal Extent This metadata element expresses the temporal	Temporal Extent	0*
[DMF/Core]	extent. Constraints: • One of temporalExtent, geogld, boundingBox, boundingPolygon or verticalExtent is mandatory		
boundingBox	Bounding Box	Geographic Box	0*
[DMF/Core]	This metadata element expresses the geographic extent as a bounding box.		
	Constraints: • One of temporalExtent, geogld, boundingBox, boundingPolygon or verticalExtent is mandatory	1	
geogId	Geographic Identifier	Identifier	0*
[DMF/Core]	This metadata element expresses the geographic extent as a geographic identifier.		
	Constraints: • One of temporalExtent, geogld, boundingBox, boundingPolygon or verticalExtent is mandatory	3	
boundingPolygon	Bounding Polygon	Polygon	01
[DMF/Core]	This metadata element expresses the geographic extent as a bounding polygon.	2	2
	Note : if several polygons are needed, then the Extent element (RSEXT) should be repeated.	/ G	
	Constraints: • One of temporalExtent, geogld, boundingBox, boundingPolygon or verticalExtent is mandatory	9/9	
verticalExtent	Vertical Extent	VerticalExtent	01
[DMF/Core]	The lowest and highest vertical extent contained in the dataset, according to WGS84 ellipsoid. It is expressed in metres.		
	Constraints:		
	 One of temporalExtent, geogld, boundingBox, boundingPolygon or verticalExtent is mandatory 		

5.5.2.11 Feature Catalogue Information

The properties of Feature Catalogue Information are listed below.

Identifier	Title / Description	Value Domain	Card
citation	Feature Catalogue Citation	<u>Citation</u>	1*
	Citation of the feature catalogue. The referenceDate is		

Identifier	Title / Description	Value Domain	Card
	mandatory.		
[DMF/Data]			
language	Feature Catalogue Language	Language	0*
[DMF/Data]	Language used in the feature catalogues	<u>Codelist</u>	
isoCompliance	ISO Compliance of the Feature Catalogue	<u>Boolean</u>	1
[DMF/Data]	Indication of whether or not the cited feature catalogue complies with ISO 19110	Default is false	
fcInclusion	Inclusion of the Feature Catalogues	<u>Boolean</u>	1
[DMF/Data]	Indication of whether or not the cited feature catalogues are included	Default is false	
featureTypes	Realised Feature Type	<u>String</u>	0*
[DMF/Data]	Feature Type from feature catalogues occurring in the data	1	

5.5.2.12 Format

The properties of Format are listed below.

Identifier	Title / Description	Value Domain	Card
citation [DMF/Core]	Format Citation This is the name and version of the format	Citation Default values are "To be determined" for title and version	1
decompression [DMF/Data]	<u>File Decompression Technique</u> These are the recommended algorithms or processes that can be applied to read or expand resources to which compression techniques have been applied	Free Text	01

5.5.2.13 Free Text

The properties of Free Text are listed below.

Identifier	Title / Description	Value Domain	Card
value [DMF/Core]	<u>Free Text Value</u> This is the nominal value of the free text metadata element. It is a simple String expressed in the Metadata Default Locale (See MDDLOC).	<u>String</u>	1
translation [DMF/Core]	Free Text Translation This is the translation of the nominal value in a locale.	<u>Translation</u>	0*

5.5.2.14 Geographic Box

Note: North/South and East/West coordinates should not be equal. If the data is a point or a line, please provide 4 different coordinates with at least an epsilon difference between them (e.g. 0.001).

The properties of Geographic Box are listed below.

Identifier	Title / Description	Value Domain	Card
west [DMF/Core]	Western Most Longitude This is the WGS84 western most longitude of the geographic object.	<u>Float</u> Default is -180	1
east [DMF/Core]	Eastern Most Longitude This is the WGS84 eastern most longitude of the geographic object.	<u>Float</u> Default is 180	1
south [DMF/Core]	Southern Most Latitude This is the WGS84 Southern most latitude of the geographic object.	<u>Float</u> Default is -90	1
north [DMF/Core]	Northern Most Latitude This is the WGS84 Northern most latitude of the geographic object.	<u>Float</u> Default is 90	1

5.5.2.15 GeometricObjects

The properties of GeometricObjects are listed below.

Identifier	Title / Description	Value Domain	Card
objectType [DMF/Data]	Type of the geometric object Type of the geometric object	Geometric Object Type Code	
objectCount [DMF/Data]	Count of the geometric objects Count of the geometric objects	Integer	01

5.5.2.16 Grid Spatial Representation

The properties of Grid Spatial Representation are listed below.

Identifier	Title / Description	Value Domain	Card
axisDimensionsProperties	Axis Dimension Properties	Dimension	1*
[DMF/Data]	Properties of each dimension axis		
cellGeom	Cell Geometry	Cell Geometry	1
[DMF/Data]	Identification of grid data as point or cell	<u>Codelist</u>	
gridLocation	Grid Location	GridLocation	01
[DMF/Data]	CornerPoints and associated crs of the grid spatial representation		

5.5.2.17 GridLocation

The properties of GridLocation are listed below.

Identifier	Title / Description	Value Domain	Card
cornerPoints	Corner Points	Point	12
[DMF/Data]	Earth location of the cells at opposite ends of grid coverage along two diagonals in the grid spatial dimensions, in the coordinate system defined by the Spatial Reference System and the grid coordinate. There are four corner points in a georectified grid; at least two corner points along one diagonal are required. The first corner point corresponds to the origin of the grid. The coordinates corresponds to the centre of the pixel.		
Ц 0 0 Ш	The grid coordinate of any node P is noted P.indice[i] along the axis number i (i goes from 1 to the number of axisDimension properties). P.indice[i] goes from 1 to axisDimensionProperties[i].dimensionSize. When the orientation of the geographic coordinate axis matches the orientation of the geographic coordinate axis matches the orientation of the grid axis, a single corner Point P1 can be expressed. The geographic coordinates of any node P follows this formula P.coordinate[i] = P1.coordinate[i] + axisDimensionProperties[i].resolution * (indice[i]-1). When the axis orientation does not match, 2 corner points are needed the formula becomes: P.coordinate[i] = (P1.coordinate[i] * (axisDimensionProperties[i].dimensionSize - indice[i]) + (indice[i]-1) * P2.coordinate[i]) / (axisDimensionProperties[i].dimensionSize-1)		
crs	CRS of the corner points	<u>URI</u>	1
[DMF/Data]	CRS of the corner points expressed as a URI. Example : http://www.opengis.net/def/crs/EPSG/0/4326	0	

5.5.2.18 Identifier

The properties of Identifier are listed below.

Identifier	Title / Description	Value Domain	Card
code	Code	String or Anchor	1
[DMF/Core]	Alphanumeric value identifying an instance either universally or within in the namespace		
namespace	Namespace	String or Anchor	01
[DMF/Core]	Namespace of the code		

5.5.2.19 Legal Constraint

The properties of Legal Constraint are listed below.

Identifier	Title / Description	Value Domain	Card
statement	Legal Constraint Statement	Free Text	0*

Identifier	Title / Description	Value Domain	Card
[DMF/Core]	This is a textual statement of the conditions resulting from the application of the legal constraints		
access [DMF/Common]	Access Restriction This element expresses a legal constraint that impacts the access conditions	Restriction Codelist	0*
use [DMF/Common]	Use Restriction This element expresses a legal constraint that impacts the conditions of use	Restriction Codelist	0*
other [DMF/Common]	Other Restriction This element expresses other applicable legal constraints	Free Text	0*

5.5.2.20 Locale

The properties of Locale are listed below. Note: The term 'locale' is used here in analogy with ISO 19115, even if there is no effective localisation (no mention of the country).

Identifier	Title / Description	Value Domain	Card
language [DMF/Core]	Locale Language Designation of the locale Language	<u>Language</u> <u>Codelist</u> Default is <u>eng</u>	1
encoding [DMF/Core]	Character Encoding Designation of the character set to be used to encode the textual value of the locale Constraints: • Fixed to utf8 for MDDLOC	<u>Character</u> Set <u>Codelist</u> Default is <u>utf8</u>	
identifier [DMF/Core]	Locale Identifier Identifier to be used to refer to the Locale in a Free Text. Constraints: • Mandatory when Locale is applied to MDTLOC	String	01

5.5.2.21 Maintenance Information

The properties of Maintenance Information are listed below.

Identifier	Title / Description	Value Domain		Card
maintenanceDate [DMF/Common]	Maintenance Date This is the scheduled revision date for resource.	<u>Date</u> DateTime	or	01
<pre>maintenanceFrequency [DMF/Common]</pre>	<u>Maintenance Frequency</u> This element provides information on the frequency with where changes and additions are made to the resource after the initial resource is completed.	Frequency Codelist Default unknown	is	1

Identifier	Title / Description	Value Domain	Card
maintenanceNote [DMF/Common]	Maintenance Note This element provides more information regarding specific requirements for maintaining the resource.	<u>Free Text</u>	01

5.5.2.22 Medium

The properties of Medium are listed below.

Identifier	Title / Description	Value Domain	Card
name	Name This is the name of the medium on which the resource can	<u>Medium Name</u> <u>Codelist</u>	1
[DMF/Data]	be received	$\sim A_{\rm c}$	
volume	Volume	Integer	01
[DMF/Data]	This is the number of items in the medium identified	12	

5.5.2.23 Online Location

The properties of Online Location are listed below.

Identifier	Title / Description	Value Domain	Card
location	Online Location URL	<u>URL</u>	1
[DMF/Core]	This is the effective location of the resource	16	
function	Online Location Function	Online Function	01
[DMF/Common]	This defines the function performed by the online resource	<u>Codelist</u>	

5.5.2.24 Party

The properties of Party are listed below where at least one of the orgName, name or position element should be supplied.

Identifier	Title / Description	Value Domain	Card
orgName	Organization Name of the Party	Free Text	01
[DMF/Core]	This is the organization name of the party.		
name	Party Name	<u>String</u>	01
[DMF/Core]	This is the name of the individual representing the party.		
position	Party Position	Free Text	01
[DMF/Core]	This is the position of the individual representing the party.		

Identifier	Title / Description	Value Domain	Card
address	Party Address	<u>String</u>	0*
[DMF/Common]	This is the postal address line for the location of the party		
postalCode	Party Postal Code	<u>String</u>	01
[DMF/Common]	This is the ZIP or other postal code of the party location		
administrativeArea	Party state, province	<u>String</u>	01
[DMF/Common]	This is the state or province of the party location		
city	Party City	String	01
[DMF/Common]	This is the city of the party location		
country	Party Country	<u>String</u>	01
[DMF/Core]	This is the country of the party location	1	
phone	Party Phone Number	String	0*
[DMF/Common]	This is a phone number to be used in order to contact a representative of the party.	$\setminus 0$	
fax	Party Fax Number	String	0*
[DMF/Common]	This is a facsimile number to be used in order to contact a representative of the party.		
email	Party E-mail	String	0*
[DMF/Common]	This is an e-mail to be used in order to contact a representative of the party.		2

5.5.2.25 Patch

The properties of Patch are listed below.

Identifier	Title / Description	Value Domain	Card
point	Point	Point	3*
[DMF/Core]	 These are the points describing the polygon. They are ordered. The last point is different from the first point. <i>Constraints:</i> Points should be 2-dimensional coordinates. 		

5.5.2.26 Point

The properties of Point are listed below.

Identifier	Title / Description	Value Domain	Card
coordinate	Coordinates of the point	<u>Real</u>	2*
[DMF/Data]	This metadata expresses the coordinates of the point. The dimension of the coordinates depends on the reference system used.		

5.5.2.27 Polygon

A polygon is composed of one exterior patch (GM_Surface accordingly to ISO 19107).

The properties of Polygon are listed below.

Identifier	Title / Description	Value Domain	Card
exterior	Exterior Patch	Patch	1
[DMF/Core]	Exterior patch describing the surface.		
crs	CRS	URI	1
[DMF/Core]	CRS of the polygon expressed as a URI.	The	

5.5.2.28 Process Step

The properties of Process Step are listed below.

Identifier	Title / Description	Value Domain	Card
description [DMF/Common]	Description of the Process Step This is a general description of the process step explaining what has been processed.	Free Text	1
rationale [DMF/Common]	Rationale of the Process Step This element explains why this process step has been performed	Free Text	01
date [DMF/Common]	Date and Time of the Process Step This element describes when the step has been processed	<u>DateTime</u>	01
processor [DMF/Common]	Process Step Party This element describes the Party who has processed the step.	Responsible Party	0*

5.5.2.29 Quantitative Result

The properties of Quantitative Result are listed below.

Identifier	Title / Description	Value Domain	Card
unit [DMF/Data]	<u>Unit of Measure</u> Value unit for reporting a data quality result	Unit of Measure Codelist use the code "unity" when no units are applicable	1
result [DMF/Data]	Result This is the result of the quality evaluation. The result is expressed either as a Date, DateTime, Float, Integer, Boolean, Support File or Citation. Note: In case it is expressed as a Citation the referenceDate is mandatory.	<u>Date</u> , <u>DateTime</u> , <u>Float</u> , <u>Integer</u> , <u>Boolean</u> , <u>Support File</u> , <u>Citation</u> or <u>Record</u>	1

5.5.2.30 Range

The properties of Range are listed below.

Identifier	Title / Description	Value Domain	Card
identifier [DMF/Data]	Identifier Number that uniquely identifies instances of bands of wavelengths on which a sensor operates	String	1
type [DMF/Data]	<u>Type</u> Description of the type of a cell measurement value	Type Codelist	1
descriptor [DMF/Data]	Descriptor Description of the range of a cell measurement value	Free Text	01
maxValue [DMF/Data]	Maximum Value Longest wavelength that the sensor is capable of collecting within a designated band	<u>Float</u>	01
minValue [DMF/Data]	Minimum Value Shortest wavelength that the sensor is capable of collecting within a designated band	Float	01
units [DMF/Data]	Units Units in which sensor wavelengths are expressed Constraints: It is mandatory when maxValue or minValue are provided. The codelist value shall correspond to a unit of length	Unit of Measure Codelist	01
bitsPerValue [DMF/Data]	Bits Per Value Maximum number of significant bits in the uncompressed representation for the value in each band of each pixel	Integer	01

5.5.2.31 Record

The properties of Record are listed below.

Identifier	Title / Description	Value Domain	Card
property	A Record is a mean to express value according to a	RecordProperty	1*
[DMF/Specific]	complex structure from various type. Each part of record is stored in a "property" element.		

5.5.2.32 RecordProperty

The properties of RecordProperty are listed below.

Identifier	Title / Description	Value Domain	Card
name	Name of the property	<u>String</u>	1

Identifier	Title / Description	Value Domain	Card
[DMF/Specific]			
value [DMF/Specific]		Depending on the type of the property, see 6.2.4.4	1

5.5.2.33 Reference Date

The properties of Reference Date are listed below.

Identifier	Title / Description	Value Domain	Card
date [DMF/Core]	Date Reference date Default date is "9999". It does means the date has to be determined	Date or DateTime Default is 9999	1
dateType [DMF/Core]	<u>Type of Reference Date</u> Event used for reference date	Date Type CodelistDefaultispublication	1

5.5.2.34 Regulated Quality Report

Warning: Minimum one kind of result and maximum two kinds of results: a conformance result and a quantitative or coverage or descriptive result

The properties of Regulated Quality Report are listed below.

Identifier	Title / Description	Value Domain	Card
identifier [DMF/Common]	<u>Measure Identifier</u> This is the key identifier of the reported quality measure. Each measure identifier can be seen as a specific quality element.	<u>Identifier</u>	1
method [DMF/Common]	Description of the Evaluation Method Details about the method used for performing the evaluation.	Free Text	01
cnfResult [DMF/Common]	Conformance Result The result of the evaluation is reported as a conformance statement.	Conformance Result	01
qtyResult [DMF/Data]	Quantitative Result The result of the evaluation is reported as quantitative.	<u>Quantitative</u> <u>Result</u>	01
descResult [DMF/Data]	Descriptive Result The result of the evaluation is reported as a descriptive information	String, Free Text or Anchor	01
covResult	<u>Coverage Result</u> The result of the quality evaluation is provided as a	Coverage Result	01

Identifier	Title / Description	Value Domain	Card
	coverage.		
[DMF/Data+]			

5.5.2.35 Releasability

The properties of Releasability are listed below.

Identifier	Title / Description	Value Domain	Card
addressee [DMF/NATO]	Releasability Addressee This element establishes a body to which the resource can be released	ReleasabilityCodelist,NATOBodyCodelistStringThe String value is expectedto be a 3-character countrycodes from STANAG 1059when available.	0*
statement [DMF/NATO]	Releasability Statement This element lists the nations or organizations which may or should have direct access to the resource presumably via GeoWeb services. Default value for this element should be set by the implementer's security policy.	Free Text	1
statementExtension [DMF/NATO]	Releasability Statement ExtensionThiselementprovidescomplementary information related tothe Releasability Statement.	Free Text	01

5.5.2.36 Responsible Party

The properties of Responsible Party are listed below.

Identifier	Title / Description	Value Domain	Card
party [DMF/Core]	Description of the Party This is the description of the party.	Party	1
role [DMF/Core]	Role of the Party This is the role played by the party	Role Codelist	1

5.5.2.37 Security Constraint

The properties of Security Constraint are listed below.

Identifier	Title / Description	Value Domain	Card
level	Classification Level	Classification Level Codelist	1

Identifier	Title / Description	Value Domain	Card
[DMF/Core]	 This is the security classification level of the resource or metadata. Constraints: This metadata element applies only if a classification level has been established for the resource. 	Default is <u>unclassified</u>	
system	Classification System	NATO Body Codelist or String	01
[DMF/Core]	 This is the classification system related to the classification level. The classification system is expressed as a code of the corresponding country or NATO Body. <i>Constraints:</i> This metadata element is mandated in a context of international exchange. 	The String value is expected to be a 3-character country code from STANAG 1059 when available.	
note	Security Note	Free Text	01
[DMF/Common]	This is an explanation of the application of the security constraints or other restrictions and prerequisites for obtaining and using the resource or metadata		
handling	Handling Description	Free Text	01
[DMF/Common]	This is additional information about the restrictions on handling the resource or metadata. Note: one typical example is "limdis" ("limited distribution", used by MGCP)		17.1.5
limitation [DMF/Common]	Limitation Additional information about the limitations applicable for security reasons	Free Text	0*

5.5.2.38 Service Coupling

The properties of Service Coupling are listed below.

Identifier	Title / Description	Value Domain	Card
operationName	Operation Name Name of the operation	<u>String</u>	1
[DMF/Services]			
identifier	Identifier	<u>String</u>	1
[DMF/Services]	Identifier of the tighly coupled dataset		
scope	Scope	Identifier	01
[DMF/Services]	Scope of the coupling (e.g. name of the WMS Coverage in which the coupled data are provided when a GetMap operation is called)		
	Constraints: Anchor complex type is not allowed for		

Identifier	Title / Description	Value Domain	Card
	scope.code and scope.namespace which are necessarily implemented as String		

5.5.2.39 Service Operation

The properties of Service Operation are listed below.

Identifier	Title / Description	Value Domain	Card
opName [DMF/Services]	Name of the service operation Name of the operation	<u>String</u> Default is unknown	1
platform [DMF/Services]	Platform of the service operation Distributed computing Platform	Distributed Computing Platform Codelist Default is <u>WebServices</u>	1*
connectPoint [DMF/Services]	Connect point Handle for accessing the service interface	Online Location Default value: one instance of RSONLLC	1*

5.5.2.40 Source

The properties of Source are listed below.

Identifier	Title / Description	Value Domain	Card
description [DMF/Data]	Description of the SourceThis is a general description of the source data. When a full source citation is not provided, this metadata element will typically contain a combination of series – sheet name – edition – edition date of the source data, enabling a loose reference to the source.Constraints:• Mandatory when an extent is not provided.	Free Text	01
extent [DMF/Data]	Extent of the Source This is the spatial extent covered by the source within the current set of data. <i>Constraints:</i> • <i>Mandatory when a description is not provided.</i>	Extent	0*
equivalentScale [DMF/Data]	Equivalent Scale for the Source The equivalent scale is expressed as an integer value expressing the scale denominator.	Integer	01
distance [DMF/Data+]	<u>Distance of the Source</u> Ground sample distances of the source (typically for gridded data and imagery-derived products). A resolution distance shall be expressed as a distance.	<u>Distance</u>	01
citation	Citation of the Source	Citation	01

Identifier	Title / Description	Value Domain	Card
[DMF/Data]	Reference to the source data. The identifier or title of the citation is typically a combination of series – sheet name – edition – edition date of the source, enabling a loose reference to the source. The referenceDate is mandatory.		

5.5.2.41 Special Cell Values

The properties of Special Cell Values are listed below.

Identifier	Title / Description	Value Domain	Card
name	Name of the Special Cell	<u>String</u>	1
[DMF/Specific]	Name identifying the special cell	$\langle O_{J} \rangle$	
definition	Definition of the Special Cell	Free Text	1
[DMF/Specific]	Full description of the specific meaning or intended use of the special cell	12	
cellValue	Cell Value	Record	1*
[DMF/Specific]	Values of the attributes of the cell.		

5.5.2.42 Support File

The properties of Support File are listed below.

Identifier	Title / Description	Value Domain	Card
name [DMF/Common]	Name of the File This is the name of the file.	<u>String</u> , <u>URI</u> or <u>Anchor</u>	
description [DMF/Common]	Description of the File This is the description of the file.	Free Text	1

5.5.2.43 Temporal Extent

The properties of Temporal Extent are listed below.

Identifier	Title / Description	Value Domain		Card
start [DMF/Core]	Start Point of the Temporal Extent This metadata element expresses the start point of the temporal extent.	<u>Date</u> DateTime	or	1
end [DMF/Core]	End Point of the Temporal Extent This metadata element expresses the end point of the temporal extent. When it is not set, the temporal extent is expressed as a single instant defined by the start point.	<u>Date</u> DateTime	or	01

5.5.2.44 Translation

The properties of Translation are listed below.

Identifier	Title / Description	Value Domain	Card
translatedText		<u>String</u>	1
[DMF/Core]	This is the translation of the nominal value.		
localeId	Locale	<u>String</u>	1
[DMF/Core]	This is the identifier of locale in which the nominal value is translated		
	Constraints: • This attribute should be implemented by reference, using the identifier of the Locale.		

5.5.2.45 Unspecified Quality Report

Warning: Minimum one kind of result and maximum two kinds of results: a conformance result and a quantitative or coverage or descriptive result

The properties of Unspecified Quality Report are listed below. See annex H for examples of quality reports.

Identifier	Title / Description	Value Domain	Card
qualityElement	Quality Element	Quality element Codelist	1
[DMF/Common]	This is the type of quality element evaluated. The appropriate value depends on the quality criteria concerned by the quality measure.	Default is DQ_ConceptualConsistency	
measureName	Measure Name	Free Text	01
[DMF/Common]	This is the name of the measure applied.	PARUM 9	
measureDescription	Measure Description	Free Text	01
[DMF/Common]	This is the description of the measure applied.		
method	Description of the Evaluation Method	Free Text	01
[DMF/Common]	Details about the method used for performing the evaluation.		
cnfResult	Conformance Result	Conformance Result	01
[DMF/Common]	The result of the evaluation is reported as a conformance statement.		
qtyResult	Quantitative Result	Quantitative Result	01
[DMF/Data]	The result of the evaluation is reported is quantitative.		
descResult	<u>Descriptive Result</u> The result of the evaluation is	String, Free Text or Anchor	01

Identifier	Title / Description	Value Domain	Card
[DMF/Data]	reported as a descriptive information		
covResult [DMF/Data+]	Coverage Result The result of the quality evaluation is provided as a coverage.	Coverage Result	01

5.5.2.46 Usage

One example of usage could be the mention of the appropriate font to display the nation language elements.

In this case, the name element should be fixed to: font-<*Name of the font*>. The limitation element would be a way to provide a url to get this font.

As an example for the Latin alphabet the Vera font can be used:

Name: font-Vera

Limitation: The Vera font is under an Open source license and is available here: http://ftp.gnome.org/pub/GNOME/sources/ttf-bitstream-vera/1.10/ttf-bitstream-vera-1.10.tar.gz

The properties of Usage are listed below.

Identifier	Title / Description	Value Domain	Card
name	Resource Specific Usage	Free Text	1
[DMF/Common]	This metadata element expresses a brief description of the resource usage.		
limitation	User Determined Limitation	Free Text	01
[DMF/Common]	This metadata element identifies applications, determined by the user, for which the resource is not suitable.	RRARUM	
userContact	User Contact Information	Responsible Party	1
[DMF/Common]	Identification of and means of communicating with person(s) and organization(s) using the resource(s)	party.role defaulted to "user" and party.orgName defaulted to "undefined".	

5.5.2.47 VerticalExtent

The properties of VerticalExtent are listed below.

Identifier	Title / Description	Value Domain	Card
minz	Resource Minimum Z value	Integer	1
[DMF/Core]	This metadata element expresses the minimum vertical value contained in the dataset. It is expressed in meters. The vertical datum is the WGS84 ellipsoid .		
maxz	Resource Maximum Z value	Integer	1

Identifier	Title / Description	Value Domain	Card
[DMF/Core]	This metadata element expresses the maximum vertical value contained in the dataset. It is expressed in meters. The vertical datum is the WGS84 ellipsoid.		

5.6 Vocabularies

5.6.1.1 Boolean

The value domain of Boolean is defined in the following table.

#	Code	English Name	Definition
1	false	False	Value indicating that the relation of a proposition to truth is false.
2	true	True	Value indicating that the relation of a proposition to truth is true.

5.6.1.2 Cell Geometry Codelist

The value domain of Cell Geometry Codelist is defined in the following table.

#	Code	English Name	Definition
1	point	Point Geometry	Each cell represents a point.
2	area	Area Geometry	Each cell represents an area.

5.6.1.3 Character Set Codelist

The value domain of Character Set Codelist is defined in the following table.

#	Code	English Name	Definition		
1	ucs2	2 byte fixed UCS	16-bit fixed size Universal Character Set, based on ISO/IEC 10646		
2	ucs4	4 byte fixed UCS	32-bit fixed size Universal Character Set, based on ISO/IEC 10646		
3	utf7	UCS Transformation Format – 7 bits	7-bit variable size UCS Transfer Format, based on ISO/IEC 10646		
4	utf8	UCS Transformation Format – 8 bits	Character Set defined by IETF RFC 3629		
5	utf16	UCS Transformation Format – 16 bits	16-bit variable size UCS Transfer Format, based on ISO/IEC 10646		
6	8859part1	ISO/IEC 8859-1	Information technology – 8-bit single-byte coded graphic character sets – Part 1: Latin alphabet No. 1		
7	8859part2	ISO/IEC 8859-2	Information technology – 8-bit single-byte coded graphic character sets – Part 2: Latin alphabet No. 2		
8	8859part3	ISO/IEC 8859-3	Information technology - 8-bit single-byte coded graphic		

#	Code	English Name	Definition
			character sets – Part 3: Latin alphabet No. 3
9	8859part4	ISO/IEC 8859-4	Information technology – 8-bit single-byte coded graphic character sets – Part 4: Latin alphabet No. 4
10	8859part5	ISO/IEC 8859-5	Information technology – 8-bit single-byte coded graphic character sets – Part 5: Latin/Cyrillic alphabet
11	8859part6	ISO/IEC 8859-6	Information technology – 8-bit single-byte coded graphic character sets – Part 6: Latin/Arabic alphabet
12	8859part7	ISO/IEC 8859-7	Information technology – 8-bit single-byte coded graphic character sets – Part 7: Latin/Greek alphabet
13	8859part8	ISO/IEC 8859-8	Information technology – 8-bit single-byte coded graphic character sets – Part 8: Latin/Hebrew alphabet
14	8859part9	ISO/IEC 8859-9	Information technology – 8-bit single-byte coded graphic character sets – Part 9: Latin alphabet No. 5
15	8859part10	ISO/IEC 8859-10	Information technology – 8-bit single-byte coded graphic character sets – Part 10: Latin alphabet No. 6
16	8859part11	ISO/IEC 8859-11	Information technology – 8-bit single-byte coded graphic character sets – Part 11: Latin/Thai alphabet
17	8859part13	ISO/IEC 8859-13	Information technology – 8-bit single-byte coded graphic character sets – Part 13: Latin alphabet No. 7
18	8859part14	ISO/IEC 8859-14	Information technology – 8-bit single-byte coded graphic character sets – Part 14: Latin alphabet No. 8 (Celtic)
19	8859part15	ISO/IEC 8859-15	Information technology – 8-bit single-byte coded graphic character sets – Part 15: Latin alphabet No. 9
20	8859part16	ISO/IEC 8859-16	Information technology – 8-bit single-byte coded graphic character sets – Part 15: Part 16: Latin alphabet No. 10
21	jis	JIS	Japanese code set used for electronic transmission
22	shiftJIS	Shift JIS	Japanese code set used on MS-DOS based machines
23	eucJP	EUC JAPAN	Japanese code set used on UNIX based machines
24	usAscii	US ASCII	United states ASCII code set (ISO 646 US)
25	ebcdic	EBCDIC	IBM mainframe code set
26	eucKR	EUC KOREA	Korean code set
27	big5	BIG5	Traditional Chinese code set used in Taiwan, Hong Kong of China and other areas
28	GB2312	GB2312	Simplified Chinese code set

5.6.1.4 Classification Level Codelist

The value domain of Classification Level Codelist is defined in the following table.

#	Code	English Name	Definition
1	unclassified	Unclassified	Available for general disclosure

#	Code	English Name	Definition
2	restricted	Restricted	Not for general disclosure
3	confidential	Confidential	Available for someone who can be entrusted with information
4	secret	Secret	Kept or meant to be kept private, unknown, or hidden from all but a select group of people
5	topSecret	TopSecret	Of the highest secrecy

5.6.1.5 Coupling Type Codelist

The value domain of Coupling Type Codelist is defined in the following table.

#	Code	English Name	Definition
1	loose	Loose	service instance is loosely coupled with a data instance. This means that the service operates on unspecified datasets, i.e. no Resource Operated by the Service (SROPRS) can be described
2	mixed	Mixed	service instance is mixed coupled with a data instance, i.e. Resource Operated by the Service (SROPRS) describes the associated data instance and additionally the service instance might work with other external data instances
3	tight	Tight	service instance is tightly coupled with a data instance. This means that the service operates on specific datasets that are detailed in the metadata, i.e. Resource Operated by the Service (SROPRS) MUST be described

5.6.1.6 Coverage Content Type Codelist

The value domain of Coverage Content Type Codelist is defined in the following table.

#	Code	English Name	Definition
1	image	image	meaningful numerical representation of a physical parameter that is not the actual value of the physical parameter
2	thematicClassification	thematic classification	code value with no quantitative meaning, used to represent a physical quantity
3	physicalMeasurement	physical measurement	value in physical units of the quantity being measured
4	mixed	mixed	mixed content type

5.6.1.7 Data Level Codelist

The value domain of Data Level Codelist is defined in the following table.

#	Code	English Name	Definition
1	L0	Data Level 0	Level 0 of Geospatial Information as defined in MC 0296/2
2	L1	Data Level 1	Level 1 of Geospatial Information as defined in MC 0296/2

#	Code	English Name	Definition
3	L2	Data Level 2	Level 2 of Geospatial Information as defined in MC 0296/2
4	L3	Data Level 3	Level 3 of Geospatial Information as defined in MC 0296/2
5	L4	Data Level 4	Level 4 of Geospatial Information as defined in MC 0296/2
6	L5	Data Level 5	Level 5 of Geospatial Information as defined in MC 0296/2

5.6.1.8 Date Type Codelist

The value domain of Date Type Codelist is defined in the following table.

#	Code	English Name	Definition
1	creation	Creation	Date identifies when the resource was brought into existence
2	revision	Revision	Date identifies when the resource was examined or re- examined and improved or amended
3	publication	Publication	Date identifies when the resource was issued

5.6.1.9 Dimension Name Codelist

The value domain of Dimension Name Codelist is defined in the following table.

#	Code	English Name	Definition
1	row	Row	ordinate (y) axis
2	column	Column	abscissa (x) axis
3	vertical	Vertical	vertical (z) axis
4	track	Track	along the direction of motion of the scan point
5	crossTrack	CrossTrack	perpendicular to the direction of motion of the scan point
6	line	Line	scan line of a sensor
7	sample	Sample	element along a scan line
8	time	Time	duration

5.6.1.10 Distributed Computing Platform Codelist

The value domain of Distributed Computing Platform Codelist is defined in the following table.

#	Code	English Name	Definition
1	XML	XML	The Extensible Markup Language (XML) is a markup language that defines a set of rules for encoding documents in a format that is both human-readable and machine-readable.
2	CORBA	Corba	The Common Object Request Broker Architecture (CORBA) is a standard defined by the Object Management Group (OMG) that enables software components written in multiple computer languages and

#	Code	English Name	Definition
			running on multiple computers to work together (i.e., it supports multiple platforms).
3	JAVA	Java	Java is a set of several computer software products and specifications that together provide a system for developing application software and deploying it in a cross-platform computing environment.
4	СОМ	СОМ	The Component Object Model (COM) is a binary-interface standard for software componentry. It is used to enable interprocess communication and dynamic object creation in a large range of programming languages.
5	SQL	SQL	Structured Query Language (SQL) is a special-purpose programming language designed for managing data held in a relational database management systems (RDBMS).
6	WebServices	Web services	A web service is a method of communication between two electronic devices over the World Wide Web.

5.6.1.11 Frequency Codelist

The value domain of Frequency Codelist is defined in the following table.

#	Code	English Name	Definition
1	continual	Continual	Data is repeatedly and frequently updated
2	daily	Daily	Data is updated each day
3	weekly	Weekly	Data is updated on a weekly basis
4	fortnightly	Fortnightly	Data is updated every two weeks
5	monthly	Monthly	Data is updated each month
6	quarterly	Quarterly	Data is updated every three months
7	biannually	Biannually	Data is updated twice each year
8	annually	Annually	Data is updated every year
9	asNeeded	As needed	Data is updated as deemed necessary
10	irregular	Irregular	Data is updated in intervals that are uneven in duration
11	notPlanned	Not planned	There are no plans to update the data
12	unknown	Unknown	Frequency of maintenance for the data is not known

5.6.1.12 Geometric Object Type Code

The value domain of Geometric Object Type Code is defined in the following table.

#	Code	English Name	Definition
1	complex	Complex	A set of geometric primitives such that their boundaries can be represented as a union of other primitives.

#	Code	English Name	Definition
2	composite	Composite	A connected set of curves, solids and/or surfaces.
3	curve	Curve	A bounded, 1-dimensional geometric primitive, representing the continuous image of a line.
4	point	Point	A zero-dimensional geometric primitive, representing a position but not having an extent.
5	solid	Solid	A bounded, connected 3-dimensional geometric primitive, representing the continuous image of a region of space.
6	surface	Surface	A bounded, connected 2-dimensional geometric primitive, representing the continuous image of a region of a plane.

5.6.1.13 Georeferencing Level Codelist

The value domain of Georeferencing Level Codelist is defined in the following table.

#	Code	English Name	Definition
1	ungeoreferenced	Ungeoreferenced	No geographic location information is supplied. Examples: sketch
2	georeferenceable	Georeferenceable	Available with external geographic location information. Examples: raw image with auxiliary data like control points and/or sensor parameters
3	georeferenced	Georeferenced	Processed to include geographic location information. Examples: GeoTIFF image, terrain elevation model, vector database in WGS84
4	orthorectified	Orthorectified	Georeferenced and corrected for positional displacement with respect to the surface of the earth using a Digital Terrain Model. Examples: orthophoto
5	trueOrthorectified	True orthorectified	Orthorectified and corrected for positional displacement with respect to the geometric properties of the features, generally using a Digital Surface Model. Examples: an ortho image where pixels corresponding to bridges or buildings have been corrected to take into account the difference of elevation with the ground

5.6.1.14 Geospatial Information Type Codelist

The value domain of Geospatial Information Type Codelist is defined in the following table.

#	Code	English Name	Definition
1	mapSheet	Map Sheet	Interpreted graphical abstraction of the geometric and semantic situation for a particular often rectangular part of the Earth's surface using a symbolic signature defined in a legend with marginalia being part of the map. Examples: scanned topographic map, rendered feature data as a topographic or thematic map
2	mapCoverage	Map Coverage	Interpreted graphical abstraction of the geometric and semantic situation for a particular often rectangular part of the Earth's

#	Code	English Name	Definition
			surface using a symbolic signature defined in a legend where marginalia have been cropped from the map to build a seamless mosaic of map sheets without the marginalia. Examples: scanned and Georeferenced topographic maps building a mosaic of more than one sheet
3	elevationModel	Elevation Model	Mathematical representation of heights of the terrain above or below a reference surface. Examples: TIN, DTED or LIDAR measurements
4	imageMap	Image Map	Overlay of annotations and rendered features in a specific transparent symbology to Orthorectified imagery
5	gazetteer	Gazetteer	geographical directory of information about places and place names
6	rawlmage	Raw Image	Matrix of pixel values as they are delivered as raw data from a sensor
7	imageCoverage	Image Coverage	Georectified image files seamlessly covering an area of interest
8	vector2D	Vector 2D	Structured data representing geospatial features. The geometrical aspect of the features is represented using point, line, or area geometric primitives which do not provide a full 3D representation of the real world (e.g., buildings may be represented by an area geometric primitive, possibly with vertices having 2 or 3 spatial coordinates, corresponding to the border of their rooves).
9	vector3D	Vector 3D	Structured data representing geospatial features. The geometrical aspect of the features is represented using point, line, area and solid geometric primitives providing a 3D representation of the real world (e.g., buildings may be represented by set of primitives and typically solids, describing their shape in more or less detail).

5.6.1.15 Keyword Type Codelist

The value domain of Keyword Type Codelist is defined in the following table.

#	Code	English Name	Definition
1	discipline	Discipline	keyword identifies a branch of instruction or specialized learning
2	place	Place	keyword identifies a location
3	stratum	Stratum	keyword identifies the layer(s) of any deposited substance
4	temporal	Temporal	keyword identifies a time period related to the dataset
5	theme	Theme	keyword identifies a particular subject or topic

5.6.1.16 Language Codelist

The value domain of the Language Codelist is limited to the Bibliographic form of the official languages listed in ISO 639-2, amended for NATO use. The following table provides a list of codes for the common official languages of the NATO countries.

#	Code	English Name	Definition
1	afr	Afrikaans	Afrikaans is an official language of South Africa
2	alb	Albanian	The dominant and official language of Albania.
3	bul	Bulgarian	Bulgarian is the official language of Bulgaria.
4	cze	Czech	Czech is an official language in Czech Republic.
5	dan	Danish	Danish is the official language of Denmark
6	dut	Dutch (Flemish)	Dutch is the official language of Netherlands. It is also an official language in Belgium.
7	eng	English	English is the de facto official language in United Kingdom. It is also an official language in Canada, Australia, New Zealand, South Africa and NATO. It is the official language of at least 28 states in United States where it is the de facto language of American government and the sole language spoken at home by 80% of the Americans age five and older.
8	est	Estonian	Estonian is the official language in Estonia.
9	fre	French	French is the official Language in France. It is also an official language in Canada, Belgium, Luxembourg and NATO.
10	ger	German	German is the official language of Germany. It is also an official language in Belgium and Luxembourg.
11	gre	Greek	Greek is the official language in Greece. English name for code "gre" provided in some versions of ISO 639-2 register is not correct. Be aware to use the names provided in this table
12	hrv	Croatian	Croatian is the official language in Croatia.
13	hun	Hungarian	Hungarian is the official language in Hungary.
14	ice	Icelandic	Icelandic is the de facto official language in Iceland.
15	ita	Italian	Italian is the de facto official language in Italy.
16	lav	Latvian	Latvian is the official language in Latvia.
17	lit	Lithuanian	Lithuanian is the official language in Lithuania.
18	ltz	Luxembourgish (Letzeburgesch)	Luxembourgish is the de jure official language in Luxembourg.
19	nor	Norwegian	Norwegian is the official language in Norway.
20	pol	Polish	Polish is the official language in Poland.
21	por	Portuguese	Portuguese is the official language in Portugal.
22	rar	Rarotongan, Cook Islands Maori	Rarotongan, Cook Islands Maori is an official language of New Zealand.
23	rum	Romanian (Moldavian/Moldo van)	Romanian is the official language at the national level (other official languages, such as Hungarian or German are official at a local level) in Romania.
24	slo	Slovak	Slovak is the official language in Slovakia.

#	Code	English Name	Definition			
25	slv	Slovenian	Slovenian is the official language in Slovenia (Italian and Hungaria are also official languages in the residential areas of the Italian and Hungarian national community).			
26	sot	Southern Sotho	Southern Sotho is an official language of South Africa.			
27	spa	Spanish (Castillan)	Spanish is the national official language in Spain (other official languages exist at local level).			
28	SSW	Swati/Swazi	Swati is an official language of South Africa.			
29	swe	Swedish	Swedish is the national official language in Sweden. It is also an official language in Finland.			
30	tsn	Tswana	Tswana is an official language of South Africa.			
31	tso	Tsonga	Tsonga is an official language of South Africa.			
32	tur	Turkish	Turkish is the national official language in Turkey.			
33	ven	Venda	Venda is an official language of South Africa.			
34	xho	Xhosa	Xhosa is an official language of South Africa			
35	zul	Zulu	Zulu is an official language of South Africa			

5.6.1.17 Medium Name Codelist

The value domain of Medium Name Codelist is defined in the following table. Some elements are considered as out of technology and should not be used any more.

#	Code	English Name	Definition
1	cdRom	CD Rom	read-only optical disk
2	dvd	DVD	digital versatile disk
3	dvdRom	DVD Rom	digital versatile disk, read only
4	3halfInchFloppy	3 Half Inch Floppy (obsolete)	3,5 inch magnetic disk
5	5quarterInchFloppy	5 Quarter Inch Floppy (obsolete)	5,25 inch magnetic disk
6	7trackTape	7 Track Tape (obsolete)	7 track magnetic tape
7	9trackTape	9 Track Tape (obsolete)	9 track magnetic tape
8	3480Cartridge	3480 Cartridge (obsolete)	3480 cartridge tape drive
9	3490Cartridge	3490 Cartridge (obsolete)	3490 cartridge tape drive
10	3580Cartridge	3580 Cartridge (obsolete)	3580 cartridge tape drive
11	4mmCartridgeTape	4 mm Cartridge Tape (obsolete)	4 millimetre magnetic tape

#	Code	English Name	Definition
12	8mmCartridgeTape	8 mm Cartridge Tape (obsolete)	8 millimetre magnetic tape
13	1quarterInchCartridgeTape	1 Quarter Inch Cartridge Tape (obsolete)	0,25 inch magnetic tape
14	digitalLinearTape	Digital Linear Tape (obsolete)	half inch cartridge streaming tape drive
15	onLine	On Line	direct computer linkage
16	satellite	Satellite	linkage through a satellite communication system
17	telephoneLink	Telephone Link	communication through a telephone network
18	hardcopy	Hardcopy	pamphlet or leaflet giving descriptive information
19	rdxRds	RDX Removable Disk Storage	Combines the Disk and Tape
20	bluRay	BD Blu-ray disc	Digital Optical Disc Data Storage-High-density optical disc (single layer-dual layer)
21	lto	LTO Linear Tape Open	magnetic tape data storage (LTO-1 100 GB,LTO-2 200 GB, LTO-3 400 GB, LTO-4 800 GB, LTO-5 1500 GB, LTO-6 2500 GB)
22	hardDrive	HDD Hard Disk Drive	data storage device, SATA, SAS,USB
23	flashDrive	SSd Solid-state drive	flash drives

5.6.1.18 NATO Body Codelist

The value domain of NATO Body Codelist is defined in the following table.

#	Code	English Name	Definition
1	nato	NATO	North Atlantic Treaty Organization - alliance of countries from Europe and North America for defence and security
2	eu	EU	European Union
3	eufor	EUFOR	European Union Force
4	isaf	ISAF	International Security Assistance Force
5	kfor	KFOR	Kosovo Force
6	pfp	PfP	Partnership for Peace - programme of practical bilateral cooperation between individual Partner countries and NATO
7	md	Mediterranean Dialogue	Cooperation between NATO and Mediterranean Dialogue countries to build confidence through cooperation in security-related issues
8	ici	Istanbul Cooperation	Bilateral security cooperation of countries of the broader Middle

#	Code	English Name	Definition
		Initiative	East region with NATO

5.6.1.19 Online Function Codelist

The value domain of the Online Function Codelist is defined in the following table.

#	Code	English Name	Definition
1	download Download		Online instructions for transferring data from one storage device or system to another.
2	information Information		Online information about the resource
3	3 offlineAccess Offline Access		Online instructions for requesting the resource from the provider
4	order	Order	Online order process for obtaining the resource
5	search	Search	Online search interface for seeking out information about the resource

5.6.1.20 Quality element Codelist

The value domain of Quality element Codelist is defined in the following table.

#	Code	English Name	Definition
1	DQ_CompletenessCommission	Commission	excess data present in the dataset
2	DQ_CompletenessOmission	Omission	data absent from the dataset
3	DQ_ConceptualConsistency	Conceptual Consistency	adherence to rules of the conceptual schema
4	DQ_DomainConsistency	Domain Consistency	adherence of values to the value domains
5	DQ_FormatConsistency	Format Consistency	degree to which data is stored in accordance with the physical structure of the dataset
6	DQ_TopologicalConsistency	Topological Consistency	correctness of the explicitly encoded topological characteristics of the dataset
7	DQ_AbsoluteExternalPositionalAccuracy	Absolute External Positional Accuracy	closeness of reported coordinate values to values accepted as or being true
8	DQ_GriddedDataPositionalAccuracy	Gridded Data Positional Accuracy	closeness of gridded data position values to values accepted as or being true
9	DQ_RelativeInternalPositionalAccuracy	Relative Internal Positional Accuracy	closeness of the relative positions of features in the scope to their respective relative positions accepted as or being true

#	Code	English Name	Definition
10	DQ_AccuracyOfATimeMeasurement	Accuracy of a Time Measurement	correctness of the temporal references of an item (reporting of error in time measurement)
11	DQ_TemporalConsistency	Temporal Consistency	correctness of ordered events or sequences, if reported
12	DQ_TemporalValidity	Temporal Validity	validity of data with respect to time
13	DQ_ThematicClassificationCorrectness	Thematic Classification Correctness	comparison of the classes assigned to features or their attributes to a universe of discourse
14	DQ_NonQuantitativeAttributeAccuracy	Non Quantitative Attribute Accuracy	accuracy of non-quantitative attributes
15	DQ_QuantitativeAttributeAccuracy	Quantitative Attribute Accuracy	accuracy of quantitative attributes

5.6.1.21 Releasability Codelist

The value domain of the Releasability Codelist is defined in the following table.

#	Code	English Name	Definition
1	public	Public	Releasable to the public
2	exer	Exercise	Exercise
3	oae	OAE	Operation Active Endeavour
4	gctf	GCTF	Global Counter Terrorism Force
5	pse	PSE	Partnership for Peace - Staff Element
6	giroa	GIROA	Government of the Islamic Republic Of Afghanistan
7	oup	OUP	Operation Unified Protector
8	ncc	NCC	NATO Contact Countries

5.6.1.22 Representation Form Codelist

The value domain of Representation Form Codelist is defined in the following table.

#	Code	English Name	Definition
1	analogue	Analogue	Data represented as continuous values. The focus is hardcopy, i.e., permanent reproduction, or copy, in the form of a physical object, of any media suitable for direct use by a person (in particular paper), of displayed or transmitted data. Magnetic tapes and diskettes are not hard copies and may contain either analogue or digital data. Examples: analogue photography, paper map.
2	digital	Digital	Data represented as discrete (discontinuous) values. Examples: files in

#	Code	English Name	Definition	
			a designated geospatial format stored on a electro-magnetic or electro-ptical device or transmitted through a computer network	

5.6.1.23 Resource Type Codelist

The value domain of Resource Type Codelist is defined in the following table.

#	Code	English Name	Definition
1	dataset	Dataset	Identifiable collection of data.
2	series	Dataset series	A dataset series is a collection of spatial data that shares similar characteristics of theme, source date, resolution, and methodology. The exact definition of what constitutes a series entry will be determined by the data provider.
3	service	Service	capability which a service provider entity makes available to a service user entity through a set of interfaces that define a behavior
4	tile	Tile	spatial subset of geographic data. Many large remotely sensed datasets are split into multiple tiles in order to simplify access and transfer of subsets.
5	nonGeographicDataset	Non Geographic Dataset	information without geographic aspect

5.6.1.24 Restriction Codelist

The value domain of Restriction Codelist is defined in the following table.

#	Code	English Name	Definition
1	copyright	Copyright	Exclusive right to the publication, production, or sale of the rights to a literary, dramatic, musical, or artistic work, or to the use of a commercial print or label, granted by law for a specified period of time to an author, composer, artist, distributor
2	patent	Patent	Government has granted exclusive right to make, sell, use or license an invention or discovery
3	patentPending	Patent Pending	Produced or sold information awaiting a patent
4	trademark	Trademark	A name, symbol, or other device identifying a product, officially registered and legally restricted to the use of the owner or manufacturer
5	license	License	Formal permission to do something
6	intellectualPropertyRights	Intellectual	Rights to financial benefit from and control of

#	Code	English Name	Definition
		Property Rights	distribution of non-tangible property that is a result of creativity
7	restricted	Restricted	Withheld from general circulation or disclosure

5.6.1.25 Role Codelist

The value domain of Role Codelist is defined in the following table.

#	Code	English Name	Definition
1	resourceProvider	Resource Provider	party that supplies the resource Note: if possible, the value "distributor" should be used instead of "resourceProvider".
2	custodian	Custodian	party that accepts accountability and responsibility for the data and ensures appropriate care and maintenance of the resource. It is the party that maintains the resource even if it is not directly the owner and if it did not necessarily pay for the acquisition of the data.
3	owner	Owner	party who owns the resource
4	user	User	party who uses the resource
5	distributor	Distributor	party who distributes the resource
6	originator	Originator	main entity responsible for the initial creation of the resource
7	pointOfContact	Point Of Contact	party who can be contacted for acquiring knowledge about or acquisition of the resource
8	principalInvestigator	Principal Investigator	key party responsible for gathering information and conducting research
9	processor	Processor	party who has processed the data in a manner such that the resource has been modified, but is not primarily responsible for the creation of the resource
10	publisher	Publisher	The entity responsible for making the resource officially available.
11	author	Author	party who authored the resource Note : if possible, the value "owner" should be used to declare ownership information (which could be associated with rights on the resource) and the value "originator" should be used for the creator of the resource

5.6.1.26 Spatial Representation Type Codelist

The value domain of the Spatial Representation Type Codelist is defined in the following table.

# Code English Name	Definition
---------------------	------------

#	Code	English Name	Definition	
1	vector	Vector	Vector data is used to represent geographic data	
2	grid	Grid	Grid data is used to represent geographic data	
3	textTable	Text table	Textual or tabular data is used to represent geographic data	
4	tin	TIN	Triangulated irregular network is used to represent geographic data	
5	stereoModel	Stereo Model	Three-dimensional view formed by the intersecting homologous rays of an overlapping pair of images	
6	video	Video	Scene from a video recording	

5.6.1.27 Status Codelist

The value domain of Status Codelist is defined in the following table. The status is expressed from the perspective of NATO with respect to data produced by NATO providers.

#	Code	English Name	Definition	
1	completed	Completed	Has been completed. NOTE: Data produced, existing but not currently in holdings	
2	historicalArchive	Historical Archive	Stored in an offline storage facility	
3	obsolete	Obsolete	No longer relevant	
4	onGoing	On going	Continually being updated	
5	planned	Planned	Fixed date has been established upon or by which the data will be created or updated. NOTE: Production is planned	
6	required	Required	Data needs to be generated or updated	
7	underDevelopment	Under development	Data is currently in the process of being created. NOTE: data is not produced/completed	
8	latestAvailable	Latest available	The latest version/edition of the data is available	
9	olderAvailable	Older available	An older version/edition of the data is available. NOTE: Data has been updated, but the latest version/edition is not available yet	
10	notReleasable	Not releasable	Data produced, but not releasable	

5.6.1.28 Thematic Codelist

The value domain of Topic Category Enumeration is defined in the following table. This list of codes is derived form baseline 2010-2 of DFDD.

#	Code	English Name	Definition
1	Extraction	Extraction	This Subgroup consists of Concepts which relate to the extraction of raw materials and the excavation of soil.

#	Code	English Name	Definition
2	FabricationProcessing	Fabrication and/or Processing	This Subgroup consists of Concepts which relate to the production and/or processing of materials.
3	Agriculture	Agriculture	This Subgroup consists of Concepts which are associated with agriculture.
4	PowerSupplies	Power Supplies	This Subgroup consists of Concepts which relate to the production, transportation and distribution of energy, whereas energy is mostly electricity.
5	Communication	Communication	This Subgroup consists of Concepts which relate to any kind of communication.
6	AssociatedSupportStruct	Associated Support Structures	This Subgroup consists of Concepts which support Concepts stored in the other industrial and services Group (01).
7	StorageProvision	Storage and/or Provision	This Subgroup consists of Concepts which are used to store, provide and to protect any kind of goods.
8	WasteManagement	Waste Management	This Subgroup consists of Concepts which relate to the collection, storage, processing or recycling of waste.
9	Habitats	Habitats	This Subgroup consists of Concepts which relate to settlements and buildings.
10	SettlementsAssociated	Settlements- associated	This Subgroup consists of Concepts which are associated with settlements or related to an urban area.
11	EconomicCommercial	Economic and/or Commercial	This Subgroup consists of Concepts which relate to trade and/or economy.
12	Leisure	Leisure	This Subgroup consists of Concepts which relate to recreational activities of people.
13	PoliticsAdministration	Politics and/or Administration	This Subgroup consists of Concepts which relate to politics and/or which describe administrative issues.
14	SciencesEducation	Sciences and/or Education	This Subgroup consists of Concepts which describe scientific issues and/or Concepts which relate to education.
15	CulturalContext	Cultural Context	This Subgroup consists of Concepts which relate to cultures, population and its characteristics.
16	Railways	Railways	This Subgroup consists of Concepts which relate to land transportation based on rails.
17	RoadsTracks	Roads and/or Tracks	This Subgroup consists of Concepts which are related to road-like Concepts, mainly which can be used by wheeled vehicles.
18	GuidedTransportation	Guided Transportation	This Subgroup consists of Concepts which relate to a guided transportation like a cableway or a teleferic.

#	Code	English Name	Definition
19	WaterBorneTransportation	Water-borne Transportation	This Subgroup consists of Concepts which relate to any transportation on water.
20	AirTransportation	Air Transportation	This Subgroup consists of Concepts which relate to transportation in the air.
21	Restrictions	Restrictions	This Subgroup consists of Concepts which relate to a restriction.
22	CrossingsLinks	Crossings and/or Links	This Subgroup consists of Concepts which relate to any kind of land transportation route crossing.
23	TransportationAssociated	Transportation- associated	This Subgroup consists of Concepts which support Concepts stored in the other land transportation Group (03).
24	SpaceTransportation	Space Transportation	This Subgroup consists of Concepts which relate to and are essential to servicing spacecraft, enabling spacecraft to launch or re-enter, or transferring passengers or space cargo to or from spacecraft, including launch control centres and rocket assembly facilities.
25	DistributionNetworks	Distribution Networks	This Subgroup consists of Concepts which relate to the transport in networks, such as pipelines or channels, above or below surface.
26	CoastalLittoralZones	Coastal and/or Littoral Zones	This Subgroup consists of Concepts which describe the coast and/or the littoral zones like beaches.
27	PortsHarbours	Ports and/or Harbours	This Subgroup consists of Concepts which relate to ports, harbours and/or places where vessels can be moored.
28	Depths	Depths	This Subgroup consists of Concepts which are used to describe the depths of waterbodies.
29	NatureSeabed	Nature of Seabed	This Subgroup consists of Concepts which describe the bottom of a waterbody.
30	OffshoreConstructInstall	Offshore Constructions and/or Installations	This Subgroup consists of Concepts which relate to constructions and production installations which are placed in the offshore area.
31	TidesCurrents	Tides and/or Currents	This Subgroup consists of Concepts which relate to tidal issues and/or to the currents of water.
32	RoutesNavigation	Routes and/or Navigation	This Subgroup consists of Concepts which relate to the navigation on sea.
33	HazardsObstructions	Hazards and/or Obstructions	This Subgroup consists of Concepts which relate to a hazard and/or an obstruction for navigation on sea.
34	Sealce	Sea Ice	This Subgroup consists of Concepts which

#	Code	English Name	Definition
			relate to sea ice.
35	RegulatedRestrictedZones	Regulated and/or Restricted Zones	This Subgroup consists of Concepts which are used to describe water zones where special actions and/or behaviours are restricted, regulated or permitted.
36	InlandWaters	Inland Waters	This Subgroup consists of Concepts which relate to waterbodies without tides.
37	PhysicsWater	Physics of Water	This Subgroup consists of Concepts which describe the physical conditions of water, for example temperature or density.
38	Hypsography	Hypsography	This Subgroup consists of Concepts which describe the form (positions and heights) of the terrain surface.
39	Geomorphology	Geomorphology	This Subgroup consists of Concepts which describe the earth's surface and Concepts which relate to the shaping of land forms.
40	Rocks	Rocks	This Subgroup consists of Concepts which relate to rocks and rocks on and beneath the surface.
41	Soils	Soils	This Subgroup consists of Concepts which relate to the soil, which means the upper layer of the surface.
42	NaturalResources	Natural Resources	This Subgroup consists of Concepts which relate to raw materials and their deposits.
43	SeismologyVolcanology	Seismology and/or Volcanology	This Subgroup consists of Concepts which relate to volcanoes, earthquakes and/or other seismic occurrences on and beneath the surface.
44	Glaciers	Glaciers	This Subgroup consists of Concepts which relate to glaciers and glacial phenomena.
45	Anomalies	Anomalies	This Subgroup consists of Concepts which describe anomalies in the gravity or magnetic field of earth or the fields themselves.
46	GlobalEarthCover	Global Earth Cover	This Subgroup consists of Concepts which describe the coverage of earth's surface in a global perspective.
47	CultivatedLand	Cultivated Land	This Subgroup consists of Concepts which describe the land use for agriculture.
48	Rangeland	Rangeland	This Subgroup consists of Concepts which relate to areas that are uncultivated and that are usually covered with low growing grass- like vegetation.
49	Woodland	Woodland	This Subgroup consists of Concepts which relate to a tree or wood covered area.
50	Wetland	Wetland	This Subgroup consists of Concepts which

#	Code	English Name	Definition
			relate to areas that are permanently or temporarily moist or covered by water.
51	AridAreas	Arid Areas	This Subgroup consists of Concepts which describe very dry regions.
52	RegionsRestrictedAreas	Regions and/or Restricted Areas	This Subgroup consists of Concepts which relate to areas that are designated as special and/or restricted regions based on their natural characteristics.
53	Fauna	Fauna	This Subgroup consists of Concepts which relate to animal organisms.
54	Flora	Flora	This Subgroup consists of Concepts which relate to members of the Plant Kingdom.
55	BoundariesLimits	Boundaries and/or Limits	This Subgroup consists of Concepts which relate to the official, legal or recognised boundary and/or designation of parts of earth's surface.
56	LandSurveyRealEstate	Land-survey and/or Real Estate	This Subgroup consists of Concepts which are used to designate official or legal properties and/or which are used for surveying purposes.
57	AerodromesMoveSurfLighting	Aerodromes, Movement Surfaces and/or Lighting	This Subgroup consists of Concepts which define areas on land or water (including buildings, installations and equipment) and which are intended to be used either wholly or in part for the arrival, departure and surface movement of aircraft/helicopters.
58	AirspaceRoutes	Airspace and/or Routes	This Subgroup consists of Concepts which contain information about defined regions in the air used for navigation under a specific authority.
59	NavaidsLandAidsPointsObst	NAVAIDS, Landing Aids, Points and/or Obstacles	This Subgroup consists of Concepts which describe a collection of technical or other types of aids for the navigation and/or landing of aircraft and specify geographical locations, that are either used for navigation or pose a danger to it.
60	ServicesOrgsTimetables	Services, Organisations and/or Timetables	This Subgroup consists of Concepts which are used for services furnished to personnel and/or institutions concerned with flight operations, various Organisations and Authorities.
61	TerminalProcedures	Terminal Procedures	This Subgroup consists of Concepts which describe series of predetermined manoeuvres for an aircraft, in order to perform a safe landing or take-off.
62	DefensiveOperationalStruct	Defensive and/or Operational Structures	This Subgroup consists of Concepts which relate to military installations and facilities and/or to operational structures.

#	Code	English Name	Definition
63	RestrictedAreasBoundaries	Restricted Areas and/or Boundaries	This Subgroup consists of Concepts which define borders or zones of military used areas in which special restrictions are applied and/or which are of special interest for military purposes.
64	OperationsEvents	Operations and/or Events	This Subgroup consists of Concepts which relate to certain operations or special events for military or security purposes.
65	WeatherPhenomena	Weather Phenomena	This Subgroup consists of Concepts describing relatively stable weather phenomena like wind conditions.
66	ClimateConditions	Climate Conditions	This Subgroup consists of Concepts describing climate conditions like temperature or precipitation.
67	ClimateZonesRegions	Climate Zones and/or Regions	This Subgroup consists of Concepts describing climate zones and/or regions with special climate conditions.

5.6.1.29 Topic Category Enumeration

The value domain of Topic Category Enumeration is defined in the following table.

#	Code	English Name	Definition
1	farming	Farming	rearing of animals and/or cultivation of plants (Examples: agriculture, irrigation, aquaculture, plantations, herding, pests and diseases affecting crops and livestock)
2	biota	Biota	flora and/or fauna in natural environment (e.g., wildlife, vegetation, biological sciences, ecology, wilderness, sealife, wetlands, habitat)
3	boundaries	Boundaries	legal land descriptions (e.g., political and administrative boundaries)
4	climatologyMeteorologyAtmosphere	Climatology, Meteorology and Atmosphere	processes and phenomena of the atmosphere (e.g., cloud cover, weather, climate, atmospheric conditions, climate change, precipitation)
5	economy	Economy	economic activities, conditions and employment (e.g., production, labour, revenue, commerce, industry, tourism and ecotourism, forestry, fisheries, commercial or subsistence hunting, exploration and exploitation of resources such as minerals, oil and gas)
6	elevation	Elevation	height above or below sea level (e.g.: altitude, bathymetry, digital elevation models, slope, derived products)

#	Code	English Name	Definition
7	environment	Environment	environmental resources, protection and conservation (e.g., environmental pollution, waste storage and treatment, environmental impact assessment, monitoring environmental risk, nature reserves, landscape)
8	geoscientificInformation	Geoscientific Information	information pertaining to earth sciences (e.g., geophysical features and processes, geology, minerals, sciences dealing with the composition, structure and origin of the earth's rocks, risks of earthquakes, volcanic activity, landslides, gravity information, soils, permafrost, hydrogeology, erosion)
9	health	Health	health, health services, human ecology, and safety (e.g., disease and illness, factors affecting health, hygiene, substance abuse, mental and physical health, health services)
10	imageryBaseMapsEarthCover	Imagery Base Maps Earth Cover	base maps (e.g., land cover, topographic maps, imagery, unclassified images, annotations)
11	intelligenceMilitary	Intelligence / Military	military bases, structures, activities (e.g., barracks, training grounds, military transportation, information collection)
12	inlandWaters	Inland Waters	inland water features, drainage systems and their characteristics (e.g., rivers and glaciers, salt lakes, water utilisation plans, dams, currents, floods, water quality, hydrographic charts
13	location	Location	positional information and services (e.g., addresses, geodetic networks, control points, postal zones and services, place names)
14	oceans	Oceans	features and characteristics of salt water bodies, excluding inland waters (e.g., tides, tidal waves, coastal information, reefs)
15	planningCadastre	Planning / Cadastre	information used for appropriate actions for future use of the land (e.g., land use maps, zoning maps, cadastral surveys, land ownership)
16	society	Society	characteristics of society and cultures (e.g., settlements, anthropology, archaeology, education, traditional beliefs, manners and customs, demographic data, recreational areas and activities, social impact assessments, crime and justice, census information)
17	structure	Structure	man-made construction (e.g., buildings,

#	Code	English Name	Definition
			museums, churches, factories, housing, monuments, shops, towers)
18	transportation	Transportation	means and aids for conveying persons and/or goods (e.g., roads, airports/airstrips, shipping routes, tunnels, nautical charts, vehicle or vessel location, aeronautical charts, railways)
19	utilitiesCommunication	Utilities / Communication	energy, water and waste systems and communications infrastructure and services (e.g., hydroelectricity, geothermal, solar and nuclear sources of energy, water purification and distribution, sewage collection and disposal, electricity and gas distribution, data communication, telecommunication, radio, communication networks)

5.6.1.30 Topology Level Codelist

The value domain of Topology Level Codelist is defined in the following table.

#	Code	English Name	Definition		
1	geometryOnly	Geometry Only	Geometry objects without any additional structure which describes topology.		
2	topology1D	Topology 1D	1-dimensional topological complex - commonly called "chain- node" topology		
3	planarGraph	Planar Graph	1-dimensional topological complex that is planar. A planar graph is a graph that can be drawn in a plane in such a way that no two edges intersect except at a vertex.		
4	fullPlanarGraph	Full Planar Graph	2-dimensional topological complex that is planar (A 2- dimensional topological complex is commonly called "full topology" in a cartographic 2D environment)		
5	surfaceGraph	Surface Graph	1-dimensional topological complex that is isomorphic to a subset of a surface. A geometric complex is isomorphic to a topological complex if their elements are in a one-to-one, dimensional- and boundary-preserving correspondence to one another.		
6	fullSurfaceGraph	Full Surface Graph	2-dimensional topological complex that is isomorphic to a subset of a surface.		
7	topology3D	Topology 3D	3-dimensional topological complex. A topological complex is a collection of topological primitives that are closed under the boundary operations.		
8	fullTopology3D	Full Topology 3D	complete coverage of a 3D Euclidean coordinate space		
9	abstract	Abstract	topological complex without any specified geometric realisation.		

5.6.1.31 Type Codelist

#	Code	English Name	Definition	
1	integer	Integer	The attribute is of type integer.	
2	real	Real	The attribute is of type real.	
3	boolean	Boolean	The attribute is of type Boolean.	
4	string	String	The attribute is of type string (monolingual character string).	

The value domain of Type Codelist is defined in the following table.

5.6.1.32 Unit of Measure Codelist

#	Code	English Name	Definition	
1	meter	Meter	The metre is the length of the path travelled by light in a vacuum during a time interval of 1/299 792 458 of a second.	
2	degree	Degree	Measure of angle equal to Pi/180 radians, widely used in geography	
3	arcSecond	Arc Second	Measure of angle equal to Pi/648000 radians, widely used in geography	
4	radian	Radian	Radian is an unit of angle measure. It is defined as the ratio of arc length to the radius of the circle.	
5	grad	Grad	A unit of angle, equal to one-hundredth of a right angle expressed in degree.	
6	squareMeter	Square metre	Area of a square whose sides measure exactly one metre	
7	percent	Percent	One one-hundredth part	
8	unity	Unity	For value whithout unit of measure	

The value domain of Unit of Measure Codelist is defined in the following table.

5.6.1.33 Vector Geometry Codelist

The value domain of Vector Geometry Codelist is defined in the following table.

#	Code	English Name	Definition	
1	point	Point	Zero-dimensional geometric primitive	
2	curve	Curve	Bounded, 1-dimensional geometric primitive, representing the continuous image of a line.	
3	surface	Surface	Bounded, 2-dimensional geometric primitive, representing the continuous image of a region of a plane.	

6 Standard interchange of the DMF metadata elements

6.1 Requirements

This clause defines a standard-based mechanism to interchange the DMF Metadata Elements defined in clause 5. This mechanism is based on:

- a mapping between the DMF metadata elements and the geographic information metadata concepts defined by ISO standards.
- a standard rule-based XML Schema Implementation of the geographic information metadata concepts defined by ISO standards.

The ISO standards specifying the geographic information metadata concepts and their XML Schema implementation are evolving. A first generation of standards is currently in use (ISO 19115, ISO 19115-2, ISO 19119, ISO/TS 19139 and ISO/TS 19139-2) while a new generation of standards is emerging (revision of ISO 19115 / ISO 19157 and their standardised implementations).

As a consequence, the standard based mechanism to interchange DMF Metadata is replicated for both generations. Clause 6.2 presents the mapping and implementation according to the first generation of ISO standards, whereas Clause 6.3 deals with the new generation of ISO standards.

Req 13. A candidate DMF Metadata Set shall be composed of a set of well-formed XML Documents valid with respect to XML Schemas conformant to the standard encoding of the geographic information concepts defined by ISO (ISO/TS 19139 for the first generation of standards). These XML Documents shall also conform to one of the mappings between the DMF Metadata elements and the geographic information standards defined in clauses 6.2 and 6.3.

Req 14. A candidate metadata catalogue shall be able to input and/or output compliant DMF metadata sets.

The composition of a metadata set is directly dependent on the implemented metadata classes. The packaging of the metadata classes takes into account the modular definition of the geographic information metadata concepts in ISO standards. The mappings documented hereafter document the interchange of the full set of metadata elements (all metadata classes), but the application of these mappings to the DMF metadata elements involves only the geographic metadata standards listed in Clause 2 for each metadata class.

The interchange of the DMF Metadata Elements is also based on registers of metadata items, especially regarding codelists.

The implementation of the DMF Metadata elements implied specific constraints on the instantiation of the geographic information concepts. These specific constraints apply to the geographic information metadata concepts for the two generations of standards. They are documented as a numbered list of textual constraints.

Req 15. In order to meet the requirements expressed by a DMF Metadata Set, the XML Documents implementing a DMF metadata set shall meet the applicable DMF Specific Constraints.

6.2 Mapping between DMF Metadata Elements and the first generation of ISO standards

6.2.1 DMF CLASS 2 PROFILE OF THE FIRST GENERATION OF ISO STANDARDS

According to ISO 19106, this clause is a class 2 profile of ISO 19115, ISO 19115-2, ISO 19119, ISO/TS 19139 and ISO/TS 19139-2. Annex C defines a DMF extension of ISO 19115. Annex D defines a NGMP extension of ISO 19115 applicable to DMF.

The standard interchange of the DMF Metadata Elements is based on a standard XML implementation of:

- a) the conceptual schema defined by ISO 19115 as well as the part ISO/TS 19103, ISO 19107, ISO 19108 and ISO 19111 involved in the implementation of ISO 19115,
- b) the conceptual schema of ISO 19115-2,
- c) the conceptual schema of ISO 19119,
- d) the conceptual schema extension of ISO 19115 defined in ISO/TS 19139, and,

e) the DMF and NGMP extensions of ISO 19115 defined in Annex C and Annex D This Schema implementation is based on the encoding rules defined in ISO/TS 19139 and the resulting XML Schemas developed in compliance with ISO/TS 19139, ISO/TS 19139-2, CSW ISO AP developed by OGC and the XML Implementation of the DMF and NGMP extensions of ISO 19115 defined in Annex C and Annex D

6.2.2 GENERAL MAPPING

While the detailed mapping (see clause 6.2.3) describes the full instantiation of the geographic information metadata concepts involved by a DMF metadata set, the general mapping points out the geographic information concept supporting the implementation of each of the DMF metadata elements. Additional information about the mapping may be provided for each DMF metadata element as a comment.

The designation of the geographic information metadata concept is expressed as a path (similar to an XML XPath) which is a sequence of labels separated by slashes (i.e. '/' character). Each label corresponds to a geographic information metadata concept (alternatively classes and properties of the standard metadata conceptual schema) and the path designates the hierarchy of geographic information concepts implied by a DMF Metadata Element.

Special characters are used in the expression of these paths:

- A star ('*' character) can be used instead of class label (representing the type of a property) to indicate that the property can be instantiated through its type or any class inherited from its type.
- A point ('.' character) can be used to represent the current node.
- An arobase ('@' character) can be used to represent XML attributes.

When a geographic information metadata property is repeatable, it is sometimes necessary to bind the instantiation of a DMF Metadata element to a specific instance of the property. This is done through a constraint expressed between brackets ('[' and ']' characters). A constraint may be simple a rank (1 designates the first instance of the repeatable property) or a value constraint applicable to another geographic information concept identified by a path expressed in relation to the current property).

Title (identifier)	19139 Path	Comment
Metadata Set Identifier (MDSID)	fileIdentifier	
Parent Metadata Set Identifier (MDPTSID)	parentIdentifier	This element is not applicable to services. It is mandatory if an upper- level hierarchy exists, typically if a dataset pertains to a dataset series.
Metadata Default Locale (MDDLOC)	NFORMA	
+ Locale Language (language)	language	Mandated by DMF
+ Locale Identifier (identifier)		MDDLOC.identifier is never set.
Metadata Translation (MDTLOC)	locale/*	
+ Locale Language (language)	languageCode	N N
+ Character Encoding (encoding)	characterEncoding	0 V
+ Locale Identifier (identifier)	SPECULUM ORBIS TERRA	This DMF property is used in the XML to link localised character strings to their locale. It is instantiated as the value of the gml:id attribute of the XML element instantiating the data type (typically PT_Locale) of the locale property.
Metadata Responsible Party (MDRPTY)	contact/*	
+ Organization Name of the Party (orgName)	organisationName	At least one of the orgName, name or position should be supplied.
+ Party Name (name)	individualName	At least one of the orgName, name or position should be supplied.
+ Party Position	positionName	At least one of the orgName, name or position should be

Title (identifier)	19139 Path	Comment
(position)		supplied.
+ Party Address (address)	contactInfo/*/address/*/deliveryPoint	
+ Party Postal Code (postalCode)	contactInfo/*/address/*/postalCode	
+ Party state, province (administrativeAr ea)	contactInfo/*/address/*/administraiveArea	
+ Party City (city)	contactInfo/*/address/*/city	10
+ Party Country (country)	contactInfo/*/address/*/country	
+ Party Phone Number (phone)	contactInfo/*/phone/*/voice	
+ Party Fax Number (fax)	contactInfo/*/phone/*/facsimile) R
+ Party E-mail (email)	contactInfo/*/address/*/electronicMailAddress	У
+ Role of the Party (role)	role	Ī
Metadata Date Stamp (MDDATE)	dateStamp	(ଦ
Metadata Standard (MDSTD)		
+ Title (title)	metadataStandardName	Mandated by DMF
+ Version (version)	metadataStandardVersion	Mandated by DMF
Metadata Security Constraint (MDSCST)	metadataConstraints/MD_SecurityConstraints	
+ Classification Level (level)	classification	
+ Classification System (system)	classificationSystem	
+ Security Note (note)	userNote	
+ Handling	handlingDescription	

Title (identifier)	19139 Path	Comment
Description (handling)		
+ Limitation (limitation)	useLimitation	
Metadata Releasability Addressee (MDREL)	metadataConstraints/NGMP_Constraints/releasabi lity/NGMP_Releasability/addressee/*/organisation Name	
Metadata Legal Constraint (MDLCST)	metadataConstraints/MD_LegalConstraints	
+ Legal Constraint Statement (statement)	useLimitation	(O1)
+ Access Restriction (access)	accessConstraints[not(.='otherRestrictions')]	2
+ Use Restriction (use)	useConstraints[not(.='otherRestrictions')]	
+ Other Restriction (other)	otherConstraints	KI
Metadata Maintenance Frequency (MDMFRQ)	metadataMaintenance/*/maintenanceAndUpdateF requency	ر N N
Resource Title (RSTITLE)	identificationInfo[1]/*/citation/*/title	S N
Resource Alternate Title (RSALT)	identificationInfo[1]/*/citation/*/alternateTitle	5
Resource Abstract (RSABSTR)	identificationInfo[1]/*/abstract	9
Resource Purpose (RSPURP)	identificationInfo[1]/*/purpose	
Resource Type Code (RSTYPE)	hierarchyLevel	Mandated by DMF
Resource Type Name (RSTYPN)	hierarchyLevelName	
Resource	identificationInfo[1]/*/citation/*/edition	

Title (identifier)	19139 Path	Comment
Edition (RSED)		
Resource Edition Date (RSEDDAT)	identificationInfo[1]/*/citation/*/editionDate	
Resource Identifier (RSID)	identificationInfo[1]/*/citation/*/identifier[not(*/code Space='RSSERI')]/*	When RSTYPE is not service
	identificationInfo[1]/*/citation/*/identifier/*	When RSTYPE is service
+ Code (code)	code	
+ Namespace (namespace)	codeSpace	
Resource Keyword Set (RSKWDS)	identificationInfo[1]/*/descriptiveKeywords[not(*/th esaurusName/*/title='NGMP_GeospatialInformatio nTypeCode') and not(*/thesaurusName/*/title='NGMP_Georeferenci ngLevelCode') and not(*/thesaurusName/*/title='NGMP_Representati onFormCode') and not(*/thesaurusName/*/title='NGMP_DataLevelCo de') and not(*/thesaurusName/*/title='NGMP_ThematicCod e')]/*	When RSTYPE is not service
	identificationInfo[1]/*/descriptiveKeywords/*	When RSTYPE is service
+ Keyword (keyword)	keyword	Z
+ Thesaurus (thesaurus)	thesaurusName/CI_Citation	Mandated by DMF
+ Title (title)	title	UM 7/O
+ Reference Date (referenceDate)	date/*	3
+ Date (date)	date	
+ Type of Reference Date (dateType)	dateType	0
+ Version (version)	edition	
+ Identifier (identifier)	identifier/*	
+ Cited Party (citedParty)	citedResponsibleParty/*	
+ Type (type)	type	
Resource	dataQualityInfo/*/report [

Title (identifier)	19139 Path	Comment
Product Specification (RSPSPC)	*/nameOfMeasure='Product specification compliancy' and */measureDescription='This describes the product specification the resource is conformant to.' and */result/DQ_ConformanceResult/explanation='Pro duct specification' and */result/DQ_ConformanceResult/pass='true'] /*/result/DQ_ConformanceResult/specification/*	
+ Title (title)	title	
+ Reference Date (referenceDate)	date/*	
+ Date (date)	date	10
+ Type of Reference Date (dateType)	dateType	
+ Version (version)	edition	
+ Identifier (identifier)	identifier/*	
+ Cited Party (citedParty)	citedResponsibleParty/*	
Resource Thumbnail (THUMB)	identificationInfo[1]/*/graphicOverview [*/fileDescription='thumbnail'] /*/fileName	Z
Resource Graphics (GPHICS)	identificationInfo[1]/*/graphicOverview[not(*/fileDes cription='thumbnail')]/*	
+ Name of the File (name)	fileName	
+ Description of the File (description)	fileDescription	Mandated by DMF
Resource Equivalent Scale (RSSCALE)	identificationInfo[1]/*/spatialResolution/*/equivalent Scale/*/denominator	
Resource Ground Sample Distance (RSGSD)	identificationInfo[1]/*/spatialResolution/*/distance/*	
Resource Locale (RSLOC)		
+ Locale Language (language)	identificationInfo[1]/*/language	

Title (identifier)	19139 Path	Comment	
+ Character Encoding (encoding)	identificationInfo[1]/*/characterSet	Mandated by DMF	
+ Locale Identifier (identifier)	identificationInfo[1]/*/	RSLOC.identifier is never set.	
Resource Spatial Representation Type (RSRPTP)	identificationInfo[1]/*/spatialRepresentationType	Only one instance in the scope of DMF	
Geospatial Information Type (DGITYP)	identificationInfo[1]/*/descriptiveKeywords [*/thesaurusName/*/title='NGMP_GeospatialInform ationTypeCode'] /*/keyword	10	
Resource Georeferencing Level (RSGFLV)	identificationInfo[1]/*/descriptiveKeywords [*/thesaurusName/*/title='NGMP_GeoreferencingL evelCode'] /*/keyword		
Resource Representation Form (RSPREF)	identificationInfo[1]/*/descriptiveKeywords [*/thesaurusName/*/title='NGMP_RepresentationF ormCode'] /*/keyword		
Resource Data Level (RSDTLVL)	identificationInfo[1]/*/descriptiveKeywords [*/thesaurusName/*/title='NGMP_DataLevelCode'] /*/keyword	2 K	
Resource Topic Category (RSTOPIC)	identificationInfo[1]/*/topicCategory	Z	
Resource Theme (RSTHEME)	identificationInfo[1]/*/descriptiveKeywords [*/thesaurusName/*/title='NGMP_ThematicCode'] /*/keyword		
Name of Resource Series (RSSERI)	identificationInfo[1]/*/citation/*/series/*/name	not applicable to series and services.	
Resource Sheet Name (RSSHNA)	identificationInfo[1]/*/citation/*/identifier [*/codeSpace='RSSERI'] /*/code	not applicable to series and services.	
Resource Environment Description (RSENVD)	identificationInfo[1]/*/environmentDescription		
Resource Remark (RSREM)	identificationInfo[1]/*/supplementalInformation		
Resource Format (RSFMT)	identificationInfo[1]/*/resourceFormat[1]/*		
+ Title (title)	name		

Title (identifier)	19139 Path	Comment
+ Version (version)	version	
+ File Decompression Technique (decompression)	fileDecompressionTechnique	
Service Type (SRTYPE)	identificationInfo[1]/*/serviceType	
Service Type Version (SRTVER)	identificationInfo[1]/*/serviceTypeVersion	Mandated by DMF
Service Coupling Type (SRCPLING)	identificationInfo[1]/*/couplingType	·01
Resource Operated by the Service (SROPRS)	identificationInfo[1]/*/operatesOn	120
Service Operation (SROPER)	identificationInfo[1]/*/containsOperation/*	2
+ Name of the service operation (opName)	operationName	
+ Platform of the service operation (platform)	DCP	
+ Connect point (connectPoint)	connectPoint/*	->/
+ Online Location URL (location)	linkage	
+ Online Location Function (function)	function	
Service Coupled Resource (SRCORS)	identificationInfo[1]/*/coupledResource/*	
+ Operation Name (operationName)	operationName	
+ Identifier (identifier)	identifier	

Title (identifier)	19139 Path	Comment
+ Scope (scope)	ScopedName/CodeType	gco:ScopedName is implemented as an XML global element of type gml:CodeType. The suggested Path is expressed with respect to the conceptual model, but there is no gml:CodeType element in the XML
Spatial Representation of a Georectified Gridded	spatialRepresentationInfo/MD_GridSpatialReprese ntation	When coverage is a georectified grid without cornerPoints.
Coverage (GRSPREP)	spatialRepresentationInfo/MD_Georectified	When coverage is a georectified grid with cornerPoints
+ Axis Dimension Properties (axisDimensions Properties)	axisDimensionProperties/*	
+ Dimension Name (dimensionName)	dimensionName	R
+ Dimension Size (dimensionSize)	dimensionSize	Z
+ Resolution (resolution)	resolution/*	/ G) /
+ Cell Geometry (cellGeom)	cellGeometry	UM]/9/
Content Information of the Coverage (GRCINF)	contentInfo/*	
+ Content Type (contentType)	contentType	0
+ Range (range)	dimension/*	
+ Identifier (identifier)	sequenceIdentifier/*/aName	Mandated by DMF
+ Type (type)	sequenceldentifier/*/attributeType	Mandated by DMF
+ Descriptor (descriptor)	descriptor	
+ Maximum Value (maxValue)	maxValue	

Title (identifier)	19139 Path	Comment
+ Minimum Value (minValue)	minValue	
+ Units (units)	units	if maxValue or minValue are provided.
+ Bits Per Value (bitsPerValue)	bitsPerValue	
+ Special Cell (specialCell)	rangeElementDescription/*	
+ Name of the Special Cell (name)	name	
+ Definition of the Special Cell (definition)	definition	
+ Cell Value (cellValue)	rangeElement/Record	
Topology Level (VCTOLVL)	spatialRepresentationInfo/MD_VectorSpatialRepre sentation/topologyLevel	ア
Geometric Object (VGEOM)	spatialRepresentationInfo/MD_VectorSpatialRepre sentation/geometricObjects/*	N
+ Type of the geometric object (objectType)	geometricObjectType	NO
+ Count of the geometric objects (objectCount)	geometricObjectCount	M] (9)
Feature Catalogue Description (FCDESC)	contentInfo/*	
+ Feature Catalogue Citation (citation)	featureCatalogueCitation/*	
+ Title (title)	title	
+ Reference Date (referenceDate)	date/*	
+ Date (date)	date	
+ Type of Reference Date (dateType)	dateType	

Title (identifier)	19139 Path	Comment
+ Version (version)	edition	
+ Identifier (identifier)	identifier/*	
+ Cited Party (citedParty)	citedResponsibleParty/*	
+ Feature Catalogue Language (language)	language	
+ ISO Compliance of the Feature Catalogue (isoCompliance)	complianceCode	Mandated by DMF
+ Inclusion of the Feature Catalogues (fcInclusion)	includedWithDataset	
+ Realised Feature Type (featureTypes)	featureTypes	77
Resource Extent (RSEXT)	identificationInfo[1]/*/extent/*	
+ Description to identify the extent (description)	description	ÐΛ
+ Temporal Extent (temporalExtent)	temporalElement/EX_TemporalExtent/extent/*	M
+ Bounding Box (boundingBox)	geographicElement/EX_GeographicBoundingBox	One of geogld and boundingBox is mandated by DMF for all resources except loose services and non geographic data.
+ Western Most Longitude (west)	westBoundLongitude	
+ Eastern Most Longitude (east)	eastBoundLongitude	
+ Southern Most Latitude (south)	southBoundLatitude	
+ Northern Most Latitude	northBoundLatitude	

Title (identifier)	19139 Path	Comment
(north)		
+ Geographic Identifier (geogId)	geographicElement/EX_GeographicDescription/ge ographicIdentifier/MD_Identifier	One of geogld and boundingBox is mandated by DMF for all resources except loose services and non geographic data.
+ Code (code)	code	
+ Namespace (namespace)	codeSpace	
+ Bounding Polygon (boundingPolygo n)	geographicElement/EX_BoundingPolygon	10.
+ Exterior Patch (exterior)	polygon/GM_Surface	
+ Vertical Extent (verticalExtent)	verticalElement/EX_VerticalExtent	
+ Resource Minimum Z value (minz)	minimumValue	
+ Resource Maximum Z value (maxz)	maximumValue	
Resource Reference System (RSRSYS)	referenceSystemInfo/*/referenceSystemIdentifier/* /code/*	୍
Resource Status (RSSTAT)	identificationInfo[1]/*/status	UM9
Resource Reference Date (RSDATE)	identificationInfo[1]/*/citation/*/date/*	
+ Date (date)	date	0
+ Type of Reference Date (dateType)	dateType	
Resource Responsible Party (RSRPTY)	identificationInfo[1]/*/pointOfContact/*	
+ Organization Name of the Party (orgName)	organisationName	At least one of the orgName, name or position should be supplied.
+ Party Name (name)	individualName	At least one of the orgName, name or position should be

Title (identifier)	19139 Path	Comment
		supplied.
+ Party Position (position)	positionName	At least one of the orgName, name or position should be supplied.
+ Party Address (address)	contactInfo/*/address/*/deliveryPoint	
+ Party Postal Code (postalCode)	contactInfo/*/address/*/postalCode	
+ Party state, province (administrativeAr ea)	contactInfo/*/address/*/administraiveArea	
+ Party City (city)	contactInfo/*/address/*/city	
+ Party Country (country)	contactInfo/*/address/*/country	
+ Party Phone Number (phone)	contactInfo/*/phone/*/voice	2
+ Party Fax Number (fax)	contactInfo/*/phone/*/facsimile	$I \cap I$
+ Party E-mail (email)	contactInfo/*/address/*/electronicMailAddress	
+ Role of the Party (role)	role	43
Resource Maintenance (RSMTNC)	identificationInfo[1]/*/resourceMaintenance/*	
+ Maintenance Date (maintenanceDa te)	dateOfNextUpdate	210
+ Maintenance Frequency (maintenanceFre quency)	maintenanceAndUpdateFrequency	
+ Maintenance Note (maintenanceNo te)	maintenanceNote	
Resource Security Constraint (RSSCST)	identificationInfo[1]/*/resourceConstraints/MD_Sec urityConstraints	

Title (identifier)	19139 Path	Comment
+ Classification Level (level)	classification	
+ Classification System (system)	classificationSystem	
+ Security Note (note)	userNote	
+ Handling Description (handling)	handlingDescription	
+ Limitation (limitation)	useLimitation	
Resource Releasability (RSREL)	identificationInfo[1]/*/resourceConstraints/NGMP_ Constraints	(O)
+ Releasability Addressee (addressee)	releasability/NGMP_Releasability/addressee/*/org anisationName	12
+ Releasability Statement (statement)	releasability/NGMP_Releasability/statement	OR
+ Releasability Statement Extension (statementExten sion)	useLimitation	NIX
Resource Use Limitation (RSUSE)	identificationInfo[1]/*/resourceConstraints/MD_Con straints/useLimitation	୍
Resource Legal Constraint (RSLCST)	identificationInfo[1]/*/resourceConstraints/MD_Leg alConstraints	
+ Legal Constraint Statement (statement)	useLimitation	3
+ Access Restriction (access)	accessConstraints[not(.='otherRestrictions')]	
+ Use Restriction (use)	useConstraints[not(.='otherRestrictions')]	
+ Other Restriction (other)	otherConstraints	
Resource Lineage (RSLING)	dataQualityInfo/*/lineage/*/statement	Mandated by DMF

Title (identifier)	19139 Path	Comment
Resource Regulated Quality Report (RSRQR)	dataQualityInfo/*/report [*/measureIdentification and */result [*/valueType='xs:string' and */valueUnit='unity'] /DQ_QuantitativeResult/valueType='xs:string' and */result [*/valueType='xs:string' and */valueUnit='unity'] /DQ_QuantitativeResult/valueUnit='unity'] /*	
+ Measure Identifier (identifier)	measureIdentification/*	Mandated by DMF
+ Code (code)	code	Mandated by DMF
+ Namespace (namespace)	codeSpace	
+ Description of the Evaluation Method (method)	evaluationMethodDescription	14
+ Conformance Result (cnfResult)	result/DQ_ConformanceResult	0
+ Conformanc e Statement (conformance)	pass	2K
+ Explanation (explanation)	explanation	N
+ Specification (specification)	specification/*	<u>ଦ</u>
+ Title (title)	title	
+ Reference Date (referenceDate)	date/*	
+ Date (date)	date	
+ Type of Reference Date (dateType)	dateType	
+ Version (version)	edition	
+ Identifier (identifier)	identifier/*	
+ Cited Party (citedParty)	citedResponsibleParty/*	
+ Quantitative Result (qtyResult)	result[not(*/valueType='xs:string' and */valueUnit='unity')]/DQ_QuantitativeResult	

Title (identifier)	19139 Path	Comment
+ Unit of Measure (unit)	valueUnit	
+ Result (result)	value[1]	
+ Descriptive Result (descResult)	result [*/valueType='xs:string' and */valueUnit='unity'] /DQ_QuantitativeResult/value[1]	
+ Coverage Result (covResult)	result/QE_CoverageResult	
+ Format (format)	resultFormat/*	
+ Title (title)	name	~ 1
+ Version (version)	version	
+ File Decompression Technique (decompression)	fileDecompressionTechnique	O _R
+ Geometry (geometry)	resultSpatialRepresentation/*/geometricObjects/*/ geometricObjectType	
+ Spatial Representation of the Grid (gridRep)	resultSpatialRepresentation/MD_GridSpatialRepre sentation	When coverage is a georectified grid without cornerPoints.
(ghartop)	resultSpatialRepresentation/MD_Georectified	When coverage is a georectified grid with cornerPoints
+ Axis Dimension Properties (axisDimensions Properties)	axisDimensionProperties/*	
+ Dimensio n Name (dimensionName)	dimensionName	
+ Dimensio n Size (dimensionSize)	dimensionSize	
+ Resolutio n (resolution)	resolution/*	
+ Cell Geometry (cellGeom)	cellGeometry	

Title (identifier)	19139 Path	Comment
+ Content (content)	resultContentDescription/*	
+ Content Type (contentType)	contentType	
+ Range (range)	dimension/*	
+ Identifier (identifier)	sequenceIdentifier/*/aName	Mandated by DMF
+ Type (type)	sequenceIdentifier/*/attributeType	Mandated by DMF
+ Descript or (descriptor)	descriptor	0
+ Maximu m Value (maxValue)	maxValue	
+ Minimum Value (minValue)	minValue	0
+ Units (units)	units	if maxValue or minValue are provided.
+ Bits Per Value (bitsPerValue)	bitsPerValue	NI
+ Special Cell (specialCell)	rangeElementDescription/*	S S
+ Name of the Special Cell (name)	name	M] (9
+ Definition of the Special Cell (definition)	definition	
+ Cell Value (cellValue)	rangeElement/Record	9
+ File (file)	resultFile/*	
Resource Unspecified Quality Report (RSUQR)	dataQualityInfo/*/report[not(*/measureIdentification and */result [*/valueType='xs:string' and */valueUnit='unity'] /DQ_QuantitativeResult/valueType='xs:string' and */result [*/valueType='xs:string' and */valueUnit='unity'] /DQ_QuantitativeResult/valueUnit='unity')]/*	
+ Measure Name (measureName)	nameOfMeasure	

Title (identifier)	19139 Path	Comment
+ Measure Description (measureDescri ption)	measureDescription	
+ Description of the Evaluation Method (method)	evaluationMethodDescription	
+ Conformance Result (cnfResult)	result/DQ_ConformanceResult	
+ Conformanc e Statement (conformance)	pass	10
+ Explanation (explanation)	explanation	
+ Specification (specification)	specification/*	2
+ Title (title)	title	
+ Reference Date (referenceDate)	date/*	RK
+ Date (date)	date	
+ Type of Reference Date (dateType)	dateType	() କି
+ Version (version)	edition	S S
+ Identifier (identifier)	identifier/*	2
+ Cited Party (citedParty)	citedResponsibleParty/*	50
+ Quantitative Result (qtyResult)	result[not(*/valueType='xs:string' and */valueUnit='unity')]/DQ_QuantitativeResult	
+ Unit of Measure (unit)	valueUnit	
+ Result (result)	value[1]	
+ Descriptive Result (descResult)	result [*/valueType='xs:string' and */valueUnit='unity'] /DQ_QuantitativeResult/value[1]	
+ Coverage Result	result/QE_CoverageResult	

Title (identifier)	19139 Path	Comment
(covResult)		
+ Format (format)	resultFormat/*	
+ Title (title)	name	
+ Version (version)	version	
+ File Decompression Technique (decompression)	fileDecompressionTechnique	
+ Geometry (geometry)	resultSpatialRepresentation/*/geometricObjects/*/ geometricObjectType	(O)
+ Spatial Representation of the Grid (gridRep)	resultSpatialRepresentation/MD_GridSpatialRepre sentation	When coverage is a georectified grid without cornerPoints.
	resultSpatialRepresentation/MD_Georectified	When coverage is a georectified grid with cornerPoints
+ Axis Dimension Properties (axisDimensions Properties)	axisDimensionProperties/*	K
+ Dimensio n Name (dimensionName)	dimensionName	9
+ Dimensio n Size (dimensionSize)	dimensionSize	
+ Resolutio n (resolution)	resolution/*	
+ Cell Geometry (cellGeom)	cellGeometry	
+ Content (content)	resultContentDescription/*	
+ Content Type (contentType)	contentType	
+ Range (range)	dimension/*	
+ Identifier (identifier)	sequenceldentifier/*/aName	Mandated by DMF

Title (identifier)	19139 Path	Comment
+ Type (type)	sequenceIdentifier/*/attributeType	Mandated by DMF
+ Descript or (descriptor)	descriptor	
+ Maximu m Value (maxValue)	maxValue	
+ Minimum Value (minValue)	minValue	
+ Units (units)	units	if maxValue or minValue are provided.
+ Bits Per Value (bitsPerValue)	bitsPerValue	
+ Special Cell (specialCell)	rangeElementDescription/*	2
+ Name of the Special Cell (name)	name	
+ Definition of the Special Cell (definition)	definition	
+ Cell Value (cellValue)	rangeElement/Record	
+ File (file)	resultFile/*	/ 42 /
Source of the Resource (RSSRC)	dataQualityInfo/*/lineage/*/source/*	M] (9 /
+ Description of the Source (description)	description	
+ Extent of the Source (extent)	sourceExtent/EX_Extent	0
+ Equivalent Scale for the Source (equivalentScale)	scaleDenominator/*/denominator	
+ Distance of the Source (distance)	resolution/LE_NominalResolution/groundResolutio n/Distance	
+ Citation of the Source (citation)	sourceCitation/*	

Title (identifier)	19139 Path	Comment
+ Title (title)	title	
+ Reference Date (referenceDate)	date/*	
+ Date (date)	date	
+ Type of Reference Date (dateType)	dateType	
+ Version (version)	edition	
+ Identifier (identifier)	identifier/*	10.
+ Cited Party (citedParty)	citedResponsibleParty/*	14
Resource Process Step (RSPRST)	dataQualityInfo/*/lineage/*/processStep/*	
+ Description of the Process Step (description)	description	RK
+ Rationale of the Process Step (rationale)	rationale	N
+ Date and Time of the Process Step (date)	dateTime	6
+ Process Step Party (processor)	processor/*	
+ Organizati on Name of the Party (orgName)	organisationName	At least one of the orgName, name or position should be supplied.
+ Party Name (name)	individualName	At least one of the orgName, name or position should be supplied.
+ Party Position (position)	positionName	At least one of the orgName, name or position should be supplied.
+ Party Address (address)	contactInfo/*/address/*/deliveryPoint	
+ Party Postal Code (postalCode)	contactInfo/*/address/*/postalCode	

Title (identifier)	19139 Path	Comment
+ Party state, province (administrativeAr ea)	contactInfo/*/address/*/administraiveArea	
+ Party City (city)	contactInfo/*/address/*/city	
+ Party Country (country)	contactInfo/*/address/*/country	
+ Party Phone Number (phone)	contactInfo/*/phone/*/voice	
+ Party Fax Number (fax)	contactInfo/*/phone/*/facsimile	0
+ Party E- mail (email)	contactInfo/*/address/*/electronicMailAddress	
+ Role of the Party (role)	role	
Resource Usage (RSSPUS)	identificationInfo[1]/*/resourceSpecificUsage/*	
+ Resource Specific Usage (name)	specificUsage	N N
+ User Determined Limitation (limitation)	userDeterminedLimitations	 ດ
+ User Contact Information (userContact)	userContactInfo/*	S M
Resource Distribution Format (RSDFMT)	distributionInfo/*/distributionFormat/*	Mandated by DMF
+ Title (title)	name	
+ Version (version)	version	
+ File Decompression Technique (decompression)	fileDecompressionTechnique	
Resource Online Location (RSONLLC)	distributionInfo/*/transferOptions/*/onLine/*	Mandated by DMF for services
+ Online	linkage	

Title (identifier)	19139 Path	Comment
Location URL (location)		
+ Online Location Function (function)	function	
Resource Unit of Distribution (RSUD)	distributionInfo/*/transferOptions/*/unitsOfDistributi on[1]	
Resource Transfer Size (RSTS)	distributionInfo/*/transferOptions/*/transferSize[1]	
Resource Offline Distribution Medium (RSOFDM)	distributionInfo/*/transferOptions/*/offLine/*	
+ Name (name)	name	
+ Volume (volume)	volumes	2

6.2.3 DETAILED MAPPING

6.2.3.1 Description

The detailed mapping is presented as a set of template instances of the geographic information metadata classes. The template instance of a class is defined by a set of property instances. The description of each property instance is composed of:

- A plus ("+") sign starting the description of the property instance;
- The property label as appearing in ISO 19115 UML Models (if the property label does not exist, (metadataElementTitle));
- A presence requirement expressed with a cardinality statement between square brackets ("[...]"). This cardinality statement expresses DGIWG requirements which implies possible differences with the ISO 19115 cardinality;
- A colon (":");
- The property type name. The property type is implemented as a sub-element of the property. This sub-element can be an instance of the property type or an instance of one of its derived types. In the latter case, the derived type is either an ISO type or an extension type defined in a profile; and
- A property instance statement which describes how the property type is implemented.

Additional information is provided in a Note section, at the bottom of each table.

This hierarchical set of labels acts as an instance template. This template only shows the properties in the scope of DGIWG metadata elements, which encompass the mandatory properties of ISO 19115. The other optional properties of ISO 19115 are not described, but can be present in a real instance.

Additional properties defined in a profile of ISO 19115 compliant with DGIWG metadata can be expressed but are not documented here.

6.2.3.2 Resource Metadata Set

A Resource Metadata Set is an instance of the class MD_Metadata (from ISO 19115), the class MI_Metadata (from ISO 19115-2) or any community specialisation of one of these two classes.

This instance is composed at least of the following property instances:

+ fileIdentifier[01]:CharacterString	MDSID
+ language[1]:LanguageCode	MDDLOC.language
+ characterSet[1]:MD_CharacterSetCode	utf8
+ parentIdentifier[01]:CharacterString	MDPTSID (when set)
+ hierarchyLevel[1]:MD_ScopeCode	RSTYPE - Default is dataset
+ hierarchyLevelName[01]:CharacterString	RSTYPN (when set) - See Note 7
+ contact[1*]:CI_ResponsibleParty	MDRPTY (for each) - See Responsible Party
	and Note 9
+ dateStamp[1]:Date	MDDATE
+ metadataStandardName[1]:CharacterString	MDSTD.title - See Note 1
+ metadataStandardVersion[1]:CharacterString	MDSTD.version - See Note 1
+ locale[0*]:PT_Locale	MDTLOC (for each) - See Note 8
+ languageCode[1]:LanguageCode	language - Default is eng
+ characterEncoding[1]:MD_CharacterSetCode	encoding - Default is utf8
+ spatialRepresentationInfo[01]:MD_GridSpatialRepresentation	GRSPREP (when gridLocation is not set) -
	See Grid Spatial Representation
+ spatialRepresentationInfo[01]:MD_Georectified	GRSPREP (when gridLocation is set) - See
-h	Georectified Grid Parameters
+ spatialRepresentationInfo[01]:MD_VectorSpatialRepresentation	When <u>VCTOLVL</u> is set
+ topologyLevel[01]:MD_TopologyLevelCode	VCTOLVL
+ geometricObjects[0*]:MD_GeometricObjects	VGEOM (for each)
+ geometricObjectType[1]:MD_GeometricObjectTypeCode	<u>objectType</u>
+ geometricObjectCount[01]:Integer	objectCount
+ referenceSystemInfo[0*]:MD_ReferenceSystem	For each <u>RSRSYS</u> - See Note 2
+ referenceSystemIdentifier[1]:RS_Identifier	
+ code[1]:CharacterString	RSRSYS - See Note 2
+ distributionInfo[1]:MD_Distribution	See Distribution Information
+ contentInfo[01]:MD_FeatureCatalogueDescription	FCDESC (when set)
+ complianceCode[1]:Boolean	isoCompliance - Default is false
+ language[0*]:LanguageCode	language (for each) - Default is eng
+ includedWithDataset[1]:Boolean	fcinclusion - Default is false
+ featureTypes[0*]:GenericName	featureTypes (for each)
+ featureCatalogueCitation[1*]:CI_Citation	citation (for each) - See <u>Citation</u>
+ contentInfo[01]:MD_CoverageDescription	<u>GRCINF</u> (when set) - See <u>Coverage</u>
· contentino[o].wib_coveragebescription	Description
+ identificationInfo[01]:MD_DataIdentification	When RSTYPE is not equal to service - See
	Data Identification and Note 3
+ identificationInfo[01]:SV_ServiceIdentification	When RSTYPE is equal to service - See
	Service Identification and Note 3
+ dataQualityInfo[1]:DQ_DataQuality	See Quality Information
+ metadataConstraints[0*]:MD_SecurityConstraints	MDSCST (when set) - See Security
	Constraints and Note 5
+ metadataConstraints[01]:NGMP_Constraints	When <u>MDREL</u> is set - See Notes <u>4</u> , <u>5</u>
+ releasability[1]:NGMP Releasability	, <u>_</u> , <u>_</u> _, <u>_</u> _, <u>_</u> _, <u>_</u> _, <u>_</u> _, <u>_</u> _,

+ addressee[0..*]:CI_ResponsibleParty

- + organisationName[1]:CharacterString
- + role[1]:gmd:CI_RoleCode
- + metadataConstraints[0..*]:MD_LegalConstraints

+ metadataMaintenance[0..1]:MD MaintenanceInformation

+ maintenanceAndUpdateFrequency[1]:MD_MaintenanceFrequencyCode MDMFRQ

Notes:

1. metadataStandardName (respectively metadataStandardVersion) shall contain DMF (respectively 1.0) or the name (respectively the version) of one of the DMF registered profiles, e.g. STANAG 2586 (respectively Edition 1).

For each MDREL

user

MDREL - See Note 6

When **MDMFRQ** is set

MDLCST (for each) - See Legal Constraints

- 2. When RSRSYS contains a title, it is implemented as an Anchor.
- 3. If there is more than one instance of identificationInfo property, only the first one is taken into consideration.
- 4. If there is more than one instance of metadataConstraints property of type NGMP_Constraints (or one of its subclasses), only the first one is taken into consideration.
- 5. The security constraints may appear before or after the releasability constraints
- 6. organisationName type is CharacterString for the 3-character country codes from STANAG 1059, NGMP_NatoBodyCode for the codes defined in Table 35 or NGMP_ReleasabilityCode for the codes defined in Table 36
- 7. When hierarchyLevel is not "dataset", hierarchyLevelName is mandated. If RSTYPN is not set, the hierarchyLevelName value is defaulted to the value of RSTYPE.
- 8. The identifier property defined by DMF for Locale is handled as an XML identifier (inside the tags).
- 9. Default is "pointOfContact" for the role and "To be determined" for the party.orgName

6.2.3.3 Data Identification

A Data Identification is an instance of gmd:MD_DataIdentification or one of its subclasses.

Its property instances are described below:

+ cita	ation[1]:CI_Citation	
+ tit	tle[1]:CharacterString	RSTITLE - Default is To be determined
+ a	IternateTitle[01]:CharacterString	RSALT (when set)
+ da	ate[1*]:CI_Date	RSDATE (for each) - See Note 1
+ (date[1]:Date	date - Default is <u>9999</u>
+ (dateType[1]:CI_DateTypeCode	dateType - Default is publication
+ e	dition[01]:CharacterString	RSED (when set)
+ e	ditionDate[01]:Date	RSEDDAT (when set)
+ id	lentifier[01]:RS_Identifier	When <u>RSSHNA</u> is set - See Note 2
+ (code[1]:CharacterString	RSSHNA
+ (codeSpace[1]:CharacterString	RSSERI
+ id	lentifier[0*]:RS_Identifier	RSID (for each) - See Note 2
+ (code[1]:CharacterString	code
+ (codeSpace[01]:CharacterString	namespace
+ S6	eries[01]:CI_Series	When <u>RSSERI</u> is set
+	name[1]:CharacterString	RSSERI
+ ab	stract[1]:CharacterString	RSABSTR - Default is To be determined
+ pu	rpose[01]:CharacterString	RSPURP (when set)
+ sta	tus[01]:MD_ProgressCode	RSSTAT (when set)
+ poi	intOfContact[0*]:CI_ResponsibleParty	<u>RSRPTY</u> (for each) - See <u>Responsible Party</u>
+ res	sourceMaintenance[01]:MD_MaintenanceInformation	<u>RSMTNC</u> (when <u>maintenanceFrequency</u> is set)
+ m	aintenanceAndUpdateFrequency[1]:MD_MaintenanceFrequencyCode	maintenanceFrequency - Default is unknown
+ da	ateOfNextUpdate[01]:Date	maintenanceDate
+ m	aintenanceNote[01]:CharacterString	maintenanceNote
+ gra	aphicOverview[01]:MD_BrowseGraphic	When THUMB is set

STD-DP-12-010

21 November 2014

+ fileName[1]:CharacterString + fileDescription[1]:CharacterString + graphicOverview[0..*]:MD BrowseGraphic + fileName[1]:CharacterString + fileDescription[1]:CharacterString + resourceFormat[0..1]:MD Format + descriptiveKeywords[0..1]:MD Keywords + descriptiveKeywords[0..*]:MD_Keywords + resourceSpecificUsage[0..*]:MD Usage + specificUsage[1]:CharacterString + userDeterminedLimitations[0..1]:CharacterString + userContactInfo[1]:CI ResponsibleParty + resourceConstraints[0..*]:MD_SecurityConstraints + resourceConstraints[0..*]:NGMP Constraints + useLimitation[0..1]:CharacterString + releasability[1]:NGMP_Releasability + addressee[0..*]:CI ResponsibleParty + organisationName[1]:CharacterString + role[1]:CI RoleCode + statement[1]:NGMP AccessibilityLevelCode + resourceConstraints[0..*]:MD Constraints + useLimitation[0..*]:CharacterString + resourceConstraints[0..*]:MD LegalConstraints + spatialRepresentationType[0..1]:MD SpatialRepresentationTypeCode + spatialResolution[0..1]:MD Resolution + distance[1]:Distance + spatialResolution[0..*]:MD Resolution + equivalentScale[1]:MD_RepresentativeFraction + denominator[1]:Integer + language[1..*]:LanguageCode + characterSet[1..*]:MD CharacterSetCode + topicCategory[1..*]:MD_TopicCategoryCode + environmentDescription[0..1]:CharacterString + extent[0..*]:EX_Extent + description[0..1]:CharacterString + geographicElement[0..*]:EX GeographicBoundingBox + westBoundLongitude[1]:Decimal + eastBoundLongitude[1]:Decimal + southBoundLatitude[1]:Decimal + northBoundLatitude[1]:Decimal + geographicElement[0..*]:EX_GeographicDescription + geographicIdentifier[1]:MD Identifier

THUMB thumbnail **GPHICS** (for each) name description RSFMT (when set) - See Format When DGITYP is set -See Geospatial Information Type and Note 3 When RSGFLV is set -See Resource Georeferencing Level and Note 3 When RSPREF is set -See Resource Representation Form and Note 3 When RSDTLVL is set - See Resource Data Level and Note 3 When **RSTHEME** is set -See Resource Theme and Note 3 RSKWDS (for each) - See Resource Keyword Set and Note 3 RSSPUS (for each) name limitation (when set) userContact - See Note 15 RSSCST (when set) - See Security Constraints and Note 4 RSREL (for each) statementExtension For each addressee addressee user statement - See Note 14 For each **RSUSE RSUSE** RSLCST (for each) - See Legal Constraints **RSRPTP** When RSGSD is set - See Note 8 RSGSD - See Note 13 When RSSCALE is set - See Note 8 RSSCALE RSLOC.language (for each) - See Note 9 RSLOC.encoding (for each) **RSTOPIC** (for each) - Default is imageryBaseMapsEarthCover **RSENVD** RSEXT (for each) - See Note 5 description boundingBox - See Note 6 west - Default is -180 east - Default is 180 south - Default is -90 north - Default is 90 For each geogld geogld - See Note 7

- + code[1]:CharacterString
- + codeSpace[0..1]:CharacterString
- + geographicElement[0..1]:EX_BoundingPolygon
- + polygon[1]:GM_Surface
- + temporalElement[0..*]:EX_TemporalExtent
- + extent[1]:TM_Primitive
- + verticalElement[0..1]:EX_VerticalExtent
- + minimumValue[1]:Real
- + maximumValue[1]:Real
- + verticalCRS[1]:SC_CRS
- + supplementalInformation[0..1]:CharacterString

Notes:

1. There may be many instances of the date property with different date types including publication, revision or creation. The order of these instances is not fixed.

code

namespace

verticalExtent

minz

maxz

RSREM

boundingPolygon - See Note 6

temporalExtent - See Note 11

For each temporalExtent - See Note 10

http://www.opengis.net/def/crs/EPSG/0/4979

exterior - See Note 12

- There may be many instances of the identifier property corresponding to RSSHNA, RSID or identifiers out of DMF scope. The one corresponding to RSSHNA is the first one for which the codeSpace value matches RSSERI.
- 3. There may be many instances of the descriptiveKeywords property providing keywords from different thesauri. The order of these instances is not fixed.
- 4. There may be many instances of the resourceConstraints property. The order of these instances is not fixed.
- 5. Except for non-geographic data and loose services, one of boundingBox or geogld is mandatory.
- 6. Each boundingBox corresponds to a dataset subregion which implies that each boundingBox should be implemented as an instance of the extent property, possibly with the instances of geogld and boundingPolygon corresponding to the same subregion. For similar reasons, each boundingPolygon should be implemented as an instance of the extent property.
- 7. By default, each geogld is implemented as a dedicated extent, but it is acceptable to group many geogld in a single extent possibly with other metadata elements (method, boundingPolygon, ...)
- 8. There may be many instances of the spatialResolution property providing either equivalent scales or ground sample distances. The order of these instances is not fixed, but only the first instance of the ground sample distance is in the scope of DMF.
- 9. The language property can be defaulted to the value of the Metadata Language when the resource does not contain textual information.
- 10. There may be different instances of temporalElement defining the temporal extent of the resource. By default, they are in a single instance of extent, but they may also be in different instances of extent, one of them possibly handling the geographic bounding box.
- 11. Start and end properties of Temporal Extent are instantiated as TM_Instant. If both are defined, a TM_Period instance links the beginning and ending TM_Instant.
- 12. The srsName attribute is instantiated using the crs element.
- 13. Units of measures are implemented in the ISO metadata by reference to a unit of measure register. The URL of the reference can be derived from the codelist value of the DMF Property. See <u>Additional Instructions</u>
- 14. Default value for this element should be set by the implementer's security policy.
- 15. Default values are role=user and organisationName=undefined

6.2.3.4 Service Identification

A Service Identification is an instance of srv:SV_ServiceIdentification or one of its subclasses.

+ citation[1]:CI_Citation	
+ title[1]:CharacterString	RSTITLE - Default is To be determined
+ alternateTitle[01]:CharacterString	RSALT (when set)
+ date[1*]:CI_Date	RSDATE (for each) - See Note 1
+ date[1]:Date	date - Default is <u>9999</u>
+ dateType[1]:CI_DateTypeCode	dateType - Default is publication

+ edition[0..1]:CharacterString RSED (when set) - See Note 1 + editionDate[0..1]:CharacterString **RSEDDAT** (when set) + identifier[0..*]:MD Identifier RSID (for each) + code[1]:CharacterString code + codeSpace[0..1]:CharacterString namespace + abstract[1]:CharacterString RSABSTR - Default is To be determined + purpose[0..1]:CharacterString RSPURP (when set) + status[0..1]:MD ProgressCode **RSSTAT** (when set) RSRPTY (for each) - See Responsible Party + pointOfContact[0..*]:CI ResponsibleParty RSMTNC (when maintenanceFrequency is set) + resourceMaintenance[0..1]:MD MaintenanceInformation + maintenanceAndUpdateFrequency[1]:MD MaintenanceFrequencyCode maintenanceFrequency - Default is unknown + dateOfNextUpdate[0..1]:Date maintenanceDate maintenanceNote + maintenanceNote[0..1]:CharacterString + graphicOverview[0..1]:MD_BrowseGraphic When THUMB is set + fileName[1]:CharacterString THUMB + fileDescription[0..1]:CharacterString thumbnail + graphicOverview[0..*]:MD_BrowseGraphic **GPHICS** (for each) + fileName[1]:CharacterString name + fileDescription[0..1]:CharacterString description + descriptiveKeywords[0..*]:MD Keywords RSKWDS (for each) - See Resource Keyword Set and Note 2 + resourceSpecificUsage[0..*]:MD Usage **RSSPUS** (for each) + specificUsage[1]:CharacterString name + userDeterminedLimitations[0..1]:CharacterString limitation (when set) userContact - See Responsible Party and Note + userContactInfo[1]:CI ResponsibleParty 10 + resourceConstraints[0..*]:MD_SecurityConstraints RSSCST (when set) - See Security Constraints and Note 3 + resourceConstraints[0..*]:NGMP Constraints RSREL (for each) + useLimitation[0..1]:CharacterString statementExtension + releasability[1]:NGMP_Releasability + addressee[0..*]:CI ResponsibleParty For each addressee + organisationName[1]:CharacterString addressee + role[1]:CI RoleCode user + statement[1]:NGMP AccessibilityLevelCode statement - See Note 12 + resourceConstraints[0..*]:MD_Constraints For each **RSUSE** + useLimitation[0..*]:CharacterString RSUSE + resourceConstraints[0..*]:MD LegalConstraints RSLCST (for each) - See Legal Constraints SRTYPE - Default is unknown + serviceType[1]:GenericName + serviceTypeVersion[1]:CharacterString SRTVER - Default is unknown For each RSEXT - See Note 4 + extent[0..*]:EX Extent + description[0..1]:CharacterString description + geographicElement[0..*]:EX GeographicBoundingBox boundingBox - See Note 4 + westBoundLongitude[1]:Decimal west - Default is -180 + eastBoundLongitude[1]:Decimal east - Default is 180 + southBoundLatitude[1]:Decimal south - Default is -90 north - Default is 90 + northBoundLatitude[1]:Decimal + geographicElement[0..1]:EX GeographicDescription For each geogld - See Note 5 + geographicIdentifier[1]:MD Identifier geogld + code[1]:CharacterString code + codeSpace[0..1]:CharacterString namespace + geographicElement[0..1]:EX_BoundingPolygon boundingPolygon - See Note 4 + polygon[1]:GM_Surface exterior - See Note 8 + temporalElement[0..*]:EX TemporalExtent For each temporalExtent - See Note 6

+ extent[1]:TM_Primitive	temporalExtent - See Note 7
+ verticalElement[01]:EX_VerticalExtent	<u>verticalExtent</u>
+ minimumValue[1]:Real	minz
+ maximumValue[1]:Real	maxz
+ verticalCRS[1]:SC_CRS	http://www.opengis.net/def/crs/EPSG/0/4326
+ couplingType[1]:SV_CouplingType	SRCPLING - Default is loose
+ coupledResource[0*]:SV_CoupledResource	SRCORS (for each) - See Service Coupling
+ operatesOn[0*]:MD_DataIdentification	SROPRS (for each) - See Note 9
+ containsOperation[1*]:SV_OperationMetadata	SROPER (for each)
+ operationName[1]:CharacterString	<u>opName</u> - Default is <u>unknown</u>
+ DCP[1*]:DCPList	platform (for each) - Default is WebServices
+ connectPoint[1*]:CI_OnlineResource	connectPoint (for each) - See Online Location
	and Note <u>11</u>

Notes:

- 1. There may be many instances of the date property with different date types including publication, revision or creation. The order of these instances is not fixed.
- 2. There may be many instances of the descriptiveKeywords property providing keywords from different thesaurus. The order of these instances is not fixed.
- 3. There may be many instances of the resourceConstraints property. The order of these instances is not fixed.
- 4. Except for non-geographic data and loose services, one of boundingBox and geogld is mandatory. Each boundingBox corresponds to a dataset subregion which implies that each boundingBox should be implemented as an instance of the extent property, possibly with the instances of geogld and boundingPolygon corresponding to the same subregion. For the same reasons, each boundingPolygon should be implemented as an instance of the extent property.
- 5. By default, each geogld is implemented as a dedicated extent, but it is acceptable to group many geogld in a single extent possibly with other metadata elements (boundingBox, boundingPolygon, ...)
- 6. There may be different instances of temporalElement defining the temporal extent of the resource. By default, they are in a single instance of extent, but they may also be in different instances of extent, one of them possibly handling the geographic bounding box.
- 7. Start and end properties of Temporal Extent are instantiated as TM_Instant. If both are defined, a TM_Period instance links the beginning and ending TM_Instant.
- 8. The srsName attribute is instantiated using the crs element.
- 9. The domain value of SROPRS is the URI of the metadata of the dataset on which the service operates.
- 10. Default values are role=user and organisationName=undefined
- 11. The value may be defaulted to one instance of RSONLLC.
- 12. Default value for this element should be set by the implementer's security policy.

6.2.3.5 Quality Information

A Quality Information is an instance of gmd:DQ_DataQuality or one of its subclasses.

+ scope[1]:DQ_Scope	
+ level[1]:MD_ScopeCode	RSTYPE
+ levelDescription[01]:MD_ScopeDescription	When <u>RSTYPE</u> is not equal to dataset
+ other[1]:CharacterString	RSTYPN
+ extent[0]:EX_Extent	
+ report[0*]:DQ_Element	RSRQR (for each) (when set) - See Regulated Quality
	Report and Note 1
+ report[0*]:DQ_Element	RSUQR (for each) (when set) - See Unspecified Quality
	Report and Note 1
+ report[01]:DQ_DomainConsistency	When <u>RSPSPC</u> is set
+ nameOfMeasure[01]:CharacterString	Product specification compliancy

- + measureDescription[0..1]:CharacterString
- + result[0..1]:DQ_ConformanceResult
- + specification[1]:CI_Citation
- + explanation[1]:CharacterString
- + pass[1]:Boolean
- + lineage[1]:LI_Lineage
- + statement[1]:CharacterString
- + processStep[0..*]:LI_ProcessStep
- + description[1]:CharacterString
- + rationale[0..1]:CharacterString
- + dateTime[0..1]:DateTime
- + processor[0..*]:Cl_ResponsibleParty
- + source[0..*]:LI_Source
- + description[0..1]:CharacterString
- + scaleDenominator[0..1]:MD_RepresentativeFraction
- + denominator[1]:Integer
- + sourceExtent[0..*]:EX_Extent
- + sourceCitation[0..1]:CI Citation
- + resolution[0..1]:LE NominalResolution
- + groundResolution[1]:Distance

Notes:

This describes the product specification the resource is conformant to.

RSPSPC - See Citation

Product specification true

RSLING - Default is <u>To be determined</u> <u>RSPRST</u> (for each) description <u>rationale</u> (when set) date <u>processor</u> - See <u>Responsible Party</u> <u>RSSRC</u> (for each) description (when set)

equivalentScale

<u>extent</u> (for each) citation (when set) - See <u>Citation</u> When <u>distance</u> is set <u>distance</u> - See Note <u>2</u>

- 1. DQ_Element is an abstract class. It has to be instantiated through one of its concrete subclasses. The appropriate subclass depends on the quality criteria concerned by the quality measure. For the unspecified quality report, the value of RSUQR.qualityElement has to be used to declare the concrete subclass used (for exemple DQ_CompletenessOmission shall be used instead of DQ_Element, the default one is DQ_ConceptualConsistency). For regulated quality, the registered measures precise which data quality element is to be used.
- 2. Units of measures are implemented in the ISO metadata by reference to a unit of measure register. The URL of the reference can be derived from the codelist value of the DMF Property. See <u>Additional Instructions</u>

6.2.3.6 Regulated Quality Report

A Regulated Quality Report is an instance of one subclass of gmd:DQ_Element.

Its property instances are described below:

+ measureIdentification[1]:MD_Identifier	identifier
+ code[1]:CharacterString	<u>code</u>
+ codeSpace[01]:CharacterString	namespace
+ evaluationMethodDescription[01]:CharacterString	method
+ result[01]:DQ_ConformanceResult	cnfResult (when set) - See Conformance Result and Note 1
+ result[01]:DQ_QuantitativeResult	When descResult is set - See Descriptive Result and Note 1
+ result[01]:DQ_QuantitativeResult	qtyResult (when set) - See Quantitative Result and Note 1
+ result[01]:QE_CoverageResult	covResult (when set) - See Coverage Result and Note 1
Notes:	

1. There shall be one or two results. When there are two, there shall be at least one conformance result.

6.2.3.7 Unspecified Quality Report

An Unspecified Quality Report is an instance of one subclass of gmd:DQ_Element.

+ nameOfMeasure[01]:CharacterString	measureName
+ measureDescription[01]:CharacterString	measureDescription
+ evaluationMethodDescription[01]:CharacterString	method
+ result[01]:DQ_ConformanceResult	cnfResult (when set) - See Conformance Result and Note 1
+ result[01]:DQ_QuantitativeResult	When descResult is set - See Descriptive Result and Note 1
+ result[01]:DQ_QuantitativeResult	qtyResult (when set) - See Quantitative Result and Note 1
+ result[01]:QE_CoverageResult	covResult (when set) - See Coverage Result and Note 1
Notes:	

1. There shall be one or two results. When there are two, there shall be at least one conformance result.

6.2.3.8 Conformance Result

A Conformance Result is an instance of gmd:DQ_ConformanceResult or one of its subclasses.

Its property instances are described below:

+ specification[1]:CI_Citation + explanation[1]:CharacterString + pass[1]:Boolean <u>specification</u> - See <u>Citation</u> <u>explanation</u> - Default is <u>See the referenced specification</u> <u>conformance</u>

6.2.3.9 Descriptive Result

A Descriptive Result is an instance of gmd:DQ_QuantitativeResult or one of its subclasses.

Its property instances are described below:

+ valueType[1]:RecordType	xs:string	J
+ valueUnit[1]:UnitOfMeasure	unity	
+ value[1]:Record	descRes	ult

6.2.3.10 Quantitative Result

A Quantitative Result is an instance of gmd:DQ_QuantitativeResult or one of its subclasses.

Its property instances are described below:

+ valueType[1]:RecordType

+ valueUnit[1]:UnitOfMeasure

+ value[1]:Record

Notes:

- The value of the metadata element depends on the type of the DMF result property. The value of the metadata element is the name of the concept implementing this DMF type and the xlink:href shall refer to the XML Schema Implementation of the concept. See <u>Annex H</u> for examples.
- 2. Units of measures are implemented in the ISO metadata by reference to a unit of measure register. The URL of the reference can be derived from the codelist value of the unit DMF Property. See <u>Additional Instructions</u>

6.2.3.11 Coverage Result

A Coverage Result is an instance of gmi:QE_CoverageResult or one of its subclasses.

Its property instances are described below:

See Note <u>1</u> unit - See Note <u>2</u> result

+ spatialRepresentationType[01]:MD_SpatialRepresentationTypeCode	vector (when <u>geometry</u> is set)
+ spatialRepresentationType[01]:MD_SpatialRepresentationTypeCode	grid (when <u>geometry</u> is not set)
+ resultFile[1]:MX_DataFile	file
+ resultSpatialRepresentation[01]:MD_VectorSpatialRepresentation	When <u>geometry</u> is set
+ geometricObjects[01]:MD_GeometricObjects	
+ geometricObjectType[1]:MD_GeometricObjectTypeCode	<u>geometry</u>
+ resultSpatialRepresentation[01]:MD_GridSpatialRepresentation	gridRep (when gridLocation is not set) - Se
	Grid Spatial Representation
+ resultSpatialRepresentation[01]:MD_Georectified	gridRep (when gridLocation is set) - Se
	Georectified Grid Parameters
+ resultContentDescription[1]:MD_CoverageDescription	content - See Coverage Description
+ resultFormat[1]:MD_Format	format - See Format

A Distribution Information is an instance of gmd:MD_Distribution or one of its subclasses.

Its property instances are described below:

Distribution Information

+ distributionFormat[1..*]:MD_Format

+ transferOptions[0..1]:MD_DigitalTransferOptions

+ unitsOfDistribution[0..1]:CharacterString

+ transferSize[0..1]:Real

+ onLine[0..*]:CI OnlineResource

+ transferOptions[0..*]:MD DigitalTransferOptions

+ offLine[0..1]:MD_Medium

 RSDFMT (for each) - See Format

 See Note 1

 RSUD (when set)

 RSTS (when set)

 RSONLLC (for each) - See Online Location

 For each RSOFDM

 RSOFDM (when set) - See Medium

Notes:

6.2.3.12

1. By default, all instances of RSONLLC, RSUD and RSTS are provided in a single instance of gmd:transferOptions, but they may occur in different instances. If RSUD or RSTS is repeated, only the first occurrence is taken into account.

6.2.3.13 Online Location

An Online Location is an instance of gmd:CI_OnlineResource or one of its subclasses.

Its property instances are described below:

+ linkage[1]:URL location + function[0..1]:CI_OnLineFunctionCode <u>function</u>

6.2.3.14 Medium

A Medium is an instance of gmd:MD_Medium or one of its subclasses.

Its property instances are described below:

+ name[1]:MD_MediumNameCode	name
+ volumes[01]:Integer	volume

6.2.3.15 Responsible Party

A Responsible Party is an instance of gmd:CI_ResponsibleParty or one of its subclasses.

Its property instances are described below:

+ individualName[01]:CharacterString	party.name (when set) - See Note 1
+ organisationName[01]:CharacterString	party.orgName (when set) - See Note 1
+ positionName[01]:CharacterString	party.position (when set) - See Note 1
+ contactInfo[01]:CI_Contact	
+ phone[01]:CI_Telephone	
+ voice[0*]:CharacterString	party.phone (for each)
+ facsimile[0*]:CharacterString	party.fax (for each)
+ address[01]:CI_Address	
+ deliveryPoint[0*]:CharacterString	party.address (for each)
+ city[01]:CharacterString	party.city (when set)
+ administrativeArea[01]:CharacterString	party.administrativeArea
+ postalCode[01]:CharacterString	party.postalCode
+ country[01]:CharacterString	party.country
+ electronicMailAddress[0*]:CharacterString	<u>party.email</u> (for each)
+ role[1]:Cl_RoleCode	<u>role</u>

Notes:

1. At least one of party.name, party.orgName and party.position has to be provided for ISO compliance.

6.2.3.16 Geospatial Information Type

A Geospatial Information Type is an instance of gmd:MD_Keywords or one of its subclasses.

Its property instances are described below:

+ keyword[1]:NGMP_GeospatialInformationTypeCode	DGITYP
+ thesaurusName[1]:CI_Citation	
+ title[1]:CharacterString	NGMP_GeospatialInformationTypeCode
+ date[1]:CI_Date	
+ date[1]:Date	2011-09-16
+ dateType[1]:CI_DateTypeCode	creation

6.2.3.17 Resource Georeferencing Level

A Resource Georeferencing Level is an instance of gmd:MD_Keywords or one of its subclasses.

Its property instances are described below:

+ keyword[1]:NGMP_GeoreferencingLevelCode	<u>RSGFLV</u>
+ thesaurusName[1]:CI_Citation	
+ title[1]:CharacterString	NGMP_GeoreferencingLevelCode
+ date[1]:Cl_Date	
+ date[1]:Date	2011-09-16
+ dateType[1]:CI_DateTypeCode	creation

6.2.3.18 Resource Representation Form

A Resource Representation Form is an instance of gmd:MD_Keywords or one of its subclasses.

+ keyword[1]:NGMP_RepresentationFormCode	<u>RSPREF</u>
+ thesaurusName[1]:CI_Citation	
+ title[1]:CharacterString	NGMP_RepresentationFormCode
+ date[1]:CI_Date	
+ date[1]:Date	2011-09-16
+ dateType[1]:CI_DateTypeCode	creation

6.2.3.19 Resource Data Level

A Resource Data Level is an instance of gmd:MD_Keywords or one of its subclasses.

Its property instances are described below:

+ keyword[1]:NGMP_DataLevelCode	<u>RSDTLVL</u>
+ thesaurusName[1]:CI_Citation	
+ title[1]:CharacterString	NGMP_DataLevelCode
+ date[1]:CI_Date	
+ date[1]:Date	2011-09-16
+ dateType[1]:CI_DateTypeCode	creation

6.2.3.20 Resource Theme

A Resource Theme is an instance of gmd:MD_Keywords or one of its subclasses.

Its property instances are described below:

+ keyword[1*]:NGMP_ThematicCode	RSTHEME (for each)
+ thesaurusName[1]:CI_Citation	
+ title[1]:CharacterString	NGMP_ThematicCode
+ date[1]:CI_Date	
+ date[1]:Date	2011-09-16
+ dateType[1]:CI_DateTypeCode	creation

6.2.3.21 Resource Keyword Set

Resource Keyword Set is implemented through a single instance of gmd:MD_Keywords or one of its subclasses.

Its property instances are described below:

+ keyword[1*]:CharacterString	keyword (for each)
+ thesaurusName[1]:CI_Citation	thesaurus - See Citation
+ type[01]:MD_KeywordTypeCode	type

6.2.3.22 Legal Constraints

Each set of Legal Constraints is implemented through a single instance of gmd:MD_LegalConstraints or one of its subclasses.

+ useLimitation[0*]:CharacterString	statement (for each)	
-------------------------------------	----------------------	--

+ accessConstraints[01]:MD_RestrictionCode
+ accessConstraints[0*]:MD_RestrictionCode
+ useConstraints[01]:MD_RestrictionCode
+ useConstraints[0*]:MD_RestrictionCode
+ otherConstraints[0*]:CharacterString

otherRestrictions (when <u>other</u> is set) access (for each) otherRestrictions (when <u>other</u> is set) <u>use</u> (for each) other (for each)

6.2.3.23 Security Constraints

Each set of Security Constraints is implemented through a single instance of gmd:MD_SecurityConstraint or one of its subclasses.

Its property instances are described below:

+ useLimitation[0..*]:CharacterString

+ classification[1]:MD ClassificationCode

- + userNote[0..1]:CharacterString
- + classificationSystem[0..1]:CharacterString
- + handlingDescription[0..1]:CharacterString

limitation (for each) <u>level</u> - Default is <u>unclassified</u> <u>note</u> (when set) <u>system</u> - See Note <u>1</u> <u>handling</u> (when set)

Notes:

1. When system type is NATO Body Codelist, classificationSystem is implemented as a NGMP_NatoBodyCode codelist.

6.2.3.24 Citation

Each Citation is implemented through a single instance of gmd:CI_Citation or one of its subclasses.

To implement the location property of DMF Citation using ISO 19115:2003/19139, it is handled through an Anchor.reference.

Its property instances are described below:

+ title[1]:Anchor	title (when <u>Citation.location</u> is set)
+ href[1]:AnyURI	location
+ title[1]:CharacterString	title (when Citation.location is not set)
+ date[1*]:CI_Date	referenceDate (for each)
+ date[1]:Date	date - Default is <u>9999</u>
+ dateType[1]:CI_DateTypeCode	dateType - Default is publication
+ edition[01]:CharacterString	version (when set)
+ identifier[0*]:MD_Identifier	identifier (for each)
+ citedResponsibleParty[01]:CI_ResponsibleParty	citedParty (when set)

6.2.3.25 Format

Each Format is implemented through a single instance of gmd:MD_Format or one of its subclasses.

+ name[1]:CharacterString	citation.title
+ version[1]:CharacterString	citation. <u>version</u>
+ fileDecompressionTechnique[01]:CharacterString	decompression

6.2.3.26 Service Coupling

Each Service Coupling is implemented through a single instance of gmd:SV_CoupledResource or one of its subclasses.

Its property instances are described below:

+ operationName[1]:CharacterString + identifier[1]:CharacterString + ScopedName[0..1]:CodeType

operationName identifier <u>scope</u> - See Note <u>1</u>

Notes:

1. gco:ScopedName is implemented as an XML global element of type gml:CodeType. The suggested Path is expressed with respect to the conceptual model, but there is no gml:CodeType element in the XML. scope.code and scope.namespace are respectively implemented in XML as the value of gco:ScopedName and the value of its codeSpace attribute

6.2.3.27 Coverage Description

Each Coverage Description is implemented through a single instance of gmd:MD_CoverageDescription or one of its subclasses.

Its property instances are described below:

+ attributeDescription[1]:RecordType	Record See Note 1
+ href[1]:CharacterString	urn:dgiwg:xmlns:dmf:1.0:iso- g1:egco:Record See Note 2
+ contentType[1]:MD_CoverageContentTypeCode	<u>contentType</u>
+ dimension[0*]:MD_Band	range (for each)
+ sequenceIdentifier[1]:MemberName	
+ aName[1]:CharacterString	identifier
+ attributeType[1]:CharacterString	type
+ descriptor[01]:CharacterString	descriptor
+ maxValue[01]:Real	maxValue
+ minValue[01]:Real	<u>minValue</u>
+ units[01]:UomLength	units
+ bitsPerValue[01]:Integer	<u>bitsPerValue</u>
+ rangeElementDescription[0*]:MI_RangeElementDescription	<u>specialCell</u>
+ name[1]:CharacterString	name
+ definition[1]:CharacterString	definition
+ rangeElement[1*]:Record	<u>cellValue</u>

Notes:

1. DMF defines a default data type for the implementation of ISO Records: egco:Record. This ISO metadata element is by default referring to this default data type. This reference has no impact on the metadata class as long as there are no special cells in the description of the coverage.

2. xlink:href is instanciated as an XML attribute

6.2.3.28 Georectified Grid Parameters

Each set of Georectified Grid Parameters is implemented through a single instance of gmd:MD_Georectified or one of its subclasses.

+ numberOfDimensions[1]:Integer

- + axisDimensionProperties[1..*]:MD_Dimension
- + dimensionName[1]:MD_DimensionNameTypeCode
- + dimensionSize[1]:Integer
- + resolution[0..1]:Measure
- + cellGeometry[1]:MD_CellGeometryCode
- + transformationParameterAvailability[1]:Boolean
- + checkPointAvailability[1]:Boolean
- + cornerPoints[1..2]:GM Point
- + pointInPixel[1]:MD_PixelOrientationCode

Notes:

1. The srsName attribute is instantiated using the crs element.

6.2.3.29 Grid Spatial Representation

Each set of Grid Spatial Representation is implemented through a single instance of gmd:MD_GridSpatialRepresentation or one of its subclasses.

Its property instances are described below:

+ numberOfDimensions[1]:Integer	cardinality of axisDimensionsProperties
+ axisDimensionProperties[1*]:MD_Dimension	axisDimensionsProperties
+ dimensionName[1]:MD_DimensionNameTypeCode	dimensionName
+ dimensionSize[1]:Integer	dimensionSize
+ resolution[01]:Measure	resolution
+ cellGeometry[1]:MD_CellGeometryCode	<u>cellGeom</u>
+ transformationParameterAvailability[1]:Boolean	true

6.2.3.30 Record

Each set of Record is implemented through a single instance of egco:Record or one of its subclasses.

value - See Note 2

name - See Note 1

Its property instances are described below:

```
+ property[1..*]:ValuePropertyType
```

+ @name[1]:CharacterString

Notes:

1. name is instanciated as an XML attribute.

2. See Additional Instructions for subtypes of gml:ValuePropertyType.

6.2.3.31 Anchor

Each set of Anchor is implemented through a single instance of gmx: Anchor or one of its subclasses.

Its property instances are described below:

+ (metadataElementTitle)[1]:String	value
+ href[01]:AnyURI	reference - See Note 1
Notes:	
1. href is instanciated as an XML attribute.	

cardinality of axisDimensionsProperties

axisDimensionsProperties dimensionName dimensionSize resolution cellGeom true false (when gridLocation is set) gridLocation.cornerPoints - See Note 1 center (when gridLocation is set)

6.2.3.32 Free Text

Each set of Free Text is implemented through a gco:CharacterString and a gmd:PT_FreeText or one of its subclasses.

Its property instances are described below:

+ (metadataElementTitle)[1]:CharacterString + (metadataElementTitle)[0..1]:PT_FreeText + textGroup[0..*]:LocalisedCharacterString + @locale[1]:anyURI <u>Notes:</u> 1. locale is instanciated as an XML attribute. value <u>translation</u> (when set) <u>translation.translatedText</u> (for each) <u>translation.localeId</u> - See Note <u>1</u>

6.2.4 Additional instructions

6.2.4.1 Unit of measures

The representation of the unit of measures in DMF is achieved through a simple list of codes but is not implemented as a codelist in ISO. It is defined as a more complex definition of the unit. Nevertheless, to avoid inconsistent definition of the units of measure when interchanging metadata, it is often implemented by reference, with a reference pointing to a uom register. It has been chosen to implement the unit of measures by reference to a centralized register or repository. In XML, this by reference implementation is achieved through an xlink:href attribute which is expected to contain a Unique Resource Identifier of the resource.

Thus, the interchange of the DMF Metadata elements implies that it relies on a mechanism involving a detailed definition of the unit of measures corresponding to the codes defined in DMF. The value from the UoM Codelist of DMF needs to be transformed to a Unique Resource Identifier pointing to a register of UoM.

At this stage, this URI will point to an OGC register, and then take this form : <u>http://www.opengis.net/def/uom/OGC/1.0/{uom-code}</u>

where {uom-code} is one of the value of the DMF Unit Of Measure Codelist Example :

<gmd:units xlink:href=" http://www.opengis.net/def/uom/OGC/1.0/metre"/>

When a DGIWG registry will be available, another URI scheme will be defined.

Note : The reference to the unit of measure is implemented as a uom attribute in the Distance Type :

<gmd:spatialResolution> <gmd:MD_Resolution> <gmd:distance> <gco:Distance uom="http://www.opengis.net/def/uom/OGC/1.0/metre">15 </gco:Distance> </gmd:distance> </gmd:distance> </gmd:MD_Resolution> </gmd:spatialResolution>

6.2.4.2 Codelists Mapped to Character Strings

Some of the DMF Metadata Elements and Properties having a Codelist Type are mapped to ISO 19115 character string (CharacterString) geographic information metadata elements. Those elements are:

- Core conformance class: Georeferencing Level, Geospatial Information Type, Classification System, Representation Form, the resource Theme.
- NATO Conformance class: Data Level, Releasability.adressee.

Note: For some elements (Classifiation System and Releasability.addressee) an alternative implementation as CharacterString is allowed.

The first method to implement the DMF Codelist is to support the DMF/Specific Conformance Class. Indeed, the DMF/Specific metadata class is associated to a rigorous implementation of the DMF codelist, i.e. to the DMF extension of the ISO metadata standards defining an XML Schema implementation of the DMF Codelist (see Annex C).

Example :

<egco:Codelist codeListValue="georeferenced"

codeList="http://www.dgiwg.org/dmf/core/1.0/codelist/NGMP_GeospatialInformationT ypeCode">http://www.dgiwg.org/dmf/core/1.0/codelist/NGMP_GeospatialInformationT ypeCode/georeferenced</egco:Codelist>

- Req 16. A DMF/Specific candidate Metadata catalogue shall be able to implement the DMF extension of the ISO metadata standards, i.e. to use the DMF XML Schema implementation of the DMF Codelists defined in Annex C instead of the default character string implementation. The DMF catalogue should then show the human readable values provided in DMF vocabulary.
- Req 17. A DMF/Specific candidate Metadata set shall implement the DMF extension of the ISO metadata standards each time it is applicable.

The second method to implement the elements is to implement them as CharacterString, as it is usually done in ISO.

Then the implementation is based on:

- a URI scheme of the codelists and their values, and
- the use of the URI as the value of the geographic information metadata element.

The value of the code list needs to be transformed to a URI with the following scheme :

http://www.dgiwg.org/dmf/{req-class}/1.0/codelist/{codelist-id}/{codelist-value}

where:

•{codelist-id} is the DMF identifier of the codelist;

- •{codelist-value} is the code corresponding to the codelist-value;
- •{req-class} is the metadata class to which the codelist and their value pertains;

Note: The DMF Extension of ISO metadata standards provides additional XML attributes for a standard management of codelists, but the textual value of the XML element shall conform to the DMF Codelist URI Scheme for both DMF CodeList and CharacterString implementations.

This alternative enables standard metadata implementations to manage DMF Metadata Sets.

Example:

<keyword>http://www.dgiwg.org/dmf/core/1.0/codelist/NGMP_GeospatialInformationT ypeCode/georeferenced</keyword>

- Req 18. Any Candidate Metadata Catalogue shall be able to implement the DMF Codelist URI Scheme for a DMF Metadata Element or Property Codelist mapped to an ISO 19115/ISO 19139 character string metadata element. The DMF catalogue shall show the values as they are defined in DMF vocabulary.
- Req 19. In a candidate DMF Metadata Set, any value of ISO 19115/ISO 19139 CharacterString metadata element mapped to a DMF Codelist shall conform to the DMF Codelist URI Scheme.

6.2.4.3 Use of nilReason attribute

ISO/TS 19139 provides a means for indicating that the contents of an element may be unknown, inapplicable, missing or withheld, through the use of the gco:nilReason attribute. However, this mechanism does not make the metadata file compliant with ISO 19115.

Consequently, the use of nilReason is not conformant with DMF. Default values have been provided to avoid missing mandatory elements. For non-mandatory elements, the best practice is not to instanciate the XML element when it is unknown/inapplicalble/missing/withheld.

6.2.4.4 Record implementation

A record is composed of several properties. Each of them contains a name and a value. The value of the property can have different types depending on the element to be expressed.

Here are the types available:

Scalar values:

• gml:Boolean

• gml:Category: A gml:Category has an optional XML attribute codeSpace, whose value is a URI which identifies a dictionary, codelist or authority for the term.

gml:Count

• gml:Quantity: An XML attribute uom ("unit of measure") is required, whose value is a URI which identifies the definition of a ratio scale or units by which the numeric value shall be multiplied, or an interval or position scale on which the value occurs.

Scalar values list:

- gml:BooleanList
- gml:CategoryList
- gml:CountList
- gml:QuantityList

Composite value:

• gml:CompositeValue: gml:CompositeValue is an aggregate value built from other values. It contains zero or an arbitrary number of gml:valueComponent elements, and zero or one gml:valueComponents property elements. It may be used for strongly coupled aggregates (vectors, tensors) or for arbitrary collections of values.

• gml:ValueArray: A Value Array is used for homogeneous arrays of primitive and aggregate values. The member values may be scalars, composites, arrays or lists. ValueArray has the same content model as CompositeValue, but the member values shall be homogeneous. The element declaration contains a Schematron constraint which expresses this restriction precisely. Since the members are homogeneous, the gml:referenceSystem (uom, codeSpace) may be specified on the gml:ValueArray itself and inherited by all the members if desired.

- gml:CategoryExtent
- gml:CountExtent
- gml:QuantityExtent

Geometries:

- gml:MultiGeometry
- gml:MultiPoint

- gml:MultiCurve
- gml:MultiSurface
- gml:MultiSolid
- gml:Point
- gml:LineString
- gml:CompositeCurve
- gml:Curve
- gml:OrientableCurve
- gml:Polygon
- gml:CompositeSurface
- gml:Surface
- gml:PolyhedralSurface
- gml:TriangulatedSurface
- gml:Tin
- gml:OrientableSurface
- gml:CompositeSolid
- gml:Solid
- gml:GeometricComplex

Implicit geometries

- gml:Grid
- gml:RectifiedGrid

Time

- gml:TimeInstant
- gml:TimePeriod
- gml:TimeNode
- gml:TimeEdge
- gml:TimeTopologyComplex

6.2.4.5 FreeText implementation

The FreeText implementation allows implementing a text in the default language and in any other language. Here is an example of a FreeText implementation:

<gmd:abstract xsi:type="gmd:PT_FreeText_PropertyType">

<gco:CharacterString>On this topographic map, the natural and man-made features existing on the earth are represented with cartographic symbols in accordance with plotting scale and the topography is represented with 10 meters-interval contours.

</gco:CharacterString>

<gmd:PT_FreeText>

<gmd:textGroup>

<gmd:LocalisedCharacterString locale="#locale_tur">Topoğrafik haritada, çizim ölçeğine uygun olarak; arazide mevcut doğal ve yapay detaylar kartoğrafik sembollerle, yeryüzü şekilleri (topoğrafyası) 10 metre aralıklı eş yükseklik eğrileri ile gösterilmiştir.

```
</gmd:LocalisedCharacterString>
</gmd:textGroup>
</gmd:PT_FreeText>
</gmd:abstract>
<!-- MDTLOC -->
<gmd:locale>
<gmd:PT_Locale id="locale_tur">
<gmd:languageCode>
<gmd:LanguageCode>
codeListValue="tur">tur
</gmd:LanguageCode>
</gmd:LanguageCode>
```

codeList="../ngmpCodelists.xml#LanguageCode"

6.2.5 DMF SPECIFIC CONSTRAINTS

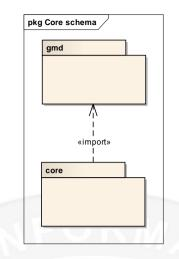
- SC01 MD_Metadata.language is mandatory;
- SC02 MD_Metadata.characterSet is mandatory and fixed to utf8
- **SC03** MD_Metadata.hierarchyLevel is mandatory
- SC04 MD_Metadata.standardName is mandatory.
- SC05MD_Metadata.standardVersion is mandatory.
- SC06 When RSTYPE is not nonGeographicDataset or service, there shall be at least one instance of
 - identificationInfo[1]/*/extent defining the geographic location of the resource as a
 - geographic bounding box (i.e. an instance of EX_GeographicBoundingBox) or a
 - geographic identifier(i.e. an instance of EX_GeographicDescription).
- SC07 identificationInfo[1]/*/characterSet is mandatory;
- SC08 SV_ServiceIdentification.serviceTypeVersion is mandatory;
- SC09 LI_Lineage.statement is mandatory;
- **SC10** MD_Distribution.distributionFormat is mandatory;
- SC11 MD_DigitalTransferOptions.onLine is mandatory for services;
- SC12 MD_Metadata.fileIdentifier is mandatory when the metadata is used in a catalogue;
- SC13 MD_Keywords.thesaurusName is mandatory, when a Keyword is collected;
- SC14 MD_FeatureCatalogueDescription.complianceCode is mandatory, when a Feature Catalogue information is given;
- SC15 MD_BrowseGraphic.fileDescription is mandatory, when a graphic illustration of the resource is provided;
- SC16 MD_SecurityConstraints.classificationSystem is mandated in a context of international exchange, when a Security Constraint information is given;
- SC17 Resource Format should be used only if different from Resource Distribution Format;

6.2.6 IMPLEMENTATION

The XSD schemas that should be used for the implementation of DMF metadata according to the first generation of ISO standards are described below.

Two different profiles are defined (see Annex F for more explanation). In order to implement those profiles, it is necessary to import the related schemas, including generation 1 ISO namespaces and extensions if applicable, by declaring them at the beginning of the XML file using the XML fragment below.

Implementation of the Core profile (see F.1): core.xsd:



<?xml version="1.0" encoding="UTF-8"?>

<xs:schema xmlns:xs="http://www.w3.org/2001/XMLSchema"

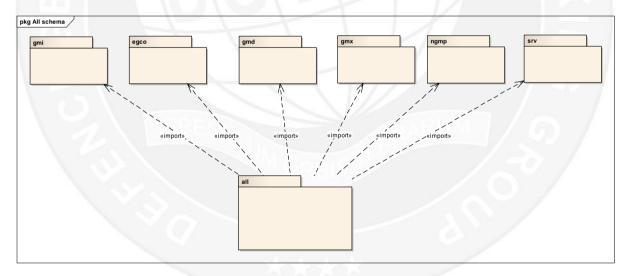
xmlns:xlink="http://www.w3.org/1999/xlink" xmlns:core="urn:dgiwg:xmlns:dmf:1.0:iso-g1:profile:core" xmlns:gco="http://www.isotc211.org/2005/gco" xmlns:gmd="http://www.isotc211.org/2005/gmd" targetNamespace="urn:dgiwg:xmlns:dmf:1.0:iso-g1:profile:core" elementFormDefault="qualified" version="2013-05-24">

<xs:import namespace="http://www.isotc211.org/2005/gmd"</pre>

schemaLocation="http://standards.iso.org/ittf/PubliclyAvailableStandards/ISO_19139_Schemas/gmd/
gmd.xsd"/>

</xs:schema>

Implementation of the All profile (see F.3): all.xsd:



<?xml version="1.0" encoding="UTF-8"?>

<xs:schema xmlns:all="urn:dgiwg:xmlns:dmf:1.0:iso-g1:profile:all"</pre>

xmlns:xs="http://www.w3.org/2001/XMLSchema" xmlns:xlink="http://www.w3.org/1999/xlink" xmlns:gco="http://www.isotc211.org/2005/gco" xmlns:egco="urn:dgiwg:xmlns:dmf:1.0:iso-g1:egco" xmlns:gsr="http://www.isotc211.org/2005/gsr" xmlns:gss="http://www.isotc211.org/2005/gss" xmlns:gts="http://www.isotc211.org/2005/gts" xmlns:gmd="http://www.isotc211.org/2005/gmd" xmlns:gmx="http://www.isotc211.org/2005/gmx" xmlns:srv="http://www.isotc211.org/2005/srv" xmlns:gmi="http://www.isotc211.org/2005/gmx" xmlns:srv="http://www.isotc211.org/2005/srv"

xmlns:ngmp="urn:int:nato:geometoc:geo:metadata:ngmp:1.0"

targetNamespace="urn:dgiwg:xmlns:dmf:1.0:iso-g1:profile:all" elementFormDefault="qualified" version="2013-05-24">

<xs:import namespace="urn:dgiwg:xmlns:dmf:1.0:iso-g1:egco"</p>

schemaLocation="http://www.dgiwg.org/xmlns/dmf/1.0/iso-g1/egco/egco.xsd"/>

<xs:import namespace="http://www.isotc211.org/2005/gmx"

schemaLocation="http://standards.iso.org/ittf/PubliclyAvailableStandards/ISO_19139_Schemas/gmx/gmx.xsd"/>

<xs:import namespace="http://www.isotc211.org/2005/srv"

schemaLocation="http://www.dgiwg.org/xmlns/isotc211/srv/1.0/srv.xsd"/>

<xs:import namespace="http://www.isotc211.org/2005/gmi"

schemaLocation="http://www.dgiwg.org/xmlns/isotc211/gmi/1.0/gmi.xsd"/>

<xs:import namespace="urn:int:nato:geometoc:geo:metadata:ngmp:1.0" schemaLocation=" http://www.dgiwg.org/xmlns/nato/GeoMetOc/metadata/ngmp/1.0/ngmp.xsd"/> </xs:schema>

For any other profile definition, the mapping between metadata classes and XSD schemas is below:

- DMF/Core : gmd.xsd
- DMF/Common : gmd.xsd
- DMF/Services :srv.xsd
- DMF/Data : gmd.xsd
- DMF/Data+ :gmi.xsd
- DMF/NATO : ngmp.xsd
- DMF/Specific : gmx.xsd, egco.xsd

6.3 Mapping between DMF Metadata Elements and the new generation of ISO standards

6.3.1 DMF CLASS 2 PROFILE OF THE NEW GENERATION OF ISO STANDARDS

ISO 19115 has been revised as ISO 19115-1. The service metadata model of 19119 is integrated to the comprehensive ISO 19115-1. The revision also deals with inconsistencies revealed by current implementations. A revision of ISO 19115-2 is also anticipated.

ISO 19157 is the new data quality standard. It includes the data quality UML models previously defined in ISO 19115. ISO 19115-1 needs to be implemented jointly with ISO 19157 to cover the concepts previously incorporated in ISO 19115.

The XML implementation of ISO 19115-1 and ISO 19157 will be documented respectively in ISO 19115-3 and ISO 19157-2. When ISO 19115-2 will be revised, it is anticipated that its XML schema implementation will be documented in ISO 19115-4.

According to ISO 19106, this clause will define a class 2 profile of the different parts of ISO 19115-1 and of ISO 19157.

6.3.2 GENERAL MAPPING

This part will be documented when the necessary ISO standards will be stable.

6.3.3 DETAILED MAPPING

This part will be documented when the necessary ISO standards will be stable.

6.3.4 DMF SPECIFIC CONSTRAINTS

This part will be documented when the necessary ISO standards will be stable.

6.3.5 IMPLEMENTATION

This part will be documented when the necessary ISO standards will be stable.

The XML Schema implementation of the merging generation of standards is intended to be provided with a set of XML Style sheets enabling the transformation of XML Documents compliant with the first generation of standards into XML Documents compliant with the new generation.

Annex A Abstract Test Suite (normative)

A.1 Introduction

This Annex presents the abstract test suite for evaluating conformance to this specification. This abstract test suite contains three test modules:

- a test module for the conformance of a candidate metadata catalog (A.2);
- a test module for the conformance of a candidate metadata profile (A.3).
- a test module for the conformance of a candidate metadata set (A.4).

A.2 Test module on Candidate Metadata Catalogue

This test suite is applicable to candidate metadata catalogues. They can be declared as compliant with DMF only if tests A.2.1 to A.2.12 are satisfied.

A.2.1 Test case: Supported DMF metadata class

1) Test Purpose: Verify that the documentation of a candidate Metadata Catalogue defines the supported DMF metadata classes.

2) Test Method: Inspect the documentation of the catalogue. Pass if the metadata classes are mentioned; fail otherwise.

3) Reference: Req 1

4) Test Type: Basic.

A.2.2 Test case: DMF/Core supported

1) Test Purpose: Verify that the candidate Metadata Catalogue supports the DMF/Core metadata class.

2) Test Method: Inspect the documentation of the catalogue. Pass if the DMF/Core metadata class is mentioned as supported; fail otherwise.

3) Reference: Req 2

4) Test Type: Basic.

A.2.3 Test case: DMF metadata set as output

1) Test Purpose: Verify that the candidate Metadata Catalogue supports at least the one of metadata class as output format.

2) Test Method: Inspect the documentation of the catalogue. Pass if one of the DMF metadata class is supported as output; fail otherwise

3) Reference: Req 3

4) Test Type: Basic.

A.2.4 Test case: DMF metadata element view point

1) Test Purpose: Verify that the metadata element viewpoint defined respects the rules for extending DMF.

2) Test Method: Inspect the documentation of the application schema or profile. Pass if the for each element defined the view (D, E, U, M) is mentioned; fail otherwise

3) Reference: Req 6, Annex B

4) Test Type: Basic.

A.2.5 Test case: Takes into account the DMF metadata element sets in the interactions with the users especially in terms of user interface

1) Test Purpose: Verify that the profile takes into account the DMF metadata element sets in the interactions with the users especially in terms of user interface

2) Test Method: Inspect the user interface of the catalogue. Pass if the elements set are displayed; fail otherwise

3) Reference: Req 7

4) Test Type: Basic.

A.2.6 Test case: Metadata elements of the metadata class

1) Test Purpose: Verify that the candidate Metadata Catalogue is able to manage each of the metadata elements, data types and complex data type properties pertaining to the supported metadata classes.

2) Test Method: For each metadata class supported, inspect the catalogue to check that each element of the metadata class is supported. Pass if it is true; fail otherwise

3) Reference: Req 11

4) Test Type: Basic.

A.2.7 Test case: Input DMF metadata set

1) Test Purpose: Verify that the candidate Metadata Catalogue is at least able to ingest DMF Conformant Metadata Sets, depending on the user requirements.

2) Test Method: Try to load a DMF compliant metadata on the catalogue. Pass if it succeeds; fail otherwise

3) Reference: Req 12

4) Test Type: Basic.

A.2.8 Test case: Output DMF metadata set

1) Test Purpose: Verify that the candidate Metadata Catalogue is at least able to output DMF Conformant Metadata Sets, depending on the user requirements.

2) Test Method: Try to output a DMF compliant metadata on the catalogue. Pass if it succeeds; fail otherwise

3) Reference: Req 12

4) Test Type: Basic.

A.2.9 Test case: Input or output compliant DMF metadata sets.

1) Test Purpose: Verify that the candidate metadata catalogue is able to input compliant DMF metadata sets.

2) Test Method: Try to load a DMF compliant metadata on the catalogue. Pass if it succeeds and all the elements of the metadata are still present; fail otherwise

3) Reference: Req 14

4) Test Type: Basic.

A.2.10 Test case: Output compliant DMF metadata sets.

1) Test Purpose: Verify that the candidate metadata catalogue is able to output compliant DMF metadata sets.

2) Test Method: Try to output a DMF compliant metadata on the catalogue. Pass if it succeeds and all the elements of the metadata are valid; fail otherwise

3) Reference: Req 14

4) Test Type: Basic.

A.2.11 Test case: Implements DMF extension of the ISO standard

1) Test Purpose: Verify that the implementation of the catalog uses the DMF XML schema.

2) Test Method: Inspect the implementation of the catalog. Pass if the DMF XML schema is used; fail otherwise.

3) Reference: Req 16

4) Test Type: Basic.

A.2.12 Test case: Implements DMF CodeList Uri Scheme

1) Test Purpose: Verify that the catalog implements DMF CodeList Uri Scheme or Property CodeList.

2) Test Method: Inspect the implementation of codeLists. Pass if it uses DMF codelists; fail otherwise.

- 3) Reference: Req 18, 6.2.4.2
- 4) Test Type: Basic.

A.3 Test module on Candidate DMF Profile

This test suite is applicable to candidate profiles only. They can be declared as compliant with DMF only if tests A.3.1 and A.3.2 are satisfied.

A.3.1 Test case: Respect the profiling rules

1) Test Purpose: Verify that the candidate Metadata Catalogue respects the profiling rules.

2) Test Method: Inspect the documentation of the application schema or profile. Pass if all the rules mentioned in Annex B are respected; fail otherwise

3) Reference: Req 4

Annex B

4) Test Type: Basic.

A.3.2 Test case: Additionnal metadata class

1) Test Purpose: Verify that if the additional metadata class defined respects the rules for extending DMF.

2) Test Method: Inspect the documentation of the application schema or profile. Pass if the declaration of the additional metadata class respects the rules; fail otherwise

3) Reference: Req 5

4) Test Type: Basic.

A.4 Test module on candidate metadata set

This test suite is applicable to candidate metadata sets. They can be declared as compliant with DMF only if tests A.4.1 to A.4.7 are satisfied.

A.4.1 Test case: Element occurrence

1) Test Purpose: Verify that, within a DMF Metadata Set describing a dataset, dataset series, service, tile, or nonGeographicDataset, each metadata element of the supported metadata classes occur as many times as specified by the cardinality and constraint statements.

2) Test Method: Inspect the metadata set. Pass if the constraints and cardinality are respected; fail otherwise

3) Reference: Req 8

4) Test Type: Basic.

A.4.2 Test case: Complex data types metadata class

1) Test Purpose: Verify that, within a DMF Metadata Set describing a dataset, dataset series, service, tile, or nonGeographicDataset, each instance of a property or metadata element having a complex data type comprise the property instances applicable to the supported metadata classes according to the data type definition.

2) Test Method: Inspect the documentation of the application schema or profile. Pass if the complex data types are valid; fail otherwise

3) Reference: Req 9

4) Test Type: Basic.

A.4.3 Test case: Value domain

1) Test Purpose: Verify that the content of each occurrence of a DMF Metadata Set conform to the value domain (including the data type definition) and description (including the identified constraints) of the metadata element.

2) Test Method: Inspect the documentation of the metadata set. Pass if for each occurrence of metadata set that conforms to the value domain and description of the metadata element in DMF; fail otherwise

3) Reference: Req 10

4) Test Type: Basic.

A.4.4 Test case: Metadata sets consistency

1) Test Purpose: Verify that the candidate DMF Metadata Sets is composed of a set of well-formed XML Documents valid with respect to XML Schemas conformant to the standard encoding of the geographic information concepts defined by ISO. These XML Documents shall also conform to the mappings between the DMF Metadata elements and the geographic information standards defined in clause 6.3.2 and 6.3.3

2) Test Method: Inspect the XML of the metadata set. Pass if the document is well-formed and valid; fail otherwise

3) Reference: Req 13

4) Test Type: Basic.

A.4.5 Test case: Validity of the XML document

- 1) Test Purpose: Verify that the XML document of a candidate Metadata Set meets the applicable DMF specific constraints.
- 2) Test Method: Inspect the XML document. Pass if the specific constraints are met; fail otherwise.

3) Reference: Req 15

4) Test Type: Basic.

A.4.6 Test case: Implements the DMF extension

1) Test Purpose: Verify that the XML document of a candidate Metadata Set implements the DMF extension of the ISO standard if needed.

2) Test Method: Inspect the XML document. Pass if, when needed, the XML extension is used; fail otherwise.

3) Reference: Req 17

4) Test Type: Basic.

A.4.7 Test case: Uses the Codelist URI Scheme

1) Test Purpose: Verify that the XML document of a candidate Metadata Set uses the DMF CodeList URI Scheme when applicable.

2) Test Method: Inspect the XML document. Pass if the DMF CodeList URI Scheme is used when applicable; fail otherwise.3) Reference: Req 19, 6.2.4.24) Test Type: Basic.



Annex B Rules for profiling DMF (normative)

B.1 Basic rules

Rule 1.: A DMF Profile shall define the resource types (e.g. dataset, series, etc.) in the scope of the profile.

Rule 2.: A DMF Profile shall define the applicable metadata class, as well as the applicable metadata elements, types and properties.

Rule 3.: A DMF Profile shall only define what is specific to the profile implementations: restriction of the cardinality, domain of value of a DMF metadata element.

B.2 Creating inherited metadata elements

A DMF profile may specialize a DMF complex metadata element, in order to create a new metadata element. A specialization means that one of the attribute is fixed.

Rule 4.: When an element is specialized, the specialized value shall be compatible with the Value Domain and contraints defined in DMF.

Example: Within the STANAG NGMP, the Resource Custodian is a specialization of DMF Resource Responsible Party : the role is fixed to custodian, and only the organization name is provided. However, the value that is provided shall respect the Domain Value of the DMF complex type, in order to keep the compliancy with DMF.

Rule 5.: The specialized element shall be registered so that it can be reused in other profiles.

A DMF profile may inherit a DMF complex metadata element, in order to create a new metadata element. In this case new values can be added to the element.

Rule 6.: Inherited metadata elements shall be documented (mandatory Identifier, Title, Description, Cardinality, Value Domain, req class, View (D, E, U, M); Optional constraint, default or fixed value).

B.3 Extending DMF

Rule 7.: Any extension of DMF has to be handled in a new metadata class.

A DMF Profile can add a new resource type.

Rule 8.: In this case, it shall specify the DMF Metadata elements applicable to the new resource type, i.e. for each applicable DMF Metadata element, its cardinality, its domain of value, and its specific constraints.

A DMF profile can define new properties of existing DMF Complex Type and implicitly make them applicable to the DMF Metadata elements as part of a profile metadata class.

Rule 9.: In this case, it shall specify for each new property of the complex type, its cardinality, its domain of value and its specific constraints.

A DMF profile can define new codelists.

Rule 10.: Values for this list of codes have to be defined and made accessible to the audience of the profile. As long as the implementation of the new codelist uses either a URI Scheme compatible with the DMF's one or the DMF generic codelist implementation; it is not seen as an extension of DMF. Thus, any extension of the codelist is not seen as an extension of DMF. However, any restriction of

the domain of value or any new constraints applicable to the existing DMF metadata elements have to be expressed as additional requirements in a profile metadata class.

A DMF Profile may define metadata elements which are not in scope with the ISO metadata standards and the DMF/NGMP metadata extensions of ISO 19115.

Rule 11.: In this case, the full documentation of the concepts (conceptual schema, data dictionary, etc) and their XML Schema Implementation shall be made available.

B.4 Registration of DMF metadata profile

Each DMF metadata profile and relative XML schemas shall be registered within the DGIWG. This registration mechanism involves the documentation of the relationship between the DMF and the profile with a set of tables:

- The metadata class table defines the DMF metadata classes in the scope of the profile as well as the profile specific metadata classes and their dependencies.
- The metadata element table defines for each DMF Metadata element, the corresponding profile metadata element (there may be many in case of an inherited metadata element), its cardinality, and inheritance criteria when applicable.

The naming of the profile should follow this template:

urn:dgiwg:metadata:dmf:1.0:profile:name[:version]

where *name* is the name of the template (see Annex F for examples of existing names) and *version* is the version of the profile, if any.



Annex C DMF Extensions of ISO 19115 (normative)

C.1 Conceptual schema

C.1.1 Overview

As depicted in Figure 1, the DMF Extensions of ISO 19115 comprised of a generic implementation of records and a generic implementation of codelists.

They are defined in an egco (extended gco) namespace.

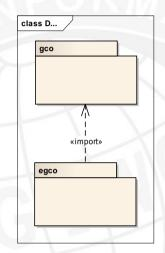


Figure 1 – Overview of DMF Extensions of ISO 19115

C.1.2 DMF Record

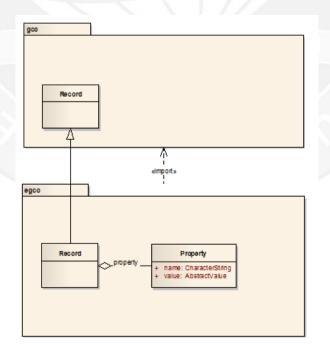


Figure 2 – Overview of DMF Record Extension of ISO 19103

C.1.3 DMF Codelist

The DMF CodeList is implemented in order to avoid the definition of XML Schema types and elements when a codelist needs to be defined and used in order to specify the domain of value of a metadata element or property.

A generic CodeList element is defined. The codeList attributes links to the urn of the codelist, codeListValue precedes the value in the codeList.

The following lines provide an example of this CodeList element:

<egco:Codelist codeListValue="eng" codeList="urn:dgiwg:metadata:dmf:1.0:codelist:LanguageCode" xmlns:egco="urn:dgiwg:xmlns:dmf:1.0:iso-g1:egco" xmlns:xsi="http://www.w3.org/2001/XMLSchemainstance" xsi:schemaLocation="urn:dgiwg:xmlns:dmf:1.0:iso-g1:egco

http://www.dgiwg.org/xmlns/dmf/1.0/iso-

g1/egco/egco.xsd">urn:dgiwg:metadata:dmf:1.0:codelist:LanguageCode:eng</egco:Codelist>

C.2 Data dictionary

	Name / Role name	Definition	Obligation / Condition	Maximum occurrence	Data type	Domain
1.	Record	Extension of ISO19103 Record.	Use obligation from referencing object	Use maximum occurrence from referencing object	Specified Class (gco:Record)	Lines 2 and ISO 19115 - B.4.3
2.	Role name property	Information about past modifications of the classification	М	N	Association	Property (line 3)
3.	Property	Property of the record	Use obligation from referencing object	Use maximum occurrence from referencing object	Aggregated Class (Record)	Lines 4-5
4.	name	Name of the property.	М	1	Attribute	String
5.	value	Value of the property.	М	1	Class	gco:AbstractObject

C.3 XML Schema Implementation of DMF Extensions of ISO 19115

The DMF extension is composed of one XSD file: egco.xsd

<?xml version="1.0" encoding="UTF-8"?>

<xs:schema xmlns:xs="http://www.w3.org/2001/XMLSchema"

xmlns:xlink="http://www.w3.org/1999/xlink" xmlns:egco="urn:dgiwg:xmlns:dmf:1.0:iso-g1:egco" xmlns:gml="http://www.opengis.net/gml/3.2" xmlns:gco="http://www.isotc211.org/2005/gco" targetNamespace="urn:dgiwg:xmlns:dmf:1.0:iso-g1:egco" elementFormDefault="qualified" version="2013-05-24">

<xs:import namespace="http://www.isotc211.org/2005/gco"</pre>

schemaLocation="http://standards.iso.org/ittf/PubliclyAvailableStandards/ISO_19139_Schemas/gco/g
co.xsd"/>

<xs:import namespace="http://www.opengis.net/gml/3.2"</pre>

schemaLocation="http://standards.iso.org/ittf/PubliclyAvailableStandards/ISO_19136_Schemas/gml/g
ml.xsd"/>

```
<!-- DMF Codelist -->
<xs:element name="Codelist" type="gco:CodeListValue Type">
 <xs:annotation>
 <xs:documentation>This a generic element for the implementation of codelists avoiding the
definition of XML Schema types and elements when a codelist needs to be defined and used in order
to precise the domain of value of a metadata element or property.</xs:documentation>
 </xs:annotation>
</xs:element>
<!--
DMF Record
-->
<xs:complexType name="Record Type">
 <xs:complexContent>
 <xs:extension base="gco:AbstractObject_Type">
  <xs:sequence>
   <xs:element name="property" maxOccurs="unbounded">
   <xs:complexType>
    <xs:complexContent>
    <xs:extension base="gml:ValuePropertyType">
     <xs:attribute name="name" type="xs:string" use="required"/>
    </xs:extension>
    </xs:complexContent>
   </xs:complexType>
   </xs:element>
  </xs:sequence>
 </xs:extension>
 </xs:complexContent>
</xs:complexType>
<!--
.... -->
<xs:element name="Record" type="egco:Record_Type" substitutionGroup="gco:Record"/>
< ---
.... -->
<xs:complexType name="Record_PropertyType">
 <xs:sequence minOccurs="0">
 <xs:element ref="egco:Record"/>
 </xs:sequence>
 <xs:attributeGroup ref="gco:ObjectReference"/>
 <xs:attribute ref="gco:nilReason"/>
</xs:complexType>
</xs:schema>
```

Annex D NGMP Extensions of ISO 19115 (normative)

D.1 Conceptual schema

D.1.1.1 Overview

As depicted in Figure 1, the NGMP Extensions of ISO 19115 comprises an Extension for Military Security Metadata and a set of NGMP Vocabularies.

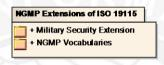


Figure 3 – Overview of NGMP Extensions of ISO 19115

D.1.1.2 Military Security Extension

ISO 19115 conceptual schema is not adequately developed for military context, especially in terms of expression of the security constraints. Figure 4 extends ISO 19115 to support the security requirements of NGMP and more generally of the geospatial military community.

These requirements are:

- Recording of the classification events, i.e. the change applied to the security constraints either when expressing the classification level in a different classification system or when a declassification occurs. The reasons why the modifications have been applied and the responsible organization are preserved.
- Expressing releasability information;
- Providing direction on the conditions of a future declassification or the application of a declassification exemption.

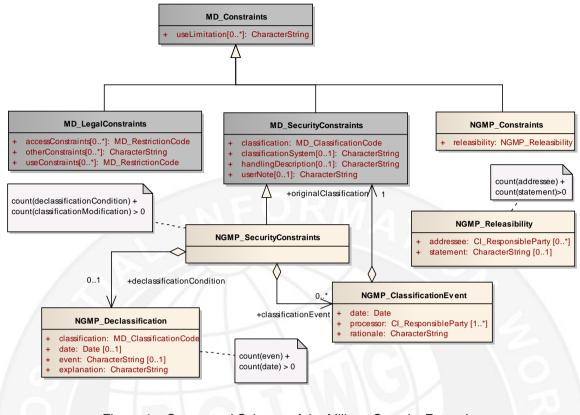


Figure 4 – Conceptual Schema of the Military Security Extension

The concepts depicted in Figure 4 are further detailed in Table 2 of D.2.

D.1.2 NGMP Vocabularies

Some code lists defined in ISO 19115 need extensions to match NATO requirements:

• The following values are added to MD_ProgressCode: latestAvailable, olderAvailable and notReleasable.

Some of the values of ISO 19115 codelists are out of NGMP scope but their use is not forbidden.

Figure 5 extends ISO 19115 to support the needed NGMP Vocabularies

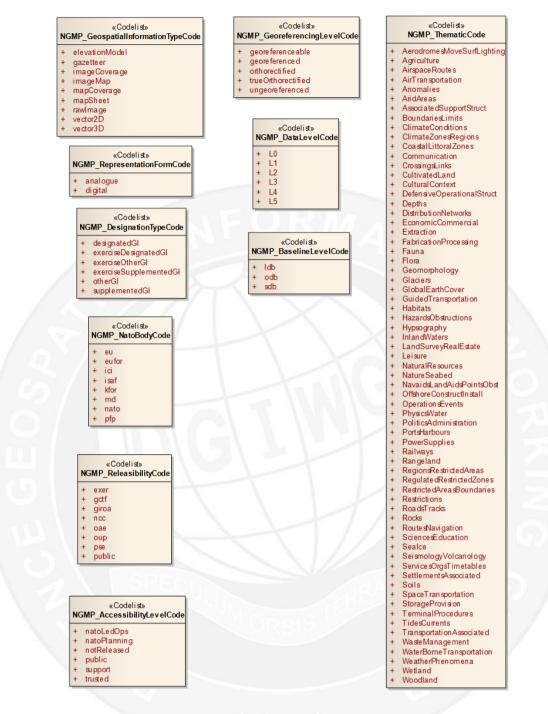


Figure 5 – NGMP Vocabularies

D.2 Data dictionary

D.2.1 Military Security Extension

Table 1 further details the concepts involved in the DMF Security extension of ISO 19115.Table 2 – Security extension Data Dictionnary

	Name / Role name	Definition	Obligation / Condition	Maximum occurrence	Data type	Domain
1.	NGMP_Security Constraints	Military extension of MD_SecurityConstraints	Use obligation from referencing object	Use maximum occurrence from referencing object	Specified Class (MD_Security Constraints)	Lines 2-3 and ISO 19115 - B.2.3
2.	Role name classification Event	Information about past modifications of the classification	C / Mandatory if declassification Condition is not provided?	Ν	Association	NGMP_ Classification Event (line 4)
3.	Role name declassification Condition	Information on the conditions of future declassification or declassification exemption	C / Mandatory if classification Event is not provided?	1	Association	NGMP_ Declassification (line 9)
4.	NGMP_ Classification Event	Information on a past classification modification: reason, responsible organisation and original classification level	Use obligation from referencing object	Use maximum occurrence from referencing object	Aggregated Class (NGMP_Security Constraints)	Lines 5 - 8
5.	date	Date of the classification modification	М	1	Class	Date (ISO 19115 - B.4.2)
6.	Role name original Classification	Original classification information	М	1	Association	MD_Security Constraint (ISO 19115 - B.2.3)
7.	processor	Organisation responsible of the modification	М	N	Class	CI_Responsible Party (ISO 19115 - B.3.2.1)
8	rationale	Reason why the modification have been applied	М	1	CharacterString	Free text
9.	NGMP_ Declassification	Information on the conditions of future declassification or declassification exemption	Use obligation from referencing object	Use maximum occurrence from referencing object	Aggregated Class (NGMP_Security Constraints)	Lines 10 - 13
10	classification	Future classification level, after declassification	М	1	Class	MD_Classification Code - (ISO 19115 - B.5.11)
11	date	Planned date for declassification	C / event not provided?	1	Class	Date (ISO 19115 - B.4.2)
12	event	Event causing declassification	C / date not provided?	1	CharacterString	Free text
13	explanation	reasons for declassification or declassification exemption	М	1	CharacterString	Free text
14.	NGMP_ Constraints	Military extension of MD_Constraints	Use obligation from referencing object	Use maximum occurrence from referencing object	Specified Class (MD_Constraints)	Line 15 and ISO 19115 - B.2.3
15.	releasability	Information about the releasability of the document, country or organisation	М	1	Class	NGMP_ Releasability (line 16)
16.	NGMP_Releas ability	Releasability statement and list of regarded country or organisation	Use obligation from referencing object	Use maximum occurrence from referencing object	Aggregated Class (NGMP_Security Constraints)	Lines 17 - 18
17.	addressee	Regarded country or organisation	C / Mandatory if addressee not provided	N	Class	CI_Responsible Party (ISO 19115 - B.3.2.1)

	Name / Role name	Definition	Obligation / Condition	Maximum occurrence	Data type	Domain
18.	statement	Descriptive statement for the releasability requirement	C / Mandatory if addressee not provided	1	CharacterString	Free text

D.2.2 NATO Vocabularies

D.2.2.1 NGMP_DataLevelCode

Categorisation of resolution bands of digital geospatial information (including imagery) by equivalence to paper map scales (See <u>Data Level Codelist</u>)

D.2.2.2 NGMP_GeoreferencingLevelCode

Level of georeferencing of digital geographic information (See Georeferencing Level Codelist)

D.2.2.3 NGMP_GeospatialInformationTypeCode

Categorisation of geospatial information (See Geospatial Information Type Codelist)

D.2.2.4 NGMP_RepresentationFormCode

Codes defining whether the geospatial information is analogue or digital (See <u>Representation Form</u> <u>Codelist</u>)

D.2.2.5 NGMP_ThematicCode

Thematic codes from baseline 2010-2 of DFDD (See Thematic Codelist)

D.2.2.6 NGMP_BaselineLevelCode

Reference Digital Geospatial Information Baseline (RDB) term was created by NATO Core GIS to define consistent Digital Geospatial Information Baselines from the perspective of data management responsibilities and level of exploitation (See AGeoP8).

D.2.2.7 NGMP_DesignationTypeCode

Designated Geospatial Information (Designated GI) refers to the group of standard series GI that has been authorized for use as a reference source in NATO operations (See AgeoP8).

D.2.2.8 NGMP_NatoBodyCode

Nato body codes (See <u>NATO Body Codelist</u>) correspond to organizations related to NATO. They do not replicate the 3-character country codes specified in STANAG 1059.

D.2.2.9 NGMP_ReleasabilityCode

Releasability codes (See <u>Releasability Codelist</u>) correspond to potential addressees of NATO Geospatial datasets and series. They do not replicate the NATO body codes or the 3-character

country codes specified in STANAG 1059 which may also be used to specify addressees of NATO Geospatial datasets and series.

D.2.2.10NGMP_AccessibilityLevelCode

Accessibility Level Codes determine, according to NGC Point Paper 8, a number of levels against which GI would be released for future operations (See AGeoP8).

D.3 XML Schema Implementation of NGMP Extensions of ISO 19115

D.3.1 Introduction

This clause defines the XML encoding for the NGMP Extensions of ISO 19115 defined in D.1. This XML schema implementation follows the encoding rules stated in ISO/TS 19139 (8 – Encoding rules). The exceptions and the implementations based on external types are detailed in this clause. This clause uses the UML notation commonly used in the ISO 19100 series of International Standards and the specific notations defined in clause in 5.4 of ISO/TS 19139.

D.3.2 Namespaces

In the table below, the item on the left describes the common namespace prefix used to describe the elements in the namespace. The second item is an English description of the namespace prefix, and the item in parenthesis is the URI of the actual namespace.

prefix	Description	Namespace	
ngmp	NATO Geospatial Metadata Profile	urn:int:nato:geometoc:geo:metadata:ngm p:1.0	
gco	Geographic Common extensible markup language	http://www.isotc211.org/2005/gco	
gmd	Geographic MetaData extensible markup language	http://www.isotc211.org/2005/gmd	
gml	Geography Markup Language	http://www.opengis.net/gml/3.2	
gmx	Geographic Metadata XML Schema	http://www.isotc211.org/2005/gmx	
gss	Geographic Spatial Schema extensible markup language	http://www.isotc211.org/2005/gss	
gsr	Geographic Spatial Referencing extensible markup language	http://www.isotc211.org/2005/gsr	
gts	Geographic Temporal Schema extensible markup language	http://www.isotc211.org/2005/gts	

D.3.3 Specification of the XML Schema implementation

D.3.3.1 Organization of the ngmp namespace

This namespace contains the XML Schema Implementation of NGMP extensions of ISO 19115. The root and unique XML Schema Document of this namespace is ngmp.xsd.

D.3.3.2 ngmp.xsd

This XML schema implements the UML conceptual schema defined in clause D.1. It directly imports the XML Schema definition from gco and gmd namespaces.

All the concepts defined in clause D.1 and described in clause D.2 are implemented in this XML schema document in conformance with the encoding rules defined in Clause 8 of ISO/TS 19139.

Annex E Use of registered items for DMF (informative)

This annex will be updated when the work on registers will be completed by DGIWG.

E.1 Schema location

DMF and NGMP schemas are available on the DGIWG website. At this stage, for validation purposes, the files have to be delivered with the metadata file or hosted by the nation. (This will be modified when the DGIWG register will be available.)

E.2 Codelists

DMF vocabularies can have several types of implementations. Here is a table to summarize the implementation of each element.

Vocabularies in DMF	ISO CodeList	NGMP Codelist	Comment
Language			1 62
<u>Codelist</u>			
Character Set	MD_CharacterSetCode		
Codelist			
<u>Georeferencing</u>		NGMP_Georeferencing	
Level Codelist		LevelCode	
Geospatial		NGMP_Geospatial	
Information		InformationTypeCode	
Type Codelist			
Representation		NGMP_Representation	The second se
Form Codelist		FormCode	
Resource Type	MD_ScopeCode		
<u>Codelist</u>			
Medium Name	MD_MediumNameCode		Extended
Codelist			
<u>Spatial</u>	MD_SpatialRepresentationType	A RUM	
Representation	Code	18	
Type Codelist			
Thematic	- OKE	NGMP_ThematicCode	
Codelist			
Topic Category	MD_TopicCategoryCode		Enumeration in ISO
Enumeration			
Classification	MD_ClassificationCode	0	
Level Codelist			
NATO Body		NGMP_NatoBodyCode	
Codelist			
Role Codelist	CI_RoleCode		
<u>Boolean</u>			Not implemented as
Data Tak			a codelist
Date Type	CI_DateTypeCode		
Codelist			
Keyword Type	MD_KeywordTypeCode		
Codelist			
Online Function	CI_OnLineFunctionCode		
Codelist	MD Dreamage Cade		The fellowing waters
Status Codelist	MD_ProgressCode		The following values
			are added to
			MD_ProgressCode:

			latestAvailable, olderAvailable and notReleasable.
Frequency	MD_MaintenanceFrequency		
Codelist	Code		
Restriction	MD_RestrictionCode		
<u>Codelist</u>			
Coupling Type	SV_CouplingType		ISO 19119
<u>Codelist</u>			
Distributed	DCPList		ISO 19119
Computing			
Platform			
<u>Codelist</u>			
<u>Coverage</u>	MD_CoverageContentType	2 1 1 .	Extended
Content Type	Code		
Codelist			
Cell Geometry	MD_CellGeometryCode	10	
Codelist			
Topology Level	MD_TopologyLevelCode		612
Codelist		X	
Unit of Measure			Not implemented as
Codelist			a codelist
Type Codelist			Not implemented as a codelist
Quality element Codelist			Not implemented as a codelist
Dimension	MD_DimensionNameTypeCode		
Name Codelist			
Geometric	MD_GeometricObjectTypeCode		
Object Type			
Code			
Vector	MD_GeometricObjectTypeCode		
Geometry			and the second
Codelist			
Data Level		NGMP_DataLevelCode	1 49
Codelist			
Releasability	CDBC.	NGMP_Releasability	
<u>Codelist</u>		Code	7.92

E.2.1 ISO codelists

ISO/TS 19139 codelists are available here: http://standards.iso.org/ittf/PubliclyAvailableStandards/ISO_19139_Schemas/resources/codelist/

CI_DateTypeCode CI_OnLineFunctionCode MD_CharacterSetCode MD ScopeCode CI_RoleCode MD_CellGeometryCode MD_ClassificationCode MD_DimensionNameTypeCode MD_GeometricObjectTypeCode MD_KeywordTypeCode MD_MaintenanceFrequencyCode MD_PixelOrientationCode MD RestrictionCode MD_ScopeCode MD_SpatialRepresentationTypeCode MD_TopologyLevelCode

MD_TopicCategoryCode MD_CoverageContentTypeCode

ISO 19119 Codelists are available on the DGIWG website. At this stage, the file has to be delivered with the metadata or hosted by the nation. (This will be modified when the DGIWG register will be available.)

SV_CouplingType DCPList

E.2.2 DMF extensions

DMF extensions of existing codelists are available on the DGIWG website. At this stage, the file has to be delivered with the metadata or hosted by the nation. (This will be modified when the DGIWG register will be available.)

MD_MediumNameCode MD_ProgressCode MD_CoverageContentTypeCode

E.2.3 NGMP Codelists

NGMP Codelists are available on the DGIWG website. At this stage, the file has to be delivered with the metadata or hosted by the nation. (This will be modified when the DGIWG register will be available.)

NGMP_BaselineLevelCode NGMP_DesignationTypeCode NGMP_GeospatialInformationTypeCode NGMP_GeoreferencingLevelCode NGMP_RepresentationFormCode NGMP_DataLevelCode NGMP_ThematicCode NGMP_NatoBodyCode NGMP_ReleasabilityCode NGMP_AccessibilityLevelCode

E.2.4 Codelists values translation

According to ISO 19139, the principle of the codelist is to put the code of the value in codeListValue attribute and to put a user meaningful value in the text of the XML element. This user value can then be translated to any language specified in the codespace attribute.

<gmd:CI_RoleCode codeList="location#CI_RoleCode" codespace="tur"
codeListValue="pointOfContact">irtibatNoktas1 </gmd:CI_RoleCode>

However, most software just reads the element text (irtibatNoktası), not the codeListValue.

It is therefore recommended to avoid codelist translations for interoperability purposes.

Annex F Predefined DMF profiles (informative)

F.1 Core

This profile constitutes the minimal implementation of DMF. It only requires compliance with the DMF/Core metadata class.

The identifier of this profile is:

urn:dgiwg:metadata:dmf:1.0:profile:core:1.0

The version number of the core profile is equal to the version of DMF.

F.2 NGMP:1.0

This profile defines an implementation of DMF compatible with the NATO STANAG 2586. It is compliant with the DMF/Core, DMF/Common and DMF/NATO metadata classes.

The identifier of this profile is:

urn:dgiwg:metadata:dmf:1.0:profile:ngmp:1.0

The version of the profile should be incremented at each revision of the STANAG 2586.

The following table defines the mapping between DMF elements and STANAG 2586 elements:

	DMF	STANAG 2586	Comment
DMF/Core	MDSID	MDSID	Mandated in STANAG 2586
DMF/Common	MDPTSID	MDPTSID	
DMF/Core	MDDLOC	See MDDLOC properties	
DMF/Common	MDTLOC		No multilingual support in STANAG 2586
DMF/Core	MDRPTY	MDPOC	
DMF/Core	+ party	See party properties	
DMF/Core	+ orgName	+ PtOrgName	
DMF/Core	+ name	+ PtName	
DMF/Core	+ position	+ PtPos	
DMF/Common	+ address		Out of STANAG 2586 scope
DMF/Common	+ postalCode		Out of STANAG 2586 scope
DMF/Common	+ city		Out of STANAG 2586 scope
DMF/Core	+ country		Out of STANAG 2586 scope
DMF/Common	+ phone	+ PtPhone	
DMF/Common	+ fax	+ PtCFax	
DMF/Common	+ email	+ PtCEmail	
DMF/Core	+ role	pointOfContact	
DMF/Core	MDDATE	MDDATE	
DMF/Core	MDSTD	MDSTD	Registration of STANAG 2586:
DMF/Core	+ title	CiTitle	STANAG 2586
DMF/Core	+ version	CiVersion	1.0
DMF/Common	MDSCST	Set when MDCLVL is set	

DMF/Core	+ level	MDCLVL	MDCLVL is mandatory in DMF when MDSCST is set, but this is compatible with STANAG 2586 cardinalities and constraints.
DMF/Core	+ system	MDCSYS	
DMF/Common	+ note		Out of STANAG 2586 scope
DMF/Common	+ handling		Out of STANAG 2586 scope
DMF/Common	+ limitation		Out of STANAG 2586 scope
DMF/NATO	MDREL	MDREL	
DMF/Common	MDLCST		Out of STANAG 2586 scope
DMF/Common	MDMFRQ		Out of STANAG 2586 scope
DMF/Core	RSTITLE	RSTITLE	
DMF/Common	RSALT	RSALT	1
DMF/Core	RSABSTR	RSABSTR	
DMF/Core	RSPURP		Out of STANAG 2586 scope
DMF/Core	RSTYPE	RSTYPE	STANAG 2586 limited to dataset and series
DMF/Core	RSTYPN		Out of STANAG 2586 scope
DMF/Core	RSED	RSED	
DMF/Core	RSEDDAT	RSEDDAT	
DMF/Core	RSID:NRN	When STANAG 2586 RSNRN is set	
DMF/Core	RSID:NSN	When STANAG 2586 RSNSN is set	
DMF/Core	RSID:uniqueCode	When STANAG 2586 RSID is set	
DMF/Core	RSSCALE	RSSCALE	
DMF/Core	RSGSD	RSGSD	
DMF/Core	RSKWDS:RSBASLV	When RSBASLV is set	
DMF/Core	+ keyword	RSBASLV	
DMF/Core	+ thesaurus	See thesaurus properties	
DMF/Core	+ title	NGMP_BaselineLevelCode	
DMF/Core	+ referenceDate	See referenceDate properties	
DMF/Core	+ date	2011-09-16	
DMF/Core	+ type	creation	
DMF/Core	RSKWDS	When RSDESTP is set	
DMF/Core	+ keyword	RSDESTP	
DMF/Core	+ thesaurus	See thesaurus properties	
DMF/Core	+ title	NGMP_DesignationTypeCode	
DMF/Core	+ referenceDate	See referenceDate properties	
DMF/Core	+ date	2011-09-16	
DMF/Core	+ type	creation	
DMF/Core	RSKWDS	When EXERSET is set	
DMF/Core	+ keyword	EXERSET	
DMF/Core	+ thesaurus	See thesaurus properties	
DMF/Core	+ title	Exercice setting thesaurus	
DMF/Core	+ referenceDate	See referenceDate properties	
DMF/Core	+ date	2011-09-16	
DMF/Core	+ type	creation	

DMF/Core	+ citedParty	See citedParty properties	
DMF/Core	+ party	See party properties	
DMF/Core	+ orgName	јус	
DMF/Core	+ role	custodian	
DMF/Core	ТНИМВ		
DMF/Common	GPHICS		
DMF/Core	RSLOC	See RSLOC properties	
DMF/Core	+ language	RSLANG	
DMF/Core	+ encoding	RSCSET	
DMF/Core	RSRPTP	RSRPTP	
DMF/Core	DGITYP	DGITYP	
DMF/Core	RSGFLV	RSGFLV	11
DMF/Core	RSPREF	RSPREF	
DMF/NATO	RSDTLVL	RSDTLVL	
DMF/Core	RSTOPIC	RSTOPIC	
DMF/Core	RSTHEME	RSKEYWD	
DMF/Core	RSSERI	RSSERI	
DMF/Core	RSSHNA	RSSHNA	
DMF/Data	RSENVD		Out of STANAG 2586 scope
DMF/Common	RSREM	RSREM	
DMF/Data	RSFMT		Out of STANAG 2586 scope
DMF/Services	SRTYPE		Out of STANAG 2586 scope
DMF/Services	SROPRS		Out of STANAG 2586 scope
DMF/Services	SRCORS		Out of STANAG 2586 scope
DMF/Data	GRSPREP		Out of STANAG 2586 scope
DMF/Data	GRCINF		Out of STANAG 2586 scope
DMF/Data	VCTOLVL		Out of STANAG 2586 scope
DMF/Data	VGEOM		Out of STANAG 2586 scope
,			
DMF/Data	citation		Out of STANAG 2586 scope
DMF/Data	language		Out of STANAG 2586 scope
DMF/Data	isoCompliance		Out of STANAG 2586 scope
, DMF/Data	fcInclusion		Out of STANAG 2586 scope
DMF/Data	featureTypes		Out of STANAG 2586 scope
DMF/Core	RSEXT	One instance for RSBBOX	
DMF/Core	+ boundingBox	RSBBOX	Mandated in STANAG 2586
DMF/Core	RSEXT		
DMF/Core	+ geogld		Out of STANAG 2586 scope
DMF/Core	RSEXT	One instance for RSPEXT	
DMF/Core	+ boundingPolygon	RSPEXT	
DMF/Core	RSEXT	One instance for RSTEXT	

DMF/Core	+ temporalExtent	RSTEXT	
DMF/Core	RSRSYS	RSRSYS	Mandated in STANAG 2586
DMF/Common	RSSTAT	RSSTAT	
DMF/Core	RSDATE:creation	One instance for RSCDAT	
DMF/Core	+ date	RSCDAT	
-			
DMF/Core	+ type	creation	
DMF/Core	RSDATE:revision	When RSRDAT is set	STANAG 2586 only records the latest revision date, i.e. the most recent value of RSDATE:revision
DMF/Core	RSDATE:publication	For each RSPDAT	
DMF/Core	RSRPTY	When RSONAT is set	
DMF/Core	+ party	See party properties	
DMF/Core	+ orgName	RSOORG if set, RSONAT if not	
DMF/Core	+ name		Unset
DMF/Core	+ position		Unset
DMF/Common	+ address		Out of STANAG 2586 scope
DMF/Common	+ postalCode		Out of STANAG 2586 scope
DMF/Common	+ city		Out of STANAG 2586 scope
DMF/Core	+ country	RSONAT	
DMF/Common	+ phone		Unset
DMF/Common	+ fax		Unset
DMF/Common	+ email		Unset
DMF/Core	+ role	originator	
DMF/Core	RSRPTY	For each RSCUST	
DMF/Core	+ party	See party properties	
DMF/Core	+ orgName	RSCUST	
DMF/Core	+ name		Unset
DMF/Core	+ position		Unset
DMF/Common	+ address		Out of STANAG 2586 scope
DMF/Common	+ postalCode		Out of STANAG 2586 scope
DMF/Common	+ city		Out of STANAG 2586 scope
DMF/Core	+ country		Out of STANAG 2586 scope
DMF/Common	+ phone		Unset
DMF/Common	+ fax		Unset
DMF/Common	+ email		Unset
DMF/Core	+ role	custodian	
DMF/Common	RSMTNC	See RSMTNC properties	One instance
DMF/Common	+ maintenanceDate	RSMDAT	
DMF/Common	+ maintenanceFrequency	RSMFRQ	
DMF/Common	+ maintenanceNote		Out of STANAG 2586 scope
DMF/Core	RSSCST	Soo BSSCST proporties	When RSCLVL is set
DMF/Core		See RSSCST properties	WHEN NOLLVE IS SEE
-	+ level	RSCLVL	
DMF/Core	+ system	RSCSYS	

DMF/Common	+ handling		Out of STANAG 2586 scope
DMF/Common	+ limitation		Out of STANAG 2586 scope
DMF/NATO	RSREL		One and only one instance
DMF/NATO	+ addressee	RSREL	,
DMF/NATO	+ statement	RSACLV	NATO Specific domain of value
DMF/NATO	+ statementExtension	RSACLVE	
DMF/Core	RSUSE	RSUSE	
DMF/Core	RSLCST	RSLCST	
DMF/Core	+ statement	+ LcStatement	
DMF/Common	+ access	+ LcAccess	
DMF/Common	+ use	+ LcUse	
DMF/Common	+ other	+ LcOther	
DMF/Core	RSLING	RSLING	
DMF/Data	RSRQR		
DMF/Data	RSUQR		
DMF/Data	RSSRC	For each STANAG 2586 RSSRC	
DMF/Data	+ description	RSSRC	
DMF/Data	+ extent		Out of STANAG 2586 scope
DMF/Data	+ equivalentScale		Out of STANAG 2586 scope
DMF/Data	+ citation		Out of STANAG 2586 scope
DMF/Data	RSPRST	When RSDESTD and RSDESTA are set	
DMF/Common	+ description	Resource Designation	
DMF/Common	+ date	RSDESTD	2.
DMF/Common	+ processor	See processor properties	
DMF/Core	+ orgName	RSDESTA	
DMF/Common	RSSPUS	See RSSPUS properties	
DMF/Core	+ name	Recommended Display Projection	MICA
DMF/Core	+ limitation	RSRDPRJ	
DMF/Core	RSDFMT	RSDFMT	
DMF/Core	+ citation		
DMF/Core	+ title	CiTitle	
DMF/Core	+ version	CiEdition	
DMF/Data	+ decompression		Out of STANAG 2586 scope
DMF/Core	RSONLLC		
DMF/Data	RSUD		
DMF/Data	RSTS		
	RSOFDM		

F.3 **All**

This profile constitutes the complete implementation of DMF. It is compliant with all the metadata classes: DMF/Core, DMF/Common, DMF/Service, DMF/Data, DMF/Data+, DMF/Sensor and DMF/Specific.

The identifier of this profile is:

urn:dgiwg:metadata:dmf:1.0:profile:all/1.0

The version of the all profile is equal to the version of DMF.



Annex G Returnable and queryable elements (informative)

G.1 **OGC Core returnable and queryable metadata elements**

The following mappings have been done in accordance with ISO 19115/ISO 19119 Application profile of CSW (OGC 07-006r1). The CIM extension of CSW ebRIM application profile has compatible metadata requirements. The purpose is to express the visibility of DMF through OGC Catalogue services.

A returnable element is an element that is returned by the service and a queryable element is an element that can be queryed (ie filters can apply to this element).

Term used in OGC returnable	Term used in OGC queryables	Definition	Corresponding DMF element
	AnyText	A target for full-text search of character data types in a catalogue	Whole resource text.
subject	Subject	A topic of the content of the resource. This is a place where a Topic Category or other taxonomy could be applied.	DGITYP RSGFLV RSPREF RSDTLVL RSTHEME RSKWDS.keyword RSTOPIC
title	Title	A name given to the resource. Also known as"Name".	RSTITLE
description	Abstract	An account of the content of the resource. This is also known as the "Abstract" in other aspects of OGC, FGDC, and ISO metadata.	RSABSTR
format	Format	The physical or digital manifestation of the resource	RSDFMT.name
identifier	Identifier	A unique reference to the record within the catalogue	MDSID
date	Modified	The date of a creation or update event of the catalogue record.	MDDATE
type	Туре	The nature or genre of the content of the resource.	RSTYPE
coverage	BoundingBox	The spatial extent or scope of the content of the resource.	RSEXT.boundingBox
source	Source	A reference to a resource from which the present resource is derived.	Not supported (because not supported by ISO CS- W AP and the source metadata elements are not really suitable for queries.)
relation	Association	The name of the relationship that exists between the resource described by this record and a related resource referenced using the <i>Source</i> or <i>dc:source</i> property.	Not supported
	CRS	Geographic Coordinate Reference System (Authority and ID) for the BoundingBox	Ignored
creator		An entity primarily responsible for	RSRPTY::originator.o

	making the content of the resource.	rganisationName
publisher	An entity responsible for making the resource available. This would equate to the distributor in ISO and FGDC metadata.	RSRPTY::publisher.or ganisationName
contributor	An entity responsible for making contributions to the content of the resource.	5
language	A language of the intellectual content of the catalogue record.	MDDLOC.language ¹
rights	Information about rights held in and over the resource.	RSLCST.access ²

1: When a catalogue supports the Cultural and Linguistic adaptability, then it will also provide MDTLOC.language as a returnable language.

2: Rigths can be expressed in RSLCST.use as well (same domain of values).

The following additional queryable and returnable metadata elements should be supported.

Returnables	Queryables	Corresponding DMF element
ClassificationLevel	ClassificationLevel	RSSCST.level
Releasability		RSREL.statement
AdditionalLegalConstraints		RSLCST.statement
		RSLCST.other
AdditionalSecurityConstaints		RSSCST.limitation
		RSSCST.note
		RSSCST.handling

G.2 DMF/Core involved in CSW

The following table presents the DMF/Core elements that are visible in a CSW. Elements with a white background are queriable/returnable elements and elements with grey background are not. This gives an idea of the visibility of these elements in CSW catalogs.

Identifier	Title	Card
MDSID	Metadata Set Identifier	01
MDDLOC	Metadata Default Locale	1
MDRPTY	Metadata Responsible Party	1*
MDDATE	Metadata Date Stamp	1
MDSTD	Metadata Standard	1
<u>RSTITLE</u>	Resource Title	1
<u>RSABSTR</u>	Resource Abstract	1
<u>RSPURP</u>	Resource Purpose	01
<u>RSTYPE</u>	Resource Type Code	1
<u>RSTYPN</u>	Resource Type Name	01
<u>RSED</u>	Resource Edition	01
<u>RSEDDAT</u>	Resource Edition Date	01

Identifier	Title	
RSID	Resource Identifier	0*
<u>RSKWDS</u>	Resource Keyword Set	0*
THUMB	Resource Thumbnail	01
RSSCALE	Resource Equivalent Scale	0*
RSGSD	Resource Ground Sample Distance	01
<u>RSLOC</u>	Resource Locale	1*
<u>RSRPTP</u>	Resource Spatial Representation Type	01
DGITYP	Geospatial Information Type	01
RSGFLV	Resource Georeferencing Level	01
RSPREF	Resource Representation Form	01
<u>RSTOPIC</u>	Resource Topic Category	1*
RSTHEME	Resource Theme	0*
<u>RSSERI</u>	Name of Resource Series	01
<u>RSSHNA</u>	Resource Sheet Name	01
RSEXT	Resource Extent	0*
<u>RSRSYS</u>	Resource Reference System	0*
RSDATE	Resource Reference Date	1*
<u>RSRPTY</u>	Resource Responsible Party	0*
RSSCST	Resource Security Constraint	01
RSUSE	Resource Use Limitation	0*
RSLCST	Resource Legal Constraint	0*
RSLING	Resource Lineage	1
RSDFMT	Resource Distribution Format	1*
RSONLLC	Resource Online Location	0*

G.3 ISO AP additional returnable and queryable metadata elements

The ISO application profile adds some queriable/returnable elements from ISO metadata. These tables provide a mapping with DMF to give an idea of DMF elements vissiblity in CSW ISO AP catalogs.

G.3.1 General

element name	Term used in OGC queryables	Definition	Corresponding DMF element
RevisionDate	RevisionDate	Revision date of the resource	RSDATE::revision

	AlternateTitle	Alternate title of the resource	RSALT [DMF/Common]
	CreationDate	Creation Date of the resource	RSDATE::creation
	Publication Date	Publication Date of the resource	RSDATE::publication
	Organisation Name	Name of the organisation providing the resource	RSRPTY.organisationName
	HasSecurity Constraints	Are there any security constraints?	True if SECCST is set
Resource Identifier	Resource Identifier	Identifier of the resource	RSID.code RSSHNA
Parent Identifier	Parentldentifi er	Fileidentifier of the metadata to which this metadata is a subset (child)	MDPTSID
	KeywordType	Methods used to group similar keywords	RSKWDS.type
Hierarchy LevelName		MD_Metadata.hierarchyLevelNa me	RSTYPN
MetadataStandar dName	8	MD_Metadata.metadataStandard Name	MDSTD.title
MetadataStandar dVersion		MD_Metadata.metadataStandard Version	MDSTD.version
MetadataCharact erSet	74	MD_Metadata.characterSet.MD_ ScopeCode@codeListValue	MDDLOC.encoding
GraphicOverview	4	MD_Metadata.identificationInfo.A bstractMD_Identification.graphicO verview.MD_BrowseGraphic.fileN ame	GPHICS.name [DMF/Common] THUMB
ReferenceSystem code, codeSpace version 	P	MD_Metadata.referenceSystemIn fo.MD_ReferenceSystem.referen ceSystemIdentifier.RS_Identifier.c ode, MD_Metadata.referenceSystemIn	• RSRSYS.uri
Щ У2	SPEC	fo.MD_ReferenceSystem.referen ceSystemIdentifier.RS_Identifier.c odeSpace MD_Metadata.referenceSystemIn fo.MD_ReferenceSystem.referen ceSystemIdentifier.RS_Identifier.v ersion	Version unknown
Lineage		MD_Metadata.dataQualityInfo.DQ _DataQuality.lineage.LI_Lineage. statement	RSLING
OnlineResource	20	MD_Metadata.distributionInfo.MD _Distribution.transferOptions.MD_ DigitalTransferOption.onLine.CI_ OnlineResource.linkage.URL	RSONLLC.linkage
FormatVersion		MD_Metadata.distributionInfo.MD _Distribution.distributionFormat.M D_Format.version	RSFMT.citation.version

1: When role is one of publisher, author or originator.

G.3.2 Dataset

For dataset, datasetCollection the following queryable should be supported:

element name	Term used in OGC queryables	Definition	Corresponding DMF element
TopicCategory	TopicCategory	Main theme(s) of the dataset.	RSTOPIC ¹
ResourceLang uage	ResourceLangua ge	Language(s) used within the dataset	RSLOC.language
-	GeographicDescri ptionCode	Description of the geographic area using identifiers.	RSEXT.geogld.code ²
SpatialResolut ion	SpatialResolution Denominator DistanceValue + DistanceUOM 	Factor which provides a general understanding of the density of spatial data in the dataset.	RSSCALE RSGSD
	TemporalExtent	Temporal extent of the resource	RSEXT.temporalExtent
CharacterSet		MD_Metadata.identificationInfo.MD_Da taldentification.characterSet.MD_Chara cterSetCode@codeListValue	RSLOC.encoding
SpatialRepres entationType		MD_Metadata.identificationInfo.MD_Da taldentification.spatialRepresentationTy pe.MD_SpatialRepresentationTypeCod e@codeListValue	RSRPTP

1: RSTOPIC is also returned through the subject element.

2: The namespace is not returned.

G.3.3 Services

For services, the following queryable should be supplied

Element name	Term used in OGC queryables	Definition	Corresponding DMF element	
ServiceType	ServiceType	Name of a service type.	SRTYPE	
ServiceTypeVersi on	ServiceTypeV ersion	The version of a service type.	SRTVER	
	GeographicDe scriptionCode	Description of the geographic area using identifiers.	RSEXT.geogld.code ¹	
	OperatesOnD ata OperatesOn OperatesOnId entifier OperatesOnN ame	Specifies the tightly coupled dataset relation	 SROPRS² SRCORS.identifier SRCORS.operationNa me 	
CouplingType	CouplingType	The coupling type of this service.	SRCPLING	
ServiceOperation Operation DCP Linkage	Operation	Name of a service operation.	SROPER.name SROPER.platform SROPER.connectPoint.linka ge	

1: The namespace is not returned.

2: CSW ISO AP provides the MD_DataIdentification with the service metadata (the RSID.code of the operated dataset).

Annex H Examples of quality results (informative)

These examples are only applicable in case of an ISO 19139 XML Schema Implementation of the first generation of standards. Their use can require a higher conformance class.

H.1 Quantitative result

Here are several examples of quantitative results. The use of DMF RecordType element requires the DMF/Specific conformance class.

H.1.1 Boolean result

<?xml version="1.0" encoding="UTF-8"?>

<gmd:DQ_QuantitativeResult xmlns:gmd="http://www.isotc211.org/2005/gmd" xmlns:gco="http://www.isotc211.org/2005/gco" xmlns:xlink="http://www.w3.org/1999/xlink" xmlns:xs="http://www.w3.org/2001/XMLSchema" xmlns:xsi="http://www.w3.org/2001/XMLSchemainstance" xsi:schemaLocation="http://www.isotc211.org/2005/gmd http://standards.iso.org/itff/PubliclyAvailableStandards/ISO_19139_Schemas/gmd/gmd.xsd">

<!-- ISO 19103 Boolean is implemented in XML as xs:boolean.

The current location of the XML Schema implementation of the xs namespace is http://www.w3.org/2001/XMLSchema.xsd. But, its location is subject to change. A URN is used instead of a URL to prevent any change.

urn:dgiwg:metadata:dmf:1.0:xmIns:w3:XMLSchema:2001:boolean currently corresponds to http://www.w3.org/2001/XMLSchema.xsd#boolean -->

<gmd:valueType>

<gco:RecordType

xlink:href="http://www.w3.org/2001/XMLSchema.xsd#boolean">Boolean</gco:RecordType> </gmd:valueType>

<!-- The value unit can be defaulted to unity for Boolean

NOTE: The xlink:href attribute for the unit of measure is nowadays pointing on the OGC register. It will point on the DGIWG register when this one will be operational. -->

<grd:valueUnit xlink:href="http://www.opengis.net/def/uom/OGC/1.0/unity"/>

<!-- Encoding of a record containing a Boolean value -->

<gmd:value>

<gco:Record xsi:type="xs:boolean">true</gco:Record>
</gmd:value>
</gmd:DQ QuantitativeResult>

H.1.2 Citation result

<gmd:DQ_QuantitativeResult xmlns:gmd="http://www.isotc211.org/2005/gmd"</pre>

xmlns:gco="http://www.isotc211.org/2005/gco" xmlns:xlink="http://www.w3.org/1999/xlink" xmlns:xs="http://www.w3.org/2001/XMLSchema" xmlns:xsi="http://www.w3.org/2001/XMLSchemainstance" xsi:schemaLocation="http://www.isotc211.org/2005/gmd

http://standards.iso.org/itff/PubliclyAvailableStandards/ISO_19139_Schemas/gmd/gmd.xsd"> <!-- Cl_Citation result -->

<gmd:valueType>

-- NOTE: The effective location of the XML Schema is not very stable. A URN is used instead of a URL to prevent any change.

E.g. urn:dgiwg:metadata:dmf:1.0:xmlns:isotc211:gmd:1.0:Cl_Citation_Type currently corresponds to

http://standards.iso.org/ittf/PubliclyAvailableStandards/ISO_19139_Schemas/gmd/citation.xsd#CI_Cit ation_Type -->

<gco:RecordType

xlink:href="urn:dgiwg:metadata:dmf:1.0:xmlns:isotc211:gmd:1.0:Cl_Citation_Type">Cl_Citation</gco: RecordType>

</gmd:valueType>

<!-- Unit can be defaulted to unity for citations NOTE: The xlink:href attribute for the unit of measure is nowadays pointing on the OGC register. It will point on the DGIWG register when this one will be operational. -->

```
<gmd:valueUnit xlink:href="http://www.opengis.net/def/uom/OGC/1.0/unity"/>
< --> Encoding of a record containing a citation -->
<amd:value>
 <gco:Record xsi:type="gmd:Cl Citation Type">
 <amd:title>
  <gco:CharacterString>Citation title</gco:CharacterString>
 </amd:title>
  <amd:date>
  <amd:Cl Date>
   <amd:date>
   <gco:Date>2013-05-27</gco:Date>
   </gmd:date>
   <gmd:dateType>
   <gmd:Cl DateTypeCode codeListValue="creation"</pre>
codeList="urn:dgiwg:metadata:dmf:1.0:iso19115:2003:Cl DateTypeCode"
codeSpace="urn:dgiwg">urn:dgiwg:metadata:dmf:1.0:iso19115:2003:CI DateTypeCode:creation</gm
d:CI_DateTypeCode>
   </gmd:dateType>
  </gmd:CI_Date>
 </gmd:date>
 </gco:Record>
</gmd:value>
</gmd:DQ QuantitativeResult>
```

H.1.3 Date result

<?xml version="1.0" encoding="UTF-8"?>

<gmd:DQ_QuantitativeResult xmlns:gmd="http://www.isotc211.org/2005/gmd"</pre>

xmlns:gco="http://www.isotc211.org/2005/gco" xmlns:xlink="http://www.w3.org/1999/xlink" xmlns:xs="http://www.w3.org/2001/XMLSchema" xmlns:xsi="http://www.w3.org/2001/XMLSchemainstance" xsi:schemaLocation="http://www.isotc211.org/2005/gmd

http://standards.iso.org/itff/PubliclyAvailableStandards/ISO_19139_Schemas/gmd/gmd.xsd">

<!-- ISO 19103 Date is implemented in XML as gco:Date_Type (date without time) or xs:dateTime (when expressing a date and time). Here is an example of result expressed as a date without time. --> <gmd:valueType>

<gco:RecordType

xlink:href="urn:dgiwg:metadata:dmf:1.0:xmlns:isotc211:gco:1.0:Date_Type">Date</gco:RecordType> </gmd:valueType>

<!-- The unit can be defaulted to unity for dates

NOTE: The xlink:href attribute for the unit of measure is nowadays pointing on the OGC register. It will point on the DGIWG register when this one will be operational.-->

<gmd:valueUnit xlink:href="http://www.opengis.net/def/uom/OGC/1.0/unity"/>

<!-- Encoding of a record containing a Date value. A Year (e.g. 2013) and a Year+Month (e.g. 2013-05) are also valid values -->

<gmd:value>

<gco:Record xsi:type="gco:Date_Type">2013-05-27</gco:Record>

</gmd:value>

</gmd:DQ_QuantitativeResult>

H.1.4 DateTime result

<?xml version="1.0" encoding="UTF-8"?>

<gmd:DQ_QuantitativeResult xmlns:gmd="http://www.isotc211.org/2005/gmd"</pre>

xmlns:gco="http://www.isotc211.org/2005/gco" xmlns:xlink="http://www.w3.org/1999/xlink" xmlns:xs="http://www.w3.org/2001/XMLSchema" xmlns:xsi="http://www.w3.org/2001/XMLSchemainstance" xsi:schemaLocation="http://www.isotc211.org/2005/gmd

http://standards.iso.org/itff/PubliclyAvailableStandards/ISO_19139_Schemas/gmd/gmd.xsd"> <!-- ISO 19103 Date is implemented in XML as gco:Date_Type (date without time) or xs:dateTime (when expressing a date and time). Here is an example of result expressed as a date with time. --> <gmd:valueType>

-- NOTE: The effective location of the XML Schema is not very stable. A URN is used instead of a URL to prevent any change.

E.g. urn:dgiwg:metadata:dmf:1.0:xmlns:isotc211:gco:1.0:Date_Type currently corresponds to urn:dgiwg:metadata:dmf:1.0:xmlns:w3:XMLSchema:2001:dateTime currently corresponds to http://www.w3.org/2001/XMLSchema.xsd#dateTime -->

<aco:RecordType

xlink:href="urn:dgiwg:metadata:dmf:1.0:xmlns:w3:XMLSchema:2001:dateTime">DateTime</gco:Reco rdType>

</gmd:valueType>

<!-- The unit can be defaulted to unity for dates

NOTE: The xlink:href attribute for the unit of measure is nowadays pointing on the OGC register. It will point on the DGIWG register when this one will be operational.-->

<gmd:valueUnit xlink:href="http://www.opengis.net/def/uom/OGC/1.0/unity"/>

<!-- Encoding of a record containing a DateTime value. A Year (e.g. 2013) and a Year+Month (e.g. 2013-05) are also valid values -->

<gmd:value>

<gco:Record xsi:type="xs:dateTime">2013-05-27T18:07:34</gco:Record>

</gmd:value>

</gmd:DQ_QuantitativeResult>

H.1.5 File result

<?xml version="1.0" encoding="UTF-8"?>

<gmd:DQ_QuantitativeResult xmlns:gmd="http://www.isotc211.org/2005/gmd" xmlns:gmx="http://www.isotc211.org/2005/gmx" xmlns:gco="http://www.isotc211.org/2005/gco" xmlns:xlink="http://www.w3.org/1999/xlink" xmlns:xs="http://www.w3.org/2001/XMLSchema" xmlns:xsi="http://www.w3.org/2001/XMLSchema-instance"

xsi:schemaLocation="http://www.isotc211.org/2005/gmx

http://standards.iso.org/itff/PubliclyAvailableStandards/ISO_19139_Schemas/gmx/gmx.xsd">

<!-- Result recorded in as support file MX_SupportFile. -->

<gmd:valueType>

-- NOTE: The effective location of the XML Schema is not very stable. A URN is used instead of a URL to prevent any change.

E.g. urn:dgiwg:metadata:dmf:1.0:xmlns:isotc211:gmx:1.0:MX_SupportFile_Type currently corresponds to

http://standards.iso.org/ittf/PubliclyAvailableStandards/ISO_19139_Schemas/gmx/gmxUsage.xsd#MX _SupportFile_Type -->

<gco:RecordType

xlink:href="urn:dgiwg:metadata:dmf:1.0:xmlns:isotc211:gmx:1.0:MX_SupportFile_Type">MX_Support File</gco:RecordType>

</gmd:valueType>

<!-- Unit can be defaulted to unity for multilingual support files

NOTE: The xlink:href attribute for the unit of measure is nowadays pointing on the OGC register. It will point on the DGIWG register when this one will be operational. -->

<gmd:valueUnit xlink:href="http://www.opengis.net/def/uom/OGC/1.0/unity"/>

<!-- Encoding of a record containing the metadata of a support file-->

<gmd:value>

<gco:Record xsi:type="gmx:MX_SupportFile_Type" >

<gmx:fileName><gmx:FileName src="thePath/theFileName.xml">Title of the support file</gmx:FileName> <gmx:fileDescription><gco:CharacterString>An explanation of the content of the support file</gco:CharacterString></gmx:fileDescription>

<gmx:fileType><gmx:MimeFileType type="text/xml">XML File</gmx:MimeFileType></gmx:fileType>
</gco:Record>

</gmd:value>

</gmd:DQ_QuantitativeResult>

H.1.6 Integer result

<?xml version="1.0" encoding="UTF-8"?>

http://standards.iso.org/itff/PubliclyAvailableStandards/ISO_19139_Schemas/gmd/gmd.xsd">

<!-- ISO 19103 Integer is implemented in XML as xs:integer. -->

<gmd:valueType>

<gco:RecordType

```
xlink:href="http://www.w3.org/2001/XMLSchema.xsd#integer">Integer</gco:RecordType>
</grd:valueType>
```

-- The value unit can be defaulted to unity for integer, typically when the resulting value is a count NOTE: The xlink:href attribute for the unit of measure is nowadays pointing on the OGC register. It will point on the DGIWG register when this one will be operational.-->

<grd:valueUnit xlink:href="http://www.opengis.net/def/uom/OGC/1.0/unity"/>

<!-- Encoding of a record containing an Integer value -->

<gmd:value>

<gco:Record xsi:type="xs:integer">12</gco:Record>

</gmd:value>

</gmd:DQ_QuantitativeResult>

H.1.7 Float result

<?xml version="1.0" encoding="UTF-8"?>

<gmd:DQ_QuantitativeResult xmlns:gmd="http://www.isotc211.org/2005/gmd"</pre>

xmlns:gco="http://www.isotc211.org/2005/gco^{*} xmlns:xlink="http://www.w3.org/1999/xlink" xmlns:xs="http://www.w3.org/2001/XMLSchema" xmlns:xsi="http://www.w3.org/2001/XMLSchemainstance" xsi:schemaLocation="http://www.isotc211.org/2005/gmd

http://standards.iso.org/itff/PubliclyAvailableStandards/ISO_19139_Schemas/gmd/gmd.xsd">

<!-- ISO 19103 real is implemented in XML as xs:double. -->

<gmd:valueType>

<gco:RecordType xlink:href="

http://www.w3.org/2001/XMLSchema.xsd#double">Real</gco:RecordType>

</gmd:valueType>

<!-- Many different units of measure may be applicable (see

http://www.opengis.net/def/uom/OGC/1.0 for common units)

NOTE: The xlink:href attribute for the unit of measure is nowadays pointing on the OGC register. It will point on the DGIWG register when this one will be operational.-->

<gmd:valueUnit xlink:href="http://www.opengis.net/def/uom/OGC/1.0/metre"/>

-> Encoding of a record containing a Real value. Floating and Decimal representations are allowed -->

<gmd:value>

<gco:Record xsi:type="xs:double">12.0</gco:Record>

</gmd:value>

</gmd:DQ_QuantitativeResult>

H.1.8 Record result

A result is expressed using the standard XML Schema Implementation of a standard data type when it exists. The DMF Record enables a generic encoding of any type of structured information which needs to be expressed while no standard encoding is available. A record expressing the red, green and blue component of an RGB image, and a record expressing a 2D matrix of real values are provided as examples.

H.1.8.1 RGB matrix

```
<?xml version="1.0" encoding="UTF-8"?>
<gmd:DQ QuantitativeResult xmlns:gmd="http://www.isotc211.org/2005/gmd"</pre>
xmlns:gml="http://www.opengis.net/gml/3.2" xmlns:gco="http://www.isotc211.org/2005/gco"
xmlns:egco="urn:dgiwg:xmlns:dmf:1.0:iso-g1:egco" xmlns:xlink="http://www.w3.org/1999/xlink"
xmlns:xs="http://www.w3.org/2001/XMLSchema" xmlns:xsi="http://www.w3.org/2001/XMLSchema-
instance" xsi:schemaLocation="urn:dgiwg:xmlns:dmf:1.0:iso-g1:egco
http://www.dgiwg.org/xmln/dmf/1.0/iso-g1/egco/egco.xsd">
<!-- Example of an RGB record using the DMF extension of gco:Record -->
<gmd:valueType>
 <gco:RecordType xlink:href="urn:dgiwg:xmlns:dmf:1.0:iso-</pre>
g1:egco:Record">Record</gco:RecordType>
</gmd:valueType>
-- Unit can be defaulted to unity for any instance of egco:Record
     NOTE: The xlink:href attribute for the unit of measure is nowadays pointing on the OGC register.
It will point on the DGIWG register when this one will be operational.-->
<amd:valueUnit xlink:href="http://www.opengis.net/def/uom/OGC/1.0/unitv"/>
<!-- Encoding of a record containing the metadata of a support file-->
<amd:value>
 <eaco:Record>
 <eqco:property name="red">
  <gml:Count>12</gml:Count>
 </eqco:property>
 <egco:property name="green">
  <gml:Count>223</gml:Count>
 </eqco:property>
 <eqco:property name="blue">
  <gml:Count>153</gml:Count>
 </egco:property>
 </egco:Record>
</gmd:value>
</gmd:DQ_QuantitativeResult>
```

H.1.8.2 2D matrix

```
<?xml version="1.0" encoding="UTF-8"?>
```

<gmd:DQ_QuantitativeResult xmIns:gmd="http://www.isotc211.org/2005/gmd" xmIns:gml="http://www.opengis.net/gml/3.2" xmIns:gco="http://www.isotc211.org/2005/gco" xmIns:egco="urn:dgiwg:xmIns:dmf:1.0:iso-g1:egco" xmIns:xlink="http://www.w3.org/1999/xlink" xmIns:xs="http://www.w3.org/2001/XMLSchema" xmIns:xsi="http://www.w3.org/2001/XMLSchemainstance" xsi:schemaLocation="urn:dgiwg:xmIns:dmf:1.0:iso-g1:egco http://www.dgiwg.org/xmIn/dmf/1.0/iso-g1/egco/egco.xsd"> <!-- Example of an RGB record using the DMF extension of gco:Record --> <gmd:valueType> <gco:RecordType xlink:href="urn:dgiwg:xmIns:dmf:1.0:isog1:egco:RecordType xlink:href="urn:dgiwg:xmIns:dmf:1.0:isog1:egco:Record">Record

```
</gmd:valueType>
```

STD-DP-12-010

<!-- Unit can be defaulted to unity for any instance of egco:Record NOTE: The xlink:href attribute for the unit of measure is nowadays pointing on the OGC register. It will point on the DGIWG register when this one will be operational.--> <qmd:valueUnit xlink:href="http://www.opengis.net/def/uom/OGC/1.0/unity"/> <!-- Encoding of a record containing the metadata of a support file--> <gmd:value> <egco:Record> <egco:property name="2dMatrix"> <!-- In a ValueArray, the valueComponent have to be homogeneous (cannot mix a QuantityList and another type of value) --> <gml:ValueArray gml:id="rows"> <gml:valueComponent> -gml:QuantityList uom="http://www.opengis.net/def/uom/OGC/1.0/metre">12.0 25.0 inapplicable 36.0 missing</gml:QuantityList> </gml:valueComponent> <gml:valueComponent> <gml:QuantityList uom="http://www.opengis.net/def/uom/OGC/1.0/metre">13.0 inapplicable 36.0 missing 12.0</gml:QuantityList> </gml:valueComponent> </gml:ValueArray> </egco:property> </egco:Record> </gmd:value> </gmd:DQ QuantitativeResult>

H.1.9 Example of Quantitative Result

H.1.9.1 Horizontal geometric accuracy

This quality report provides the absolute horizontal accuracy of the data. The DMF view of this result is as following:

Identifier	Value				
measureName	Horizontal accuracy				
measureDescription	This measure provides the absolut	te horizontal accuracy of the data.			
method	The method used is described in STANAG 2215.				
qtyResult	unit	meter			
	result	12.0			

And encoded in XML as a float result:

```
<?xml version="1.0" encoding="UTF-8"?>
<gmd:DQ_AbsoluteExternalPositionalAccuracy>
<gmd:nameOfMeasure>
</gmd:nameOfMeasure>
</gmd:measureDescription>
<gco:CharacterString> This measure provides the absolute horizontal accuracy of the
data.</gco:CharacterString>
</gmd:measureDescription>
<gmd:measureDescription>
<gmd:evaluationMethodDescription>
<gco:CharacterString> The method used is described in STANAG
2215.</gco:CharacterString>
```

</gmd:evaluationMethodDescription> </gmd:result> <gmd:DQ QuantitativeResult xmlns:gmd="http://www.isotc211.org/2005/gmd"</pre> xmlns:gco="http://www.isotc211.org/2005/gco" xmlns:xlink="http://www.w3.org/1999/xlink" xmlns:xs="http://www.w3.org/2001/XMLSchema" xmlns:xsi="http://www.w3.org/2001/XMLSchemainstance" xsi:schemaLocation="http://www.isotc211.org/2005/gmd http://standards.iso.org/itff/PubliclyAvailableStandards/ISO 19139 Schemas/gmd/gmd.xsd"> <!-- ISO 19103 real is implemented in XML as xs:double. --> <gmd:valueType> <gco:RecordType xlink:href=" http://www.w3.org/2001/XMLSchema.xsd#double">Real</gco:RecordType> </gmd:valueTvpe> <!-- Many different units of measure may be applicable (see http://www.opengis.net/def/uom/OGC/1.0 for common units) NOTE: The xlink:href attribute for the unit of measure is nowadays pointing on the OGC register. It will point on the DGIWG register when this one will be operational.--> <gmd:valueUnit xlink:href="http://www.opengis.net/def/uom/OGC/1.0/metre"/> <!-- Encoding of a record containing a Real value. Floating and Decimal representations are allowed -->

<gred:value> <gco:Record xsi:type="xs:double">12.0</gco:Record> </gred:value> </gred:DQ_QuantitativeResult>

</gmd:result>

</gmd:DQ_AbsoluteExternalPositionalAccuracy>

H.2 **Descriptive result**

Descriptive results can be expressed through different ways: String, FreeText or Anchor. The expression through Anchor requires a conformance to the DMF/Data+ metadata class.

H.2.1 Anchor result

This type of result requires a conformance to the DMF/Data+ conformance class.

<?xml version="1.0" encoding="UTF-8"?>

<gmd:DQ_QuantitativeResult xmlns:gmd="http://www.isotc211.org/2005/gmd" xmlns:gmx="http://www.isotc211.org/2005/gmx" xmlns:gco="http://www.isotc211.org/2005/gco" xmlns:xlink="http://www.w3.org/1999/xlink" xmlns:xs="http://www.w3.org/2001/XMLSchema" xmlns:xsi="http://www.w3.org/2001/XMLSchema-instance" xsi:schemaLocation="http://www.isotc211.org/2005/gmx

http://standards.iso.org/itff/PubliclyAvailableStandards/ISO_19139_Schemas/gmx/gmx.xsd">

<!-- ISO/TS 19139 defines the Anchor types for hyperlink strings. -->

<gmd:valueType>

<!-- NOTE: The effective location of the XML Schema is not very stable. A URN is used instead of a URL to prevent any change.

E.g. urn:dgiwg:metadata:dmf:1.0:xmlns:isotc211:gmx:1.0:Anchor_Type currently corresponds to http://standards.iso.org/ittf/PubliclyAvailableStandards/ISO_19139_Schemas/gmx/extendedType s.xsd -->

<gco:RecordType</pre>

xlink:href="urn:dgiwg:metadata:dmf:1.0:xmlns:isotc211:gmx:1.0:Anchor_Type">Anchor</gco:RecordT ype>

</gmd:valueType>

<!-- Unit can be defaulted to unity for multilingual anchors -->

<gmd:valueUnit xlink:href="http://www.opengis.net/def/uom/OGC/1.0/unity"/>

<!-- Encoding of a record containing a Real value. Floating and Decimal representations are allowed

NOTE: The xlink:href attribute for the unit of measure is nowadays pointing on the OGC register. It will point on the DGIWG register when this one will be operational.-->

<gmd:value> <gco:Record xsi:type="gmx:Anchor Type"</pre> xlink:href="urn:dgiwg:metadata:dmf:1.0:xmlns:isotc211:gmx:1.0:Anchor Type"> Anchor XML Type</aco:Record> </amd:value> </gmd:DQ_QuantitativeResult>

H.2.2 FreeText result

<?xml version="1.0" encoding="UTF-8"?>

<gmd:DQ_QuantitativeResult xmlns:gmd="http://www.isotc211.org/2005/gmd"</pre> xmlns:gco="http://www.isotc211.org/2005/gco" xmlns:xlink="http://www.w3.org/1999/xlink" xmlns:xs="http://www.w3.org/2001/XMLSchema" xmlns:xsi="http://www.w3.org/2001/XMLSchemainstance" xsi:schemaLocation="http://www.isotc211.org/2005/gmd http://standards.iso.org/itff/PubliclvAvailableStandards/ISO 19139 Schemas/amd/amd.xsd"> <!-- ISO/TC 211 supports the XML encoding of multilingual text using PT FreeText Type, implemented as gmd:PT FreeText Type. --> <gmd:valueTvpe> <!-- NOTE: The effective location of the XML Schema is not very stable. A URN is used instead of a URL to prevent any change. E.g. urn:dgiwg:metadata:dmf:1.0:xmlns:isotc211:gmd:1.0:PT FreeText Type currently corresponds to http://standards.iso.org/ittf/PubliclyAvailableStandards/ISO_19139_Schemas/gmd/freeText.xsd#PT_F reeText Type --> <gco:RecordType xlink:href="urn:dgiwg:metadata:dmf:1.0:xmlns:isotc211:gmd:1.0:PT_FreeText_Type">PT_FreeText</ gco:RecordType> </gmd:valueType> <!-- Unit can be defaulted to unity for multilingual strings NOTE: The xlink:href attribute for the unit of measure is nowadays pointing on the OGC register. It will point on the DGIWG register when this one will be operational. --> <gmd:valueUnit xlink:href="http://www.opengis.net/def/uom/OGC/1.0/unity"/> <!-- Encoding of a record containing a free text value. --> <gmd:value> <gco:Record xsi:type="gmd:PT FreeText Type"> <amd:textGroup> <gmd:LocalisedCharacterString locale="urn:dgiwg:metadata:dmf:1.0:locale:eng:uk:utf8">Any localised character string</gmd:LocalisedCharacterString> </amd:textGroup> <gmd:textGroup> <gmd:LocalisedCharacterString locale="urn:dgiwg:metadata:dmf:1.0:locale:fra:fra:utf8">N'importe quelle chaîne de caractères</gmd:LocalisedCharacterString> </gmd:textGroup> </gco:Record> </gmd:value> </gmd:DQ_QuantitativeResult>

H.2.3 String result

<?xml version="1.0" encoding="UTF-8"?>

<gmd:DQ_QuantitativeResult xmlns:gmd="http://www.isotc211.org/2005/gmd"</pre> xmlns:gco="http://www.isotc211.org/2005/gco" xmlns:xlink="http://www.w3.org/1999/xlink" xmlns;xs="http://www.w3.org/2001/XMLSchema" xmlns;xsi="http://www.w3.org/2001/XMLSchemainstance" xsi:schemaLocation="http://www.isotc211.org/2005/gmd http://standards.iso.org/itff/PubliclyAvailableStandards/ISO_19139_Schemas/gmd/gmd.xsd"> <!-- ISO 19103 CharacterString is implemented in XML as xs:string. -->

```
<gmd:valueType>
```

<!-- NOTE: The current location of the XML Schema implementation of the xs namespace is http://www.w3.org/2001/XMLSchema.xsd.

But, its location is subject to change. A URN is used instead of a URL to prevent any change. urn:dgiwg:metadata:dmf:1.0:xmlns:w3:XMLSchema:2001:string currently corresponds to http://www.w3.org/2001/XMLSchema.xsd#string -->

<qco:RecordType</pre>

xlink:href="urn:dgiwg:metadata:dmf:1.0:xmlns:w3:XMLSchema:2001:string">CharacterString</gco:Re cordType>

</gmd:valueType>

<!-- Unit can be defaulted to unity for strings

NOTE: The xlink:href attribute for the unit of measure is nowadays pointing on the OGC register. It will point on the DGIWG register when this one will be operational. -->

<gmd:valueUnit xlink:href="http://www.opengis.net/def/uom/OGC/1.0/unity"/>

-> Encoding of a record containing a Real value. Floating and Decimal representations are allowed -->

<gmd:value>

<gco:Record xsi:type="xs:string">Any character string</gco:Record>
</gmd:value>
</gmd:DQ QuantitativeResult>

H.3 Coverage result

H.3.1 Example of vector quality coverage result

H.3.1.1 Cartography of homogeneous quality zones

This mask provides qualitative information about the quality of the product.

Format: GML

Type of geometry: surface

Content:Contains homogeneous quality areas.

To each area are associated the four following information:

- HQUAL (String) A mark on the planimetric geometric precision from A to E.
- VQUAL (String) A mark on the altimetric geometric precision from 0 to 4.
- FIDEL (String) An indication on the fidelity towards the specification: M, R or X
- VALDAT (String) The year in which the information is considered as valid.

The information is represented this way in DMF:

Table 3 – Vector coverage result example

Unregulated quality element:		
DQ_AbsoluteExternalPositionalAccuracy		
	measureName	Planimetric quality cartography
	measureDescription	This layer contains the planimetric evaluated quality
	method	Automatic derivation
	coverage Result	See next table

coverageResult			
	format		

		ition	Name		GML 3.2.1
			Version		3.2.1
	geometry				surface
	file		name		./QUALITY/ <filename>.gml</filename>
			description		File containing the quality coverage
	content				
			contentType		thematicClassification
			Range		
				identifier	HQUAL
				type	string
				descriptor	Horizontal quality
			Range		
				identifier	VQUAL
	1			type	string
				descriptor	Vertical quality
	1 V 2		Range		
				identifier	FIDEL
				type	string
		1		descriptor	Compliance
$1 \cap 1$			Range	X	2 1 2
		_		identifier	VALDAT
		_		type	string
		-	515	descriptor	Date of validity
			SpecialCell		
				name	HQUAL#A
		U		definition	Horizontal quality better than 6m
				cellvalue	A
			SpecialCell		
1.1.1				name	HQUAL#B
			Z	definition	Horizontal quality better than 12,5m
				cellvalue	В
\sim			SpecialCell	- /2	CARUM / 6
				name	HQUAL#C
	\sim			definition	Horizontal quality better than 25m
	\sim			cellvalue	C
			SpecialCell		
				name	HQUAL#D
				definition	Horizontal quality worse than 25m
				cellvalue	D
			SpecialCell		
				name	HQUAL#E
				definition	Unevaluated or unknown horizontal quality
				cellvalue	E
			SpecialCell		
				name	VQUAL#4
				definition	Unevaluated or unknown vertical quality
				cellvalue	4
			SpecialCell		

			name	FIDEL#M
			definition	Compliant to product requirements
			cellvalue	Μ
		SpecialCell		
			name	FIDEL#R
			definition	Revision / update required
			cellvalue	R
		SpecialCell		
			name	FIDEL#X
			definition	Unevaluated or unknown compliance
			cellvalue	X
	ŝ,	SpecialCell	$V \cap N$	
			name	VALDAT#YYYY
			definition	Unknown date of validity
1. 200		2	cellvalue	YYYY

This would lead to the following gml file:

```
<?xml version="1.0" encoding="UTF-8"?>
<gml:MultiSurfaceCoverage xmlns:gml="http://www.opengis.net/gml/3.2"
xmlns:xsi="http://www.w3.org/2001/XMLSchema-instance"
xsi:schemaLocation="http://www.opengis.net/gml/3.2 http://schemas.opengis.net/gml/3.2.1/gml.xsd"
gml:id="coverage">
<gml:multiSurfaceDomain>
 <gml:MultiSurface gml:id="geometry" srsName="urn:x-ogc:def:crs:EPSG::4326">
 <gml:surfaceMember>
  <gml:Surface gml:id="surface1">
  <gml:patches>
   <gml:PolygonPatch>
    <aml:exterior>
    <gml:Ring>
     <gml:curveMember>
     <gml:Curve gml:id="curve1">
      <gml:segments>
      <gml:LineStringSegment>
       <gml:pos>21 20</gml:pos>
       <gml:pos>20 20</gml:pos>
      </gml:LineStringSegment>
      <gml:LineStringSegment>
       <gml:pos>20 20</gml:pos>
       <gml:pos>20 21</gml:pos>
      </gml:LineStringSegment>
      <gml:LineStringSegment>
       <gml:pos>20 21</gml:pos>
       <gml:pos>20 22</gml:pos>
      </gml:LineStringSegment>
       <gml:LineStringSegment>
       <gml:pos>20 22</gml:pos>
       <gml:pos>21 22</gml:pos>
      </gml:LineStringSegment>
      <gml:LineStringSegment>
       <gml:pos>21 22</gml:pos>
       <gml:pos>21 21</gml:pos>
      </gml:LineStringSegment>
      <gml:LineStringSegment>
       <gml:pos>21 21</gml:pos>
```

<gml:pos>21 20</gml:pos> </gml:LineStringSegment> </gml:segments> </aml:Curve> </gml:curveMember> </gml:Ring> </gml:exterior> </gml:PolygonPatch> </gml:patches> </gml:Surface> </gml:surfaceMember> </gml:MultiSurface> </gml:multiSurfaceDomain> <gml:rangeSet> <gml:ValueArray gml:id="HQUAL"> <qml:valueComponents> <gml:Category>A</gml:Category> </gml:valueComponents> </gml:ValueArray> <gml:ValueArray gml:id="VQUAL"> <gml:valueComponents> <gml:Category>4</gml:Category> </gml:valueComponents> </gml:ValueArray> <gml:ValueArray gml:id="FIDEL"> <gml:valueComponents> <gml:Category>M</gml:Category> </gml:valueComponents> </gml:ValueArray> <gml:ValueArray gml:id="VALDAT"> <gml:valueComponents> <gml:Category>2007</gml:Category> </gml:valueComponents> </gml:ValueArray> </gml:rangeSet> </gml:MultiSurfaceCoverage>

H.3.1.2 Data gaps mask

This mask provides information about the inclusion of gaps (no data) into the dataset.

Format: GML

Type of geometry: surface

Content: gaps.

To each area are associated the following information:

• Gaps reason (String): An indication of the reason why there is no data on the area (sea, cloud, etc.).

The information is represented this way in DMF:

Table 4 – Data gaps example

Unregulated quality	

element:		
DQ_CompletenessOmission		
	measureName	Data gaps mask
	measureDescription	Detection of "no data" area
	method	Automatic derivation
	coverage Result	See next table

coverageResult					
	format				
		citation	Name		GML 3.2.1
			Version		3.2.1
	geometry				surface
	file		name	11/1 2	./QUALITY/ <filename>.gml</filename>
			description		File containing the quality coverage
	content	1			
	N 8 /	///	contentType	\leq	thematicClassification
1 6			Range		
				identifier	GAP
				type	string
				descriptor	Reason of the gap
			SpecialCell		
				name	GAP#UNKNOWN
				definition	Unknown reason for the gap
\odot				cellvalue	UNKNOWN

This would lead to the following gml file:

<?xml version="1.0" encoding="UTF-8"?> <gml:MultiSurfaceCoverage xmlns:gml="http://www.opengis.net/gml/3.2"</pre> xmlns:xsi="http://www.w3.org/2001/XMLSchema-instance" xsi:schemaLocation="http://www.opengis.net/gml/3.2 http://schemas.opengis.net/gml/3.2.1/gml.xsd" gml:id="coverage"> <gml:multiSurfaceDomain> <gml:MultiSurface gml:id="geometry" srsName="urn:x-ogc:def:crs:EPSG::4326"> <gml:surfaceMember> <gml:Surface gml:id="surface1"> <gml:patches> <gml:PolygonPatch> <gml:exterior> <gml:Ring> <gml:curveMember> <gml:Curve gml:id="curve1"> <gml:segments> <gml:LineStringSegment> <gml:pos>21 20</gml:pos> <gml:pos>20 20</gml:pos> </gml:LineStringSegment> <gml:LineStringSegment> <gml:pos>20 20</gml:pos> <gml:pos>20 21</gml:pos> </gml:LineStringSegment> <gml:LineStringSegment> <gml:pos>20 21</gml:pos> <gml:pos>20 22</gml:pos> </gml:LineStringSegment>

<gml:LineStringSegment> <gml:pos>20 22</gml:pos> <gml:pos>21 22</gml:pos> </gml:LineStringSegment> <gml:LineStringSegment> <gml:pos>21 22</gml:pos> <gml:pos>21 21</gml:pos> </gml:LineStringSegment> <gml:LineStringSegment> <gml:pos>21 21</gml:pos> <gml:pos>21 20</gml:pos> </gml:LineStringSegment> </aml:seaments> </gml:Curve> </gml:curveMember> </gml:Ring> </gml:exterior> </gml:PolygonPatch> </gml:patches> </gml:Surface> </gml:surfaceMember> </gml:MultiSurface> </gml:multiSurfaceDomain> <gml:rangeSet> <gml:ValueArray gml:id="GAP"> <gml:valueComponents> <gml:Category>cloud</gml:Category> </gml:valueComponents> </gml:ValueArray> </gml:rangeSet> </gml:MultiSurfaceCoverage>

H.3.2 Example of raster quality coverage result

H.3.2.1 Water mask

It contains water surfaces larger than 3km2 for which the DEM must be set to a constant altitude. It is produced by manual selection on an orthoimage, or automatic image-cutting process.

Format: Geotiff

Content:

0: water or sea

1: no water

Unregulated quality Element:		
DQ_QuantitativeAttributeAccuracy		
	measureName	Water mask
	measureDescription	This layer contains water areas
	method	automatic derivation
	coverageResult	See next table
	Г	
coverageResult		

Table 5 – Raster coverage result example

format			
	citation	Name	GEOTIFF
		Version	1.0
gridRep	axisDimensionsProperties	dimensionName	row
		dimensionSize	1024
	axisDimensionsProperties	dimensionName	column
		dimensionSize	1024
	cellGeom		area
file	name		./QUALITY/ <file name="">.tif</file>
	description		Image of the quality result.
content	contentType		image
	range	identifier	1
		type	integer
		description	grayscale
		bitsPerValue	8
	specialCell	name	Water
		definition	Water area or sea presence
		cellValue	0
	specialCell	name	No Water
		definition	Absence of water
		cellValue	

